

### COMMUNITY DEVELOPMENT

333 Broadalbin Street SW, PO Box 490, Albany, Oregon 97321-0144 | Building & Planning 541-917-7550

# Notice of Public Hearing

Annexation with Concurrent Zoning Map Amendment

AN-03-23 and ZC-06-23 November 13, 2023

## HEARING INFORMATION

Review Body: Planning Commission

Hearing Date and Time: Monday, December 4, 2023, at 5:15 p.m.

Hearing Location: Council Chambers, Albany City Hall, 333 Broadalbin Street SW

<u>Virtual Option</u>: At 5:15 p.m., join the meeting using the link below:

https://council.cityofalbany.net/groups/plc/zoom

Phone: 1-253-215-8782; meeting Id: 837-8633-4863; passcode: 464432

Review Body: City Council

Hearing Date and Time: Wednesday, January 10, 2024, at 6:00 p.m.

Hearing Location: Council Chambers, Albany City Hall, 333 Broadalbin Street SW

Virtual Option: To comment/testify, see instructions on next page.

Watch Livestream at 6:00 p.m.: http://www.cityofalbany.net/livestream

### APPLICATION INFORMATION

Proposal: The Albany Planning Commission and City Council will hold public hearings

to consider: 1) annexation of 12 separate parcels of land that are outside the City limits and subject to Irrevocable Requests to Annex; 2) application of City zoning designation(s) to said parcels; and 2) annex four areas of right-of-way that were not annexed when the adjacent properties were annexed.

Review Body: Planning Commission and City Council

Applicant: City of Albany, Community Development Department,

333 Broadalbin Street SW, Albany, OR 97321

### The properties proposed for annexation are as follows:

| No. | Property Owner                   | Street Address       | Linn County Tax<br>Assessor's Map/Tax<br>Lot | County Zone<br>Designation | Proposed Zone<br>Designation |
|-----|----------------------------------|----------------------|--|----------------------------|------------------------------|
| 1   | City of Albany                   | Unassigned           | 11S03W09D 03200                              | UGA-RR-1                   | RM                           |
| 2   | City of Albany                   | Unassigned           | 11S03W04DD01300                              | UGA-RR-1                   | RS-6.5                       |
| 3   | Linn Benton Community<br>College | 2958 53rd Avenue SE  | 11S04W24 00625                               | UGA-UGM-20                 | RS-6.5 / Open<br>Space       |
| 4   | Jennifer Neskahi                 | 3525 Circle Drive SE | 11S03W09AC01000                              | UGA-RR-1                   | RM                           |

| 5  | Lucas Teeter                    | 3605 Circle Drive SE         | 11S03W09AC00600 | UGA-RR-1   | RM     |
|----|---------------------------------|------------------------------|-----------------|------------|--------|
| 6  | Alexandra & Matthew<br>Golsan   | 3545 Spicer Road SE          | 11S03W09AC02700 | UGA-RR-1   | RM     |
| 7  | Valley Homes 2022, LLC          | 3815 Spicer Drive SE         | 11S03W09D 02300 | UGA-RR-1   | RM     |
| 8  | City of Albany                  | 3907 Spicer Drive SE         | 11S03W09D 02600 | UGA-UGM-5  | RM     |
| 9  | Raymond Johnston                | 4580 Knox Butte Road E       | 11S03W03A 07700 | UGA-UGM-20 | RS-6.5 |
| 10 | Wesley & Lila Lokey             | 4610 Knox Butte Road E       | 11S03W03A 07800 | UGA-UGM-20 | RS-6.5 |
| 11 | Cheryn & Harold Lareau          | 488 Goldfish Farm Road<br>SE | 11S03W04DD01100 | UGA-UGM-5  | RS-6.5 |
| 12 | Everett & Shirley Ann<br>Wright | 937 Goldfish Farm Road<br>SE | 11S03W10 00401  | UGA-UGM-20 | RM     |

### The right-of-way areas are:

- 1. Interstate 5 (I-5)/Century Drive area north of Knox Butte Road; and
- 2. Sections of Goldfish Farm Road south of Knox Butte Road and north of Highway 20; and
- 3. I-5 south of Highway 20; and
- 4. An area of Highway 20 east of I-5.
- 5. 53rd Avenue west of Highway 99E

The Albany Planning Division has scheduled public hearings for the application referenced above before the Planning Commission and City Council. We are mailing notice of this public hearing to property owners within 300 feet of the subject sites. The applicant is the City of Albany.

A copy of the application, all documents, and evidence submitted by or on behalf of the applicant, and applicable criteria are available for inspection at the Albany Community Development Department, Planning Division. Copies can be provided by mail upon request at a reasonable cost or electronically at no charge. The staff report will be available by 5:00 p.m. on Monday, November 27, 2023, and on the City's web site at:

#### https://www.cityofalbany.net/cd/projectreview

Should wish discuss this case, please Gordon Steffensmeier you to contact at 541-917-7647, gordon.steffensmeier@cityofalbany.net, orDavid Martineau david.martineau@cityofalbany.net, 541-917-7555. Submit any written comments to the Planning Division; PO Box 490; Albany, OR 97321. Any person who submits written comments or testifies at a public hearing will receive a copy of the notice of decision.

# YOUR COMMENTS (HOW TO TESTIFY):

We invite your comments, either in writing prior to the day of the public hearing or at the hearing. Your comments will be considered when the Planning Commission and City Council make a decision on this application. All testimony and evidence must be directed toward the approval standards for this application listed in this notice. Failure to raise an issue by letter or in person before the close of the record or the final evidentiary hearing, or failure to provide statements or evidence with sufficient detail to allow the Planning Commission and City Council an adequate opportunity to respond to each issue raised, precludes an appeal based on that issue.

Persons wanting to provide testimony for either the Planning Commission or City Council public hearings may choose one of the following options:

1. Email written comments to david.martineau@cityofalbany.net before noon the day of the applicable meeting and include your name and subject of the public hearing, or mail comments to Albany Planning Division; PO Box 490, Albany, OR 97321; or

- 2. To testify virtually during the public hearing, register before noon on the day of the applicable meeting by emailing <a href="mailto:cdaa@cityofalbany.net">cdaa@cityofalbany.net</a>, with your name, address, phone number, and if you are speaking for, against, or neutral on the proposal. The chair/mayor will call upon those who registered.
- 3. Appear in person at the meeting and register to speak using the sign-up sheet.

Written comments will be included with respective meeting agenda packets if received by David Martineau at <a href="mailto:david.martineau@cityofalbany.net">david.martineau@cityofalbany.net</a> on or before the following dates:

- 1) November 20, 2023, for the December 4, 2023, Planning Commission meeting date, and
- 2) December 26, 2023, for the January 10, 2024, City Council meeting date.

Any person who submits written comments or testifies at a public hearing will receive a copy of the notice of decision.

This meeting is accessible to the public via video connection. The location for in-person attendance is accessible to people with disabilities. If you have a disability that requires accommodation, please notify City staff at least 48-hours in advance of the meeting at 541-917-7550, or email <a href="mailto:cdaa@cityofalbany.net">cdaa@cityofalbany.net</a>.

# PUBLIC HEARING PROCEDURE

The public hearings will occur on Monday, December 4, 2023, at 5:15 p.m., and Wednesday, January 10, 2024, at 6:00 p.m. The respective hearing body will open the public hearing. The public hearing will begin with a declaration of any *ex parte* contacts (contacts that occurred outside of the public hearing) or any conflict of interest by the decision-makers. This will be followed by the staff report from the planning staff. Then, the applicant will testify. Following this, written comments received from the public will then be entered into the record. This will be followed by calling upon those who registered to speak in support of the application. After those in favor of the application are finished, testimony from those who registered to speak in opposition will begin. This will be followed by testimony from people who neither favor nor oppose the application. Following this, a calling upon anyone else who wishes to testify either in support, in opposition, or neutral will be made. The applicant will then be able to respond to the public comments. The decision-makers are free to ask questions of any person who has testified, or of staff, at any point during the hearing. Once all comments are recorded as part of the meeting and the applicant responds, the hearing body will close the public hearing and deliberate on the application.

If additional documents or evidence are provided by any party, the City may allow a continuance, or leave the record open, to allow the parties a reasonable opportunity to respond. Any continuance or extension of the record requested by an applicant shall result in a corresponding extension of the 120-day time limitations of Oregon Revised Statute (ORS) 227.178.

If the hearing is continued or the record is left open, the chairperson will announce the date, time, and place for the resumption of the hearing and/or what limitations exist on further testimony or submittal of written materials. If the hearing and record are closed, the decision-makers will begin deliberations and/or will announce the time, date, and place when the decision will be made.

### **APPEALS**

Within five days of the City Council's final decision on this application, the Community Development Director will provide written Notice of Decision to the applicant and any other parties entitled to notice.

The City Council's decision may be appealed to the Oregon Land Use Board of Appeals (LUBA) if a person with standing files a Notice of Intent to Appeal not later than 21 days after the Notice of Decision is mailed [ADC 1.420(5)].

# APPROVAL STANDARDS FOR THIS APPLICATION

### Annexation (ADC 2.110)

The review body shall make a quasi-judicial land use decision as to whether the proposed annexation complies with all of the following criteria:

- (1) Eligibility Criteria. The City shall determine that property is eligible for annexation based on the following criteria:
  - (a) The property is contiguous to the existing city limits; and
  - (b) The property is located within the Albany Urban Growth Boundary as established by the Albany Comprehensive Plan.
- (2) Infrastructure Criteria. The City shall determine that it is timely to annex property based on the following criterion:
  - (a) An adequate level of urban services and infrastructure is available or will be made available in a timely manner.
  - (b) As used in this section:
    - i. "Adequate level" means conforms to adopted plans and ordinances.
    - ii."Urban services" means police, fire, and other City-provided services.
    - iii. "Infrastructure" means sanitary sewer, water, storm drainage, and streets.
    - iv. "Be made available in a timely manner" means that improvements needed for an adequate level of urban services and infrastructure will be provided at the time and place needed to serve the anticipated development. Improvements may be secured by a development agreement, annexation agreement, or other funding mechanism that will place the primary economic burden on the territory proposed for annexation and not on the City of Albany generally.
- (3) Planning Criteria. The City shall determine that adequate planning has occurred based on the following criterion: Sufficient planning and engineering data have been provided, and necessary studies and reviews have been completed such that there are no significant unresolved issues regarding appropriate Comprehensive Plan and implementing ordinances. Examples of needed studies may include public infrastructure plans, buildable lands inventories, area refinement plans, or any task in an approved work program for Periodic Review.
- (4) Reasonableness. The City Council shall determine that the proposed annexation is reasonable.

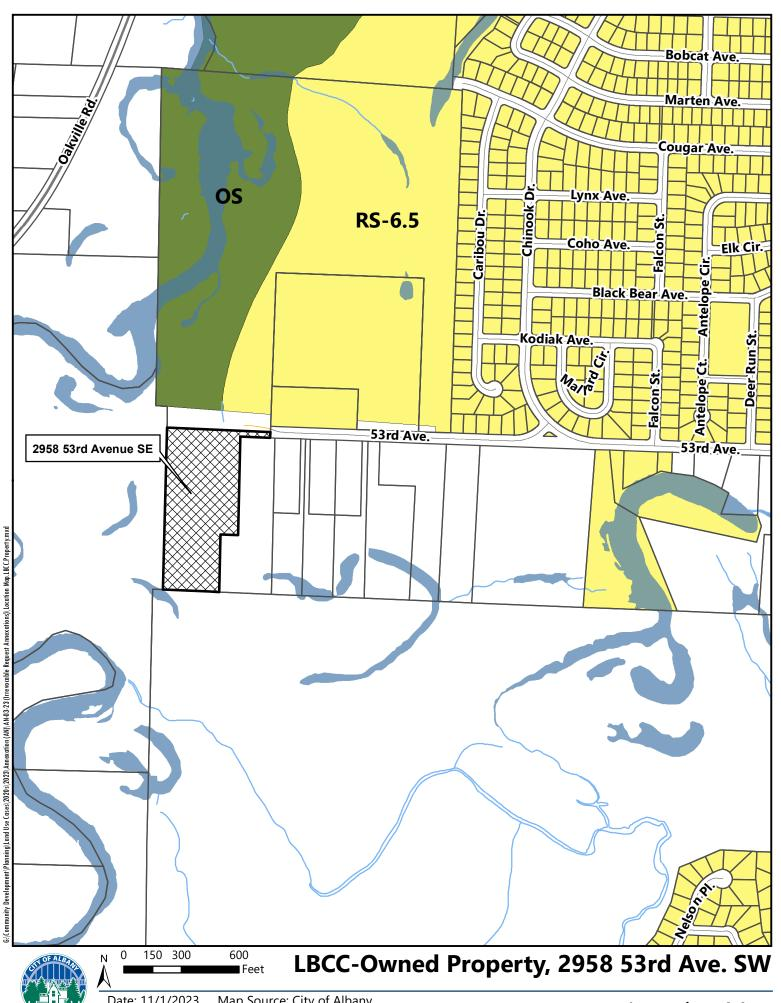
### Zone Map Amendments (ADC 2.740)

Zoning Map amendments will be approved if the Council finds that the applicant has shown that all of the following criteria are met:

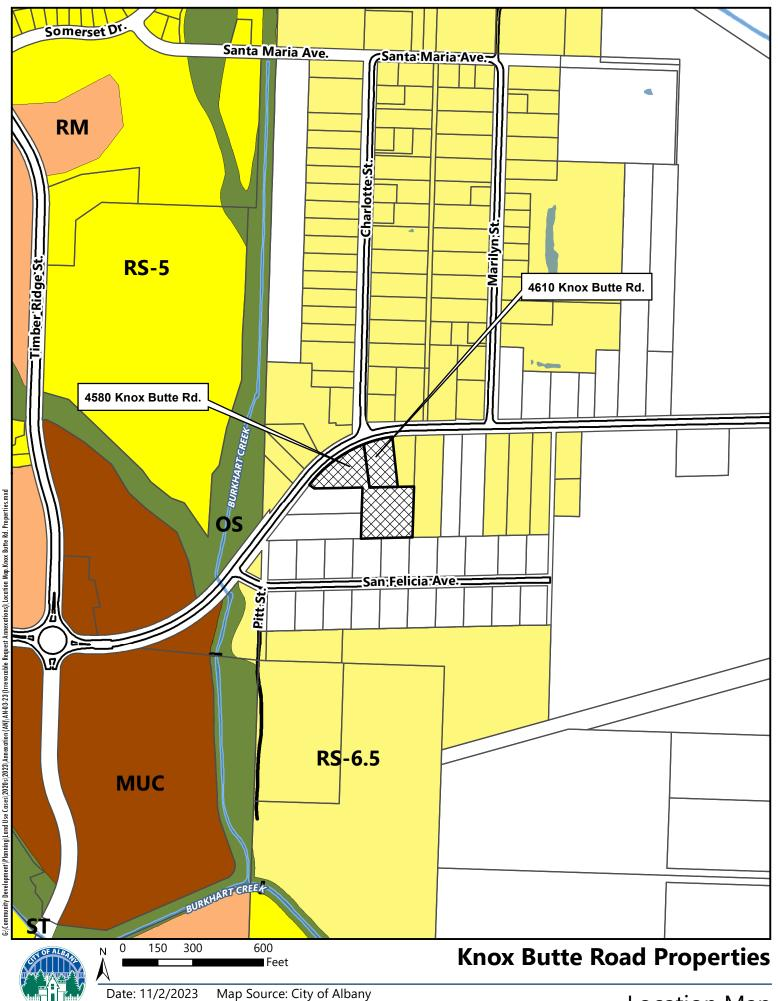
- (1) The proposed base zone is consistent with the Comprehensive Plan map designation for the entire subject area unless a Plan map amendment has also been applied for.
- (2) Existing or anticipated transportation facilities are adequate for uses permitted under the proposed zone designation.
- (3) Existing or anticipated services (water, sanitary sewers, storm sewers, schools, police, and fire protection) can accommodate potential development in the subject area without adverse impact on the affected service area.
- (4) The intent and purpose of the proposed zoning district best satisfies the goals and policies of the Comprehensive Plan.
- (5) The land use and transportation pattern recommended in any applicable City-contracted or funded land use or transportation plan, or study has been followed, unless the applicant demonstrates good cause for the departure from the plan or study.

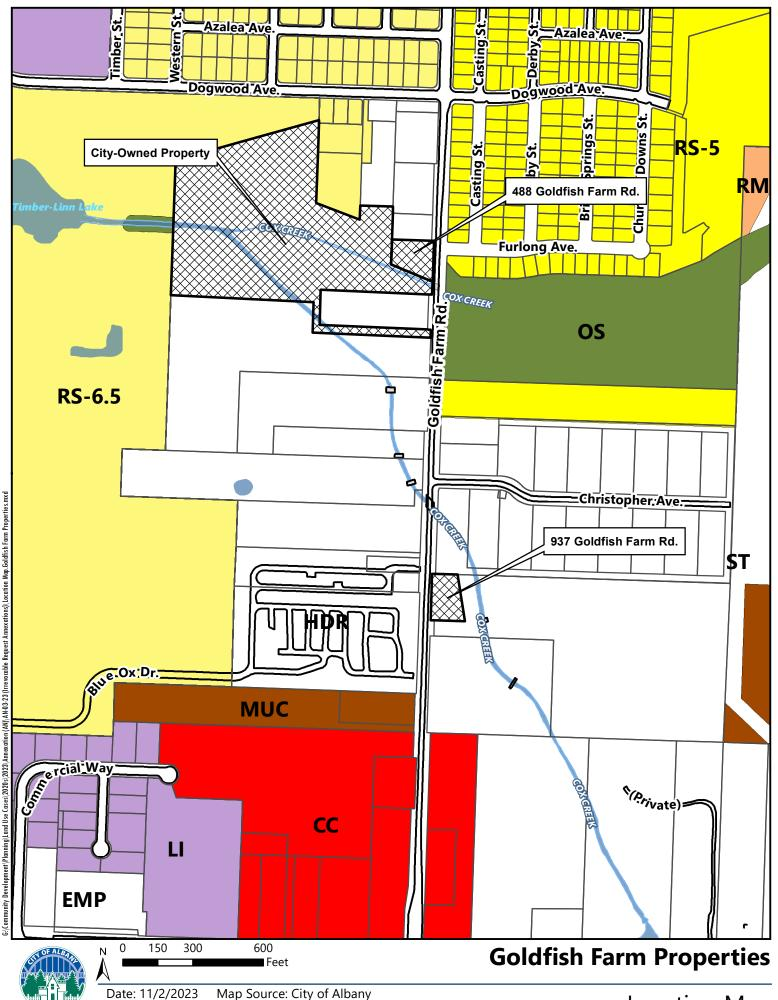
#### Attachment:

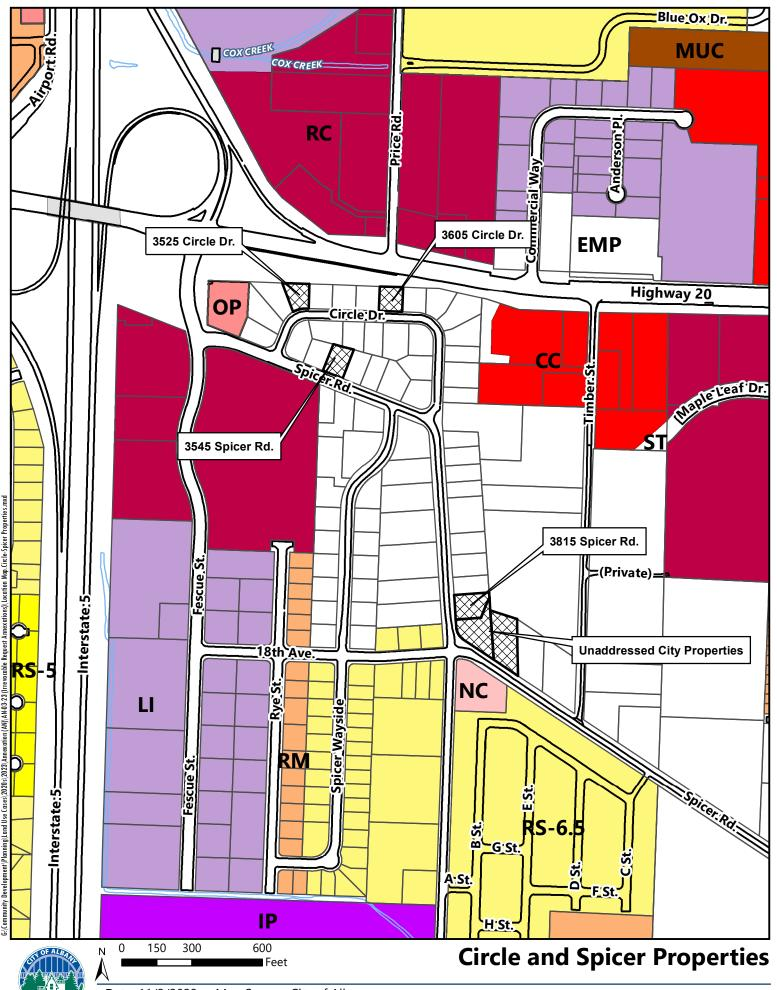
1. Location Map



Map Source: City of Albany Date: 11/1/2023







Date: 11/2/2023 Map Source: City of Albany