ORDINANCE NO. 4099

AN ORDINANCE ELECTING TO DISPENSE WITH AN ELECTION WITHIN THE CITY OF ALBANY, OREGON, UNDER THE PROVISIONS OF ORS SECTIONS 222.111, 222.120 AND 222.170, REGARDING THE ANNEXATION OF AREAS KNOWN AS ISLAND AREA A, ISLAND AREA B, ISLAND AREA C, ISLAND AREA D, ISLAND AREA E, ISLAND AREA F, ISLAND AREA G AND DECLARING AN EMERGENCY.

WHEREAS, 100 per cent of the owners of the property which is the subject matter of this annexation have petitioned and requested the City of Albany to annex the area hereinafter described to the City, and the same being contiguous and in all respects qualifying under present statutes for annexation, and

WHEREAS, it is in the best interest of the City of Albany that a public hearing be held at the earliest possible date to consider objections to the annexation of the property herein described.

THE PEOPLE OF THE CITY OF ALBANY DO ORDAIN AS FOLLOWS:

Section 1: DESCRIPTION OF PROPERTY

That an election within the City of Albany regarding the annexation of the following described property to-wit:

(see attached legal descriptions)

be dispensed with.

Section 2: HEARING

That there shall be a public hearing as to the advisability of annexing the property described in Section 1 to the City of Albany, on the 8thday of February , 1978, at 7:15 p.m. o'clock, and the City Recorder is hereby directed to give notice of said public hearing by publishing in a newspaper of general circulation, published in the said City once a week for two (2) successive and consecutive weeks and by posting in four (4) public places, a notice setting forth the time and place of said hearing and the description of the property to be considered for annexation and the purpose for which the hearing is held.

Section 3: EMERGENCY CLAUSE

WHEREAS, it is in the betterment of the public health, interest, safety and general welfare of the citizens of the City of Albany that this matter of annexation of the property described herein be disposed of at the earliest possible moment, and that the City facilities be made available to this property should annexation take place; therefore, an emergency is hereby declared to exist and this ordinance shall become immediately effective upon its passage by the Council and approval by the Mayor.

Passed by the Council: January 25, 1978
Approved by the Mayor: January 25, 1978
Effective Date: January 25, 1978

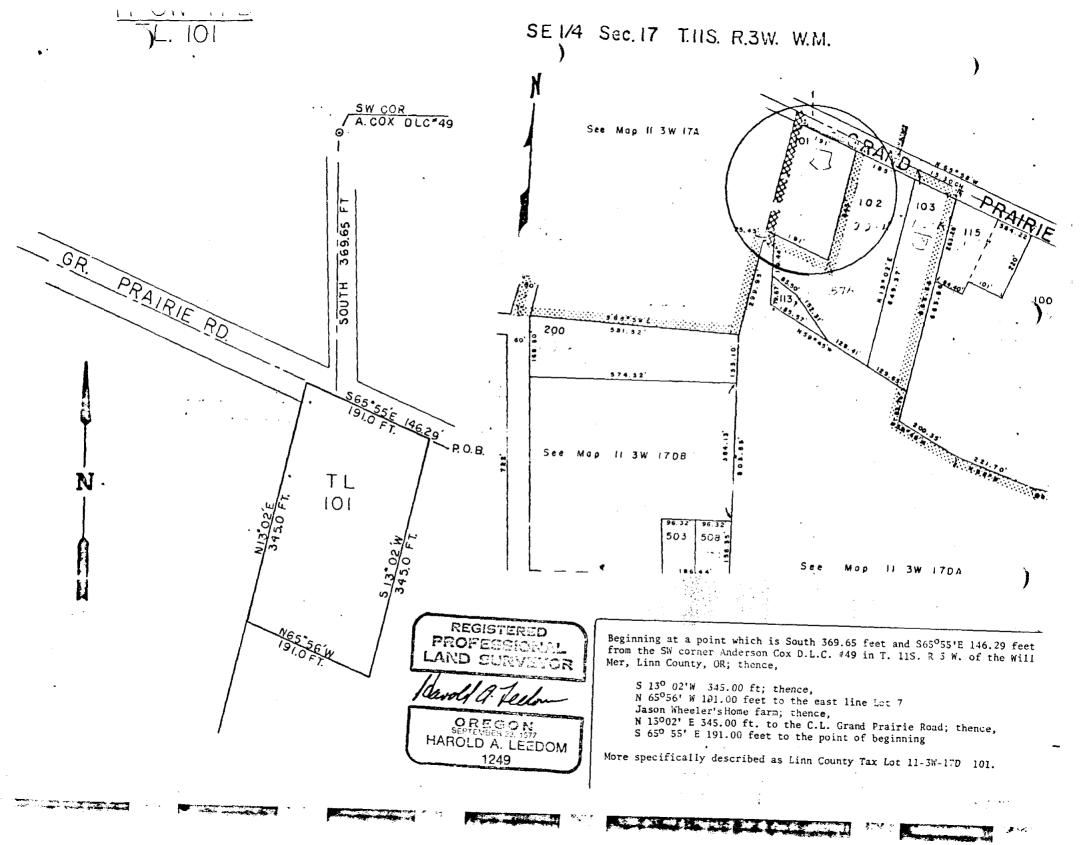
Maycr

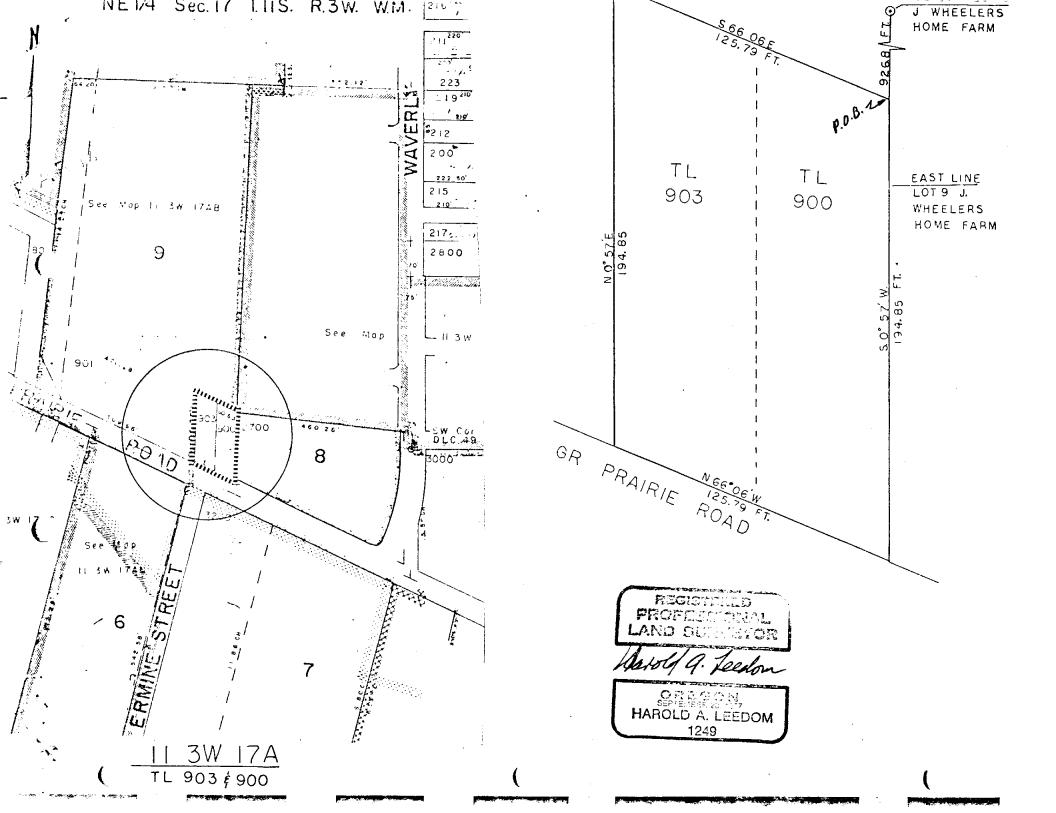
ATTEST:

 ϕ_{0,m_0}

City Recorder

72)



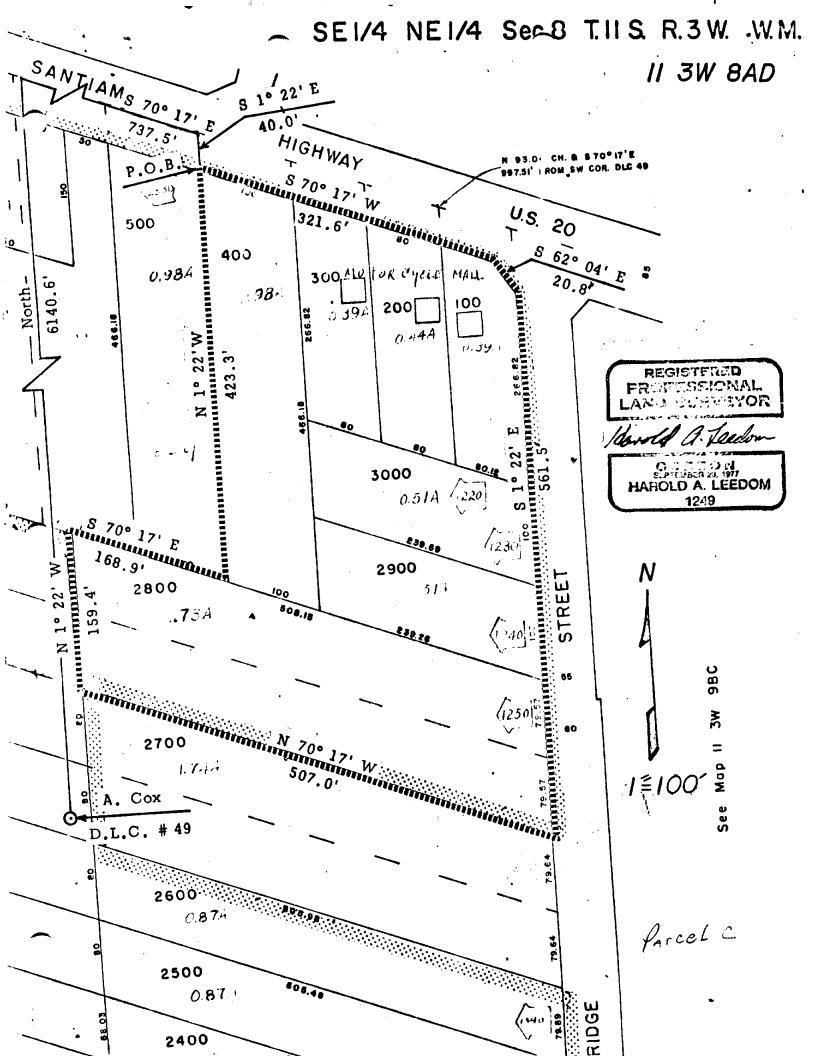


- - 17 17 11

Beginning at a point which is S 0° 57' W 926.80 feet from the northeast corner Lot 9 Jason Wheeler's home farm in T. 11 S. R 3 W. of the Will. Mer, Linn County, OR; thence,

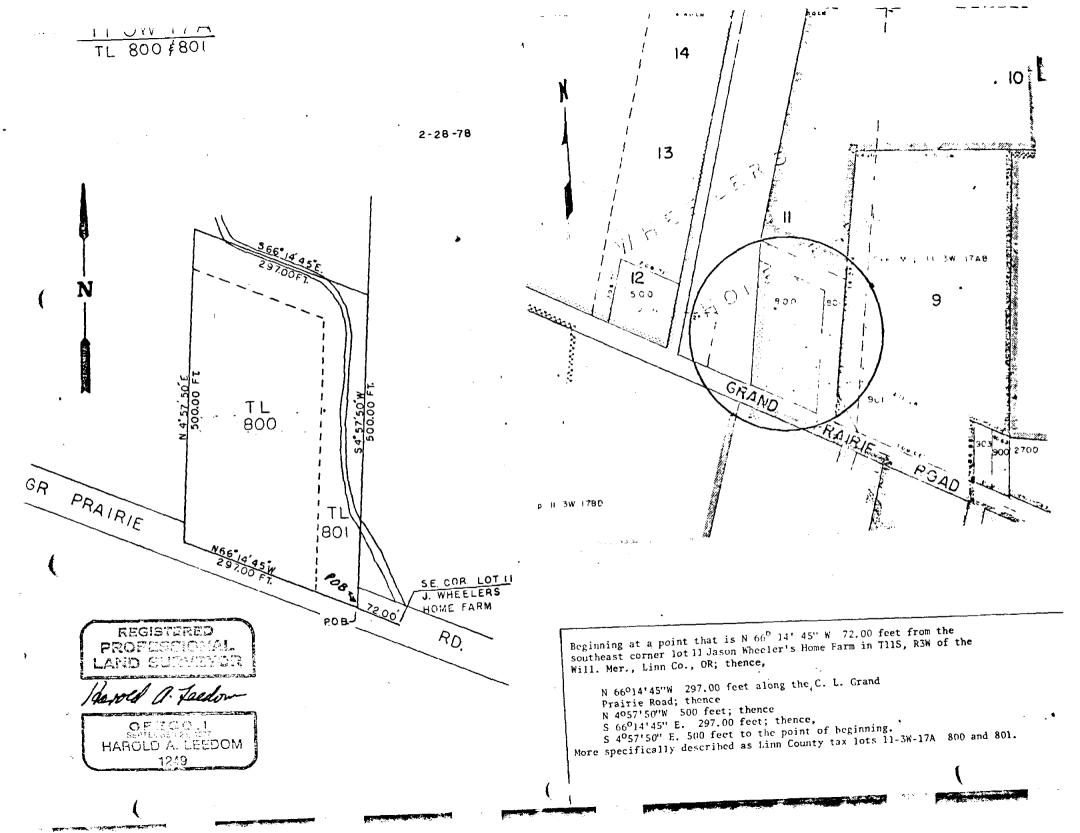
S 0°57' W. 194.85 feet along the east line of lot 9, Jason Wheeler's home farm to a point on the north property line Grand Prairie Road; thence, N 66° 06' W 125.79 feet along the North property line Grand Prairie Road; thence, N 0° 57' E 194.85 feet; thence, S 66° 06' E, 125.79 feet to the point of beginning.

More specifically described as Linn County Tax Lots 11-3W-17A 903 and 900.



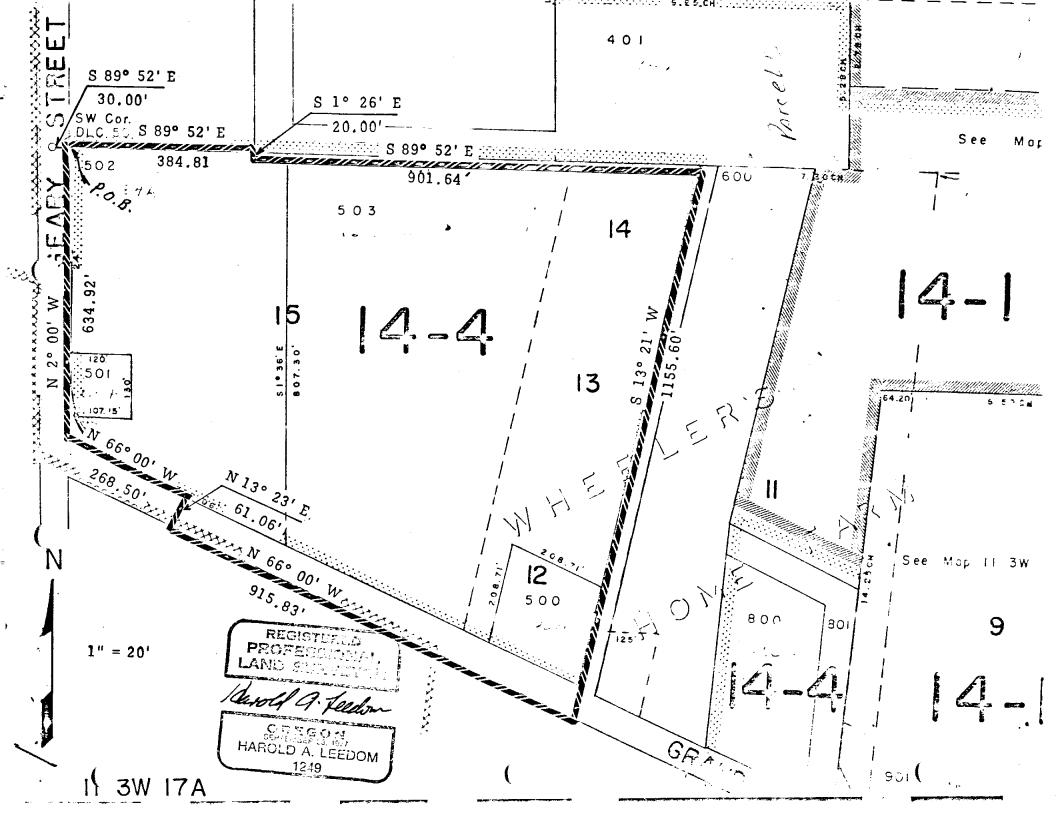
Beginning at a point which is North 6140.6'; S 70° 17' E, 737.5' and S1°22' E, 40' from the southwest corner of A. Cox D.L.C. #49, in T. 11S., R. 3W. of the Willamette Meridian, Linn Co., Oregon: thence.

S 70° 17' W, 321.6'; thence S 62° 04' E, 20.8'; thence S1° 22'E, 561.5'; thence N 70° 17' W, 507.0'; thence N 1° 22' W, 159.4'; thence S 70° 17' E, 168.9'; thence N 1° 22' W, 423.3' to the point of beginning.



Beginning at a point which is North 5515.1', and S 70° 17' E, 30' from the southwest corner of A. Cox D.L.C. #49' thence

S 70° 17' E, 538,75'; thence S 1° 22' E, 160.00'; thence S70° 17' E, 505.98'; thence S 1° 22' E, 464.36' along the west right-of-way line of Shortridge Street; thence S 70° 17' E, 58.76'; thence S 1° 22' E, 247.20'; thence N 70° 17' W, 376.51'; thence N 1° 22' W, 247.20'; thence N 70° 25' W, 723,94'; thence N 1° 22' W, 630.00' along the east right-of-way line of Waverly Dr. to the point of beginning.



Parcel SU'

Beginning at a point which is S 89° 52' E, 30.00' from the southwest corner of L.C. Burkhart D.L.C. # 50; thence

S 89° 52' E, 384.81'; thence

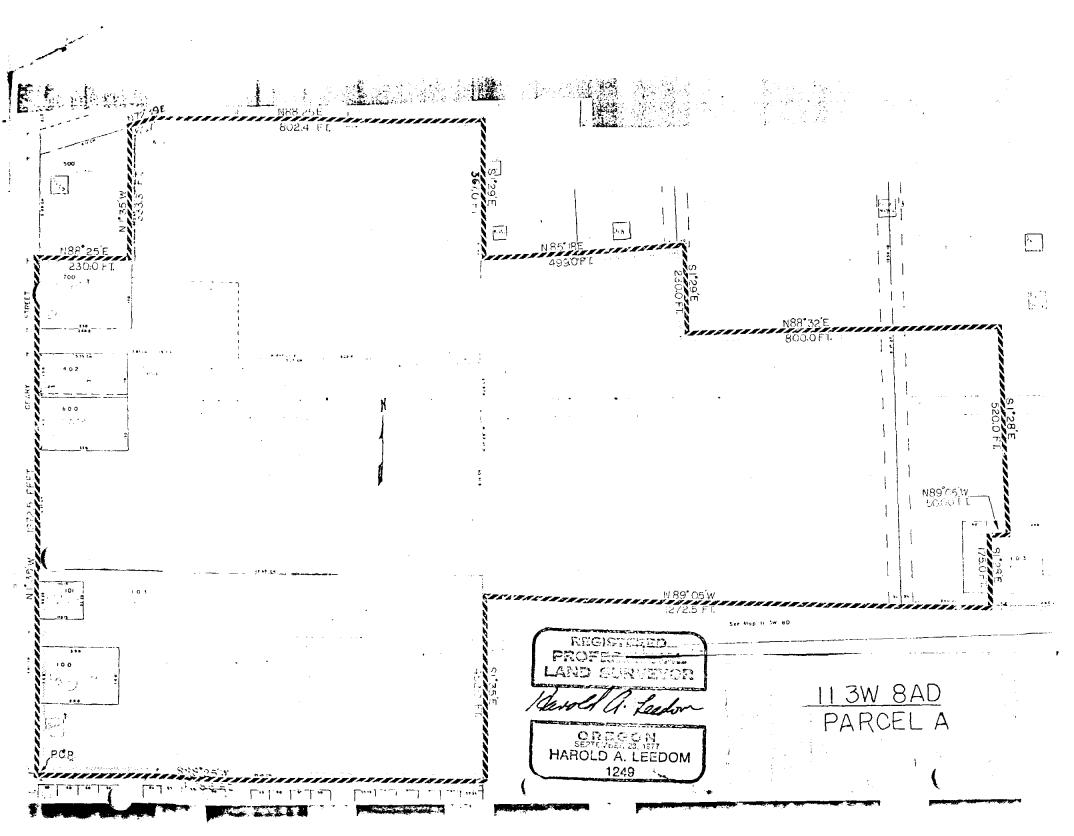
S 1° 26' E, 20.00'; thence

S 89° 52' E, 901.64'; thence

S 13° 21' W, 1155.60'; thence

N $66^{\circ}00'$ W, 915.83' along the south right-of-way line of Grand Prairie Road; thence

N 13°23' E, 61.06' to the north right-of-way line of Grand Prairie Road; thence N 66° 00' W, 268.50' along the north right-of-way line of Geary Street; thence N 2° 00' W, 634.92' to the point of beginning.



Beginning at a point which is N 1°35'W 780.12' and N88° 25'E 30' from the southeast her of A. Hackleman D.L.C. # 62, in T.11S., R. 3W of the Willamette Meridian, Linn Co., Oregon thence.

N1° 35'W, 1272. 5'along the east right-of-way line of Geary St.; thence N 88° 25' E,230.0'; thence N 1° 35' W, 333.3' thence N 72° 39' E, 60.7'; thence N 88° 25' E, 802.4'; thence S 1° 29' E, 367.0'; thence N 85° 18' E, 499.0', thence S 1° 29' E 230.0" thence N 88° 32' E, 800.0'; thence S 1° 28' E, 520.0', thence N 89° 05' W, 50.0'; thence S 1° 28' E, 175.0'; thence N 89° 05' W, 1272.5'; thence S 1° 35' E, 452.0', thence S 88° 25' W, 1128.6' along the north right-of-way line of 15th Ave. to the point of beginning.