VOL 290 PAGE 222

ORDINANCE NO. 4414

TITLE: AN ORDINANCE PROVIDING FOR THE ANNEXATION TO THE CITY OF ALBANY OF TERRITORY SURROUNDED BY ITS CORPORATE LIMITS AND WITHDRAWING SAID TERRITORY FROM THE ALBANY RURAL FIRE PROTECTION DISTRICT.

Whereas, the territory described in Section 1 below is surrounded by the corporate limits or boundaries of the City of Albany and is not an incorporated city; and

Whereas, it is in the best interest of the City and the territory described in Section 1 below that said territory be annexed to the City without an election in the city.

NOW, THEREFORE, THE PEOPLE OF THE CITY OF ALBANY DO ORDAIN AS FOLLOWS:

Section 1: ANNEXED TERRITORY

The territory described in Exhibit A, attached hereto, and by this reference incorporated herein, which is surrounded by the city boundaries, is hereby annexed to the City of Albany, Oregon.

Section 2: WITHDRAWAL

The City Council of the City of Albany hereby determines that the territory described in Section 1 above shall be withdrawn from the * Rural Fire Protection District upon the effective date of this ordinance.

Section 3: RECORD

The City Recorder shall submit a transcript of the annexation proceedings and a copy of this ordinance to the Oregon Secretary of State, the State Department of Revenue, the Linn County Assessor, and the Linn County Clerk.

Section 4: EFFECTIVE DATE

The property described in Section 1 hereof shall be effectively annexed to the City of Albany on the date that the complete abstract of the annexation proceedings as specified in Section 3 of this ordinance is filed with the Secretary of State of the State of Oregon.

Passed by the Council:

Approved by the Mayor:

Effective Date of Ordinance:

Effective Date of Annexation:

May 27, 1981

June 26, 1981

June 12, 1981

Mayor

ALIEST

City Receider

VOL 290 PAGE 223

EXHIBIT A

Parcel 1: Assessor's Parcel Map No. 11-4W-13CA, Tax Lot 2000.

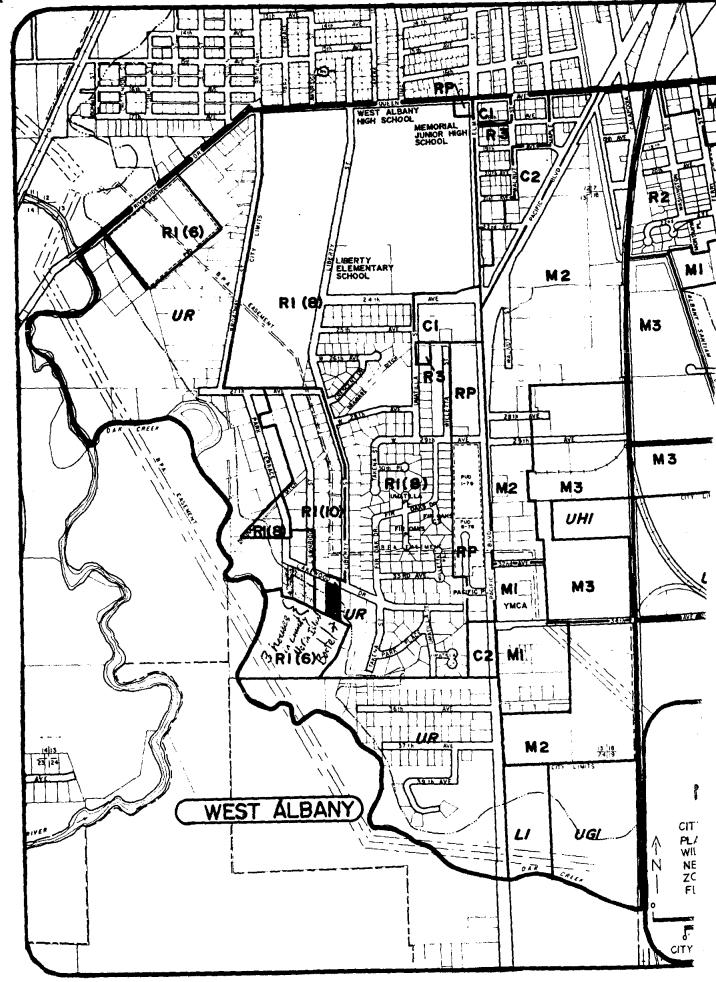
Lot 52, Fir Oaks 2nd Addition and the east 12' of Lot 15, Fir Oaks Revised Addition, including a portion of Lakewood Drive, more specifically described as follows: Beginning at the northeast corner of Lot 52, Fir Oaks 2nd Addition; thence

S 0°26' W, 326.50'; thence N 66°19' W, 110.00'; thence N 62°32' W, 12.00'; thence N 0°23' E, 391.08'; thence S 66°19' E, 122.00'; thence S 0°26' W, 65.30' to the point of beginning.

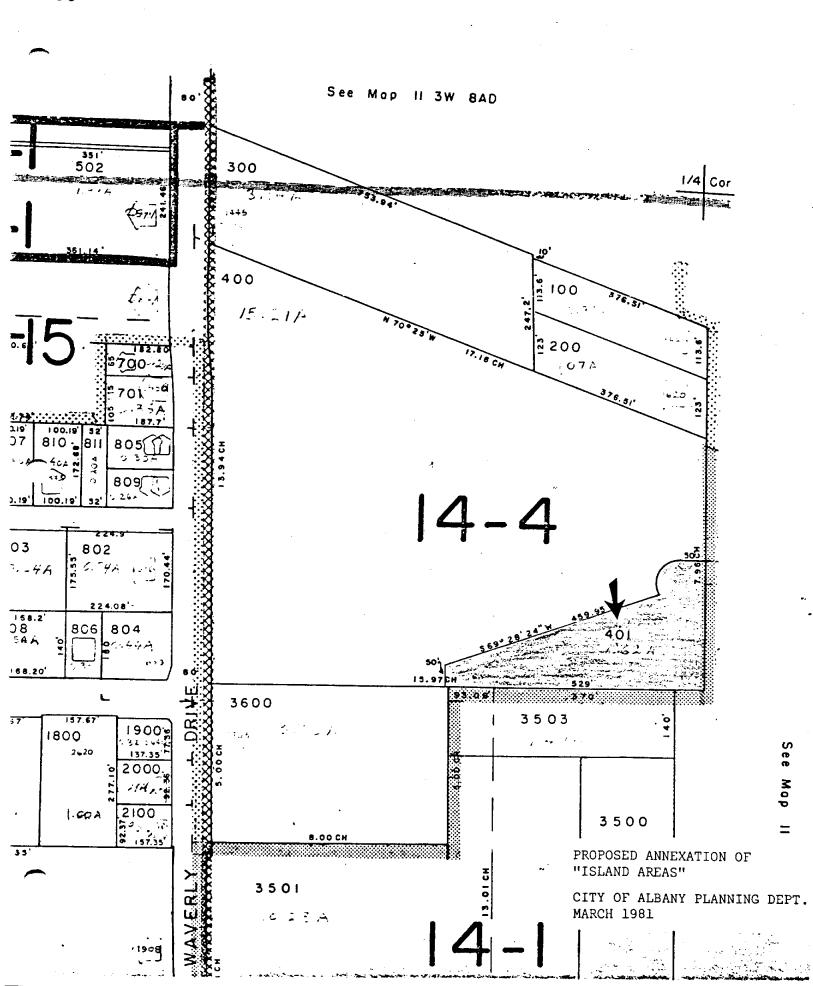
Parcel 2: Assessor's Parcel Map No. 11-3W-8D, Tax Lot 401

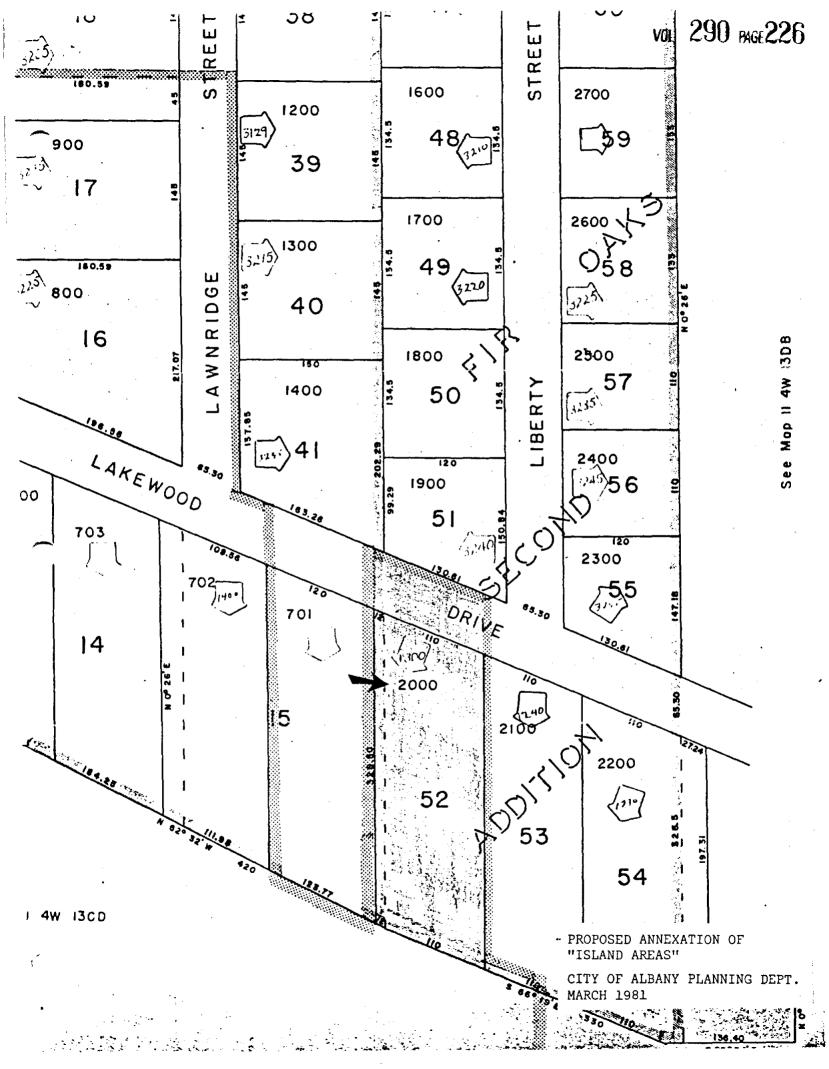
Beginning at a point that is N 1°39' W, 3715.14' and N $88^{\circ}45'$ E, 525.02' from the southwest corner of the Anderson Cox DLC #49 in Section 8, T. 11S., R. 3W. of the Willamette Meridian in Linn County, Oregon; thence

N 1°39' W, 50.00'; thence
N 69°28'24" E, 459.95' to the SE corner of Lot 8, Portside Subdivision; thence
along a 50' radius curve right 101.73' (LC = N 30°19'26" E, 85.07'); thence
N 88°37' E, 50.0'; thence
S 1°23' E, 273.75'; thence
S 88°40'30" W, 529.0' to the point of beginning



1"= 200'





523872 6 June 5, 1981

STATE OF OREGON County of Linn

I hereby certify that the attached was received and duly recorded by me in Linn County records:

Volume: MF 290 Page: 222

At 8:30 O'clock a.m. Witness My Hend and Seal

DEL W. RILEY Linn County Clerk