RESOLUTION NO. 2969

BE IT RESOLVED BY THE ALBANY CITY COUNCIL that it does hereby accept the following easement:

Grantor Brad Hendricks and John Hendricks Nancy Hendricks

Purpose

A 20-foot permanent public utility easement along the east side of their property located at 2692 Del Rio Avenue SE, and also along the west side of their property located at 2708 Del Rio Avenue SE, Albany, Oregon, for the purposes of storm drainage.

DATED this <u>11th</u> day of <u>July</u>, 1990.

ATTEST:

City Recorder

VOL 538 PAGE262

EASEMENT FOR PUBLIC UTILITIES

THIS AGREEMENT, made and entered into this 25^{n} day of $50 \, \text{mm}$, 1990, by and between John Hendricks and Nancy Hendricks, husband and wife, herein called grantors, and the CITY OF ALBANY, a Municipal corporation, herein called "City."

WITNESSETH:

That for and in consideration of the total compensation to be paid by the City, the grantors have this day bargained and sold and by these presents do bargain, sell, convey, and transfer unto the City of Albany, an easement and right-of-way, including the right to enter upon the real property hereinafter described, and to maintain and repair public utilities for the purpose of conveying public utilities services over, across, through, and under the lands hereinafter described, together with the right to excavate and refill ditches and/or trenches for the location of the said public utilities and the further right to remove trees, bushes, under-growth, and other obstructions interfering with the location and maintenance of the said public utilities.

This agreement is subject to the following terms and conditions:

1. The right-of-way hereby granted consists of:

A 20-foot wide permanent utility easement across that property conveyed to John Hendricks and Nancy Hendricks, husband and wife in Volume MF 509, Page 944 Linn County Microfilm Deed Records, 10-feet on either side of a centerline more particularly described as follows and as shown on the attached map labeled EXHIBIT A:

Beginning at the southeast corner of Lot 11, Block 18, as shown and described in the First Addition to Deerfield, a recorded subdivision plat on file at the Linn County Records Office, Linn County, Oregon; thence South 00° 22' 37" West 10.00 feet to the TRUE POINT OF BEGINNING; thence on the southerly extension of the east boundary line and on the east boundary line of said Lot 11, North 00° 22' 37" East 180.00 feet and there terminating.

The permanent easement described herein grants to the City, and to its successors, assigns, authorized agents, or contractors, the perpetual right to enter upon said easement at any time that it may see fit, for construction, maintenance, evaluation and/or repair purposes.

- 3. The easement granted is in consideration of \$1.00 and in further consideration of the public improvements to be placed upon said property and the benefits grantors may obtain therefrom.
- 4. The Grantors do hereby covenant with the City that they are lawfully seized and possessed of the real property above described and that they have a good and lawful right to convey it or any part thereof and that they will forever warrant and defend the title thereto against the lawful claims of all persons whomsoever.

PAGE 1 - EASEMENT

- VOL 538 PAGE263 (
- 5. Upon performing any maintenance, the City shall return the site to original or better condition.
- 6. No permanent structure shall be constructed on this easement.

IN WITNESS WHEREOF, the Grantors have hereunto fixed their hands and seals the day and year above written.

Hendricks

Nancy Hendricks

STATE OF OREGON) County of Linn) ss. City of Albany)

The foregoing instrument was acknowledged before me this $\frac{35^{1/2}}{2}$ day of $\underline{J_{UDE}}$, 1970, by grantor(s) as his/her/their voluntary act and deed.

Notary Public for Oregon My Commission Expires: 9 JAMES F. DAVIS **NOTARY PUBLIC - OREGON** My Commission Expires _

STATE OF OREGON) County of Linn) ss. City of Albany)

I, Steve Bryant as City Manager of the City of Albany, Oregon, pursuant to Resolution Number <u>2969</u>, do hereby accept on behalf of the City of Albany, the above instrument pursuant to the terms thereof this <u>12th</u> day of <u>July</u>, 19<u>90</u>.

CITY OF ALBANY, OREGON City Recorder

PAGE 2 - EASEMENT

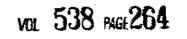
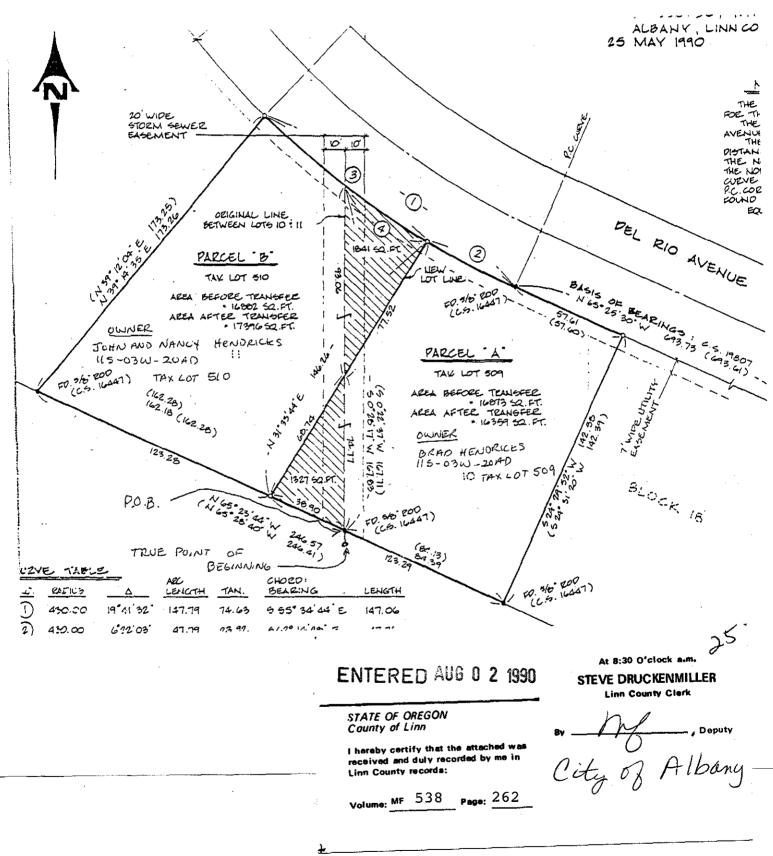


EXHIBIT A:

20-FOOT EASEMENT JOHN AND NANCY HENDRICKS TO THE CITY OF ALBANY



<u>.</u>_____

VOL 538 PAGE 265

LA-08-90

EASEMENT FOR PUBLIC UTILITIES

THIS AGREEMENT, made and entered into this **22** day of **JUNE**, 1990, by and between **Brad Hendricks**, herein called grantors, and the CITY OF ALBANY, a Municipal corporation, herein called "City."

WITNESSETH:

That for and in consideration of the total compensation to be paid by the City, the grantors have this day bargained and sold and by these presents do bargain, sell, convey, and transfer unto the City of Albany, an easement and right-of-way, including the right to enter upon the real property hereinafter described, and to maintain and repair public utilities for the purpose of conveying public utilities services over, across, through, and under the lands hereinafter described, together with the right to excavate and refill ditches and/or trenches for the location of the said public utilities and the further right to remove trees, bushes, under-growth, and other obstructions interfering with the location and maintenance of the said public utilities.

This agreement is subject to the following terms and conditions:

1. The right-of-way hereby granted consists of:

A 20-foot wide permanent utility easement across that property conveyed to Brad Hendricks in Volume MF 509, Page 942 Linn County Microfilm Deed Records, 10-feet on either side of a centerline more particularly described as follows and as shown on the attached map labeled EXHIBIT A:

Beginning at the southeast corner of Lot 11, Block 18, as shown and described in the First Addition to Deerfield, a recorded subdivision plat on file at the Linn County Records Office, Linn County, Oregon; thence South 00° 22' 37" West 10.00 feet to the TRUE POINT OF BEGINNING; thence on the southerly extension of the east boundary line and on the east boundary line of said Lot 11, North 00° 22' 37" East 180.00 feet and there terminating.

The permanent easement described herein grants to the City, and to its successors, assigns, authorized agents, or contractors, the perpetual right to enter upon said easement at any time that it may see fit, for construction, maintenance, evaluation and/or repair purposes.

- 3. The easement granted is in consideration of \$1.00 and in further consideration of the public improvements to be placed upon said property and the benefits grantors may obtain therefrom.
- 4. The Grantors do hereby covenant with the City that they are lawfully seized and possessed of the real property above described and that they have a good and lawful right to convey it or any part thereof and that they will forever warrant and defend the title thereto against the lawful claims of all persons whomsoever.

5. Upon performing any maintenance, the City shall return the site to original or

PAGE 1 - EASEMENT

VOL 538 PAGE 266

better condition.

6. No permanent structure shall be constructed on this easement.

IN WITNESS WHEREOF, the Grantors have hereunto fixed their hands and seals the day and year above written.

Brad Hendricks

STATE OF OREGON County of Linn SS.) City of Albany)

The foregoing instrument was acknowledged before me this 22nd day of June, 1990, by grantor(s) as his/her/their voluntary act and deed.

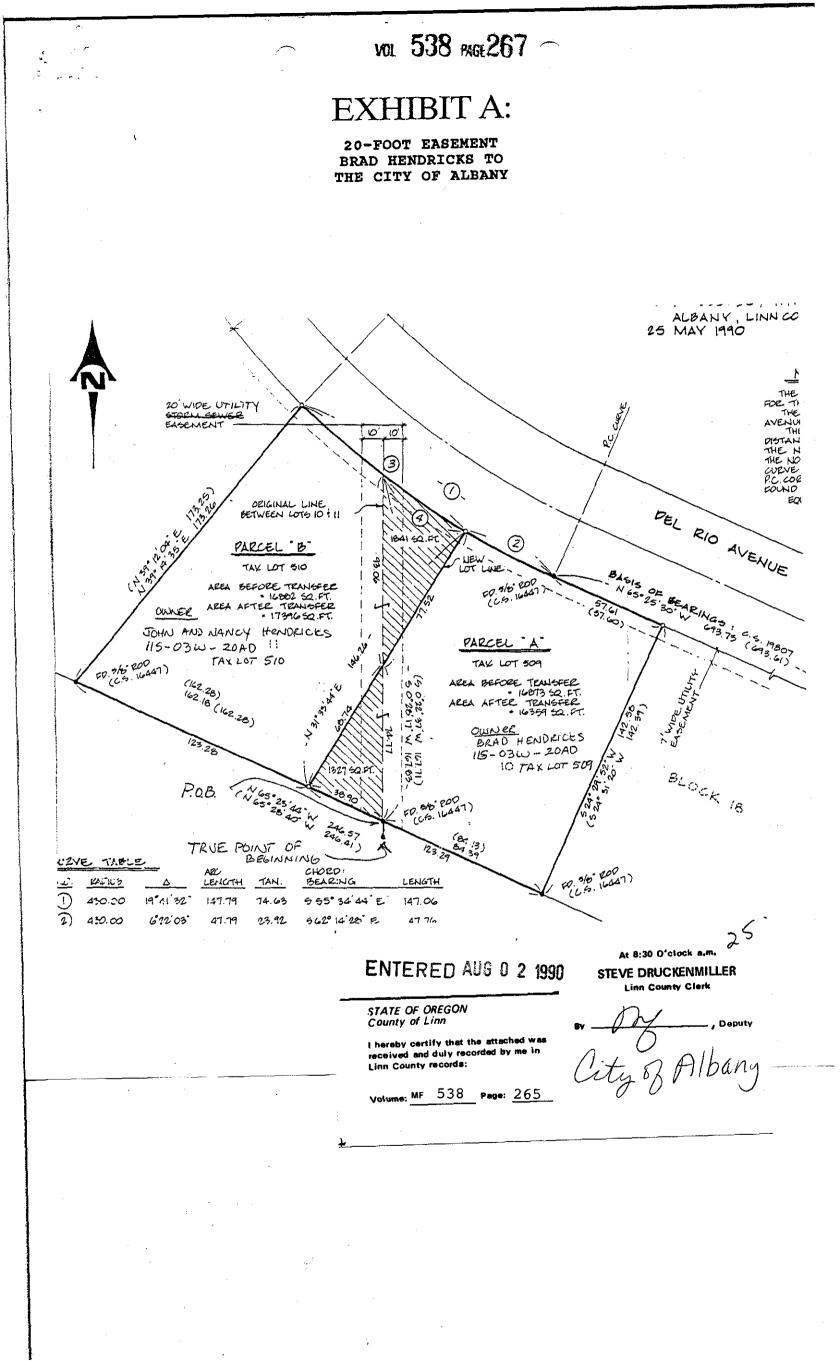
Notary Public for Oregon My Commission Expires: 7 JAMES F. DAVIS NOTARY PUBLIC - QREGON My Commission Expires.

STATE OF OREGON County of Linn) SS. City of Albany

I, Steve Bryant as City Manager of the City of Albany, Oregon, pursuant to Resolution Number 2969, do hereby accept on behalf of the City of Albany, the above instrument pursuant to the terms thereof this 12th day of <u>July</u>, 19<u>90</u>.

CITY OF ALBANY, OREGON Manager City Recorder

PAGE 2 - EASEMENT



Resolution No. 2969

Recorded Document Recorder File No. 0598