#### RESOLUTION NO. 3139

WHEREAS, under and by virtue of the laws of the State of Oregon, the City of Albany is duly authorized and empowered to locate, acquire, construct, reconstruct, alter, enlarge, renew, replace, operate and maintain a sewage collection and disposal system and facility as in the judgment of its City Council is necessary and proper for the City of Albany; and

WHEREAS, under and by virtue of the laws of the State of Oregon, the City of Albany may acquire by purchase, gift, devise, condemnation proceedings or otherwise, such real and personal property, interests therein, easements and rights of way, either within or without the limits of the City as in the judgment of the Council are necessary and proper to exercise its powers; and

WHEREAS, for the purpose of providing a sewage collection and disposal system and facility to serve the City for the health, safety, benefit and general welfare of the public, the City of Albany plans to locate, construct, operate, maintain and repair a sewage collection system in the Benton County portion of the City of Albany.

WHEREAS, Resolution No. 3129 was previously adopted by the City Council of the City of Albany of January 29, 1992, authorizing the condemnation of easements across certain properties for the construction of the aforesaid sewage collection and disposal system and facility, and this resolution is intended to supplement the prior resolution by authorizing condemnation of additional easements.

NOW, THEREFORE, BE IT RESOLVED, by the City Council of the City of Albany, as follows:

- 1. The City of Albany does hereby find and declare that there is needed and required for the location, construction, operation, maintenance, repair and improvement of the City of Albany sanitary sewer system, easement rights in the real property owned by the individuals listed on Exhibit "1", attached hereto and by reference incorporated herein, and further described by tax lot number as set forth on Exhibit "2", attached hereto and by this reference incorporated herein. The locations of said easements are more particularly described on Exhibits "3", "4" and "5", attached hereto and by reference incorporated herein.
- 2. The location, construction, operation, maintenance, repair and improvement of the City of Albany sanitary sewer system for which the easements in the real property described in Exhibits "3", "4" and "5" are required and being taken are necessary to serve the public interest. The sanitary sewer system has been planned, designed, located and will be constructed in a

manner that will be most compatible with the greatest public benefit and the least private injury or damage.

- 3. The City of Albany, it agents and its attorneys be and they are hereby authorized to attempt to agree with the owners and other persons set forth in Exhibit "1" who have an interest in the real property and interest therein described in Exhibits "3", "4" and "5" as to the compensation to be paid for the appropriation of the property and easement rights, and in the event that no satisfactory agreement can be reached, then the attorneys for the City of Albany be and the same hereby are directed and authorized to commence and prosecute to final determination such proceedings as may be necessary to acquire the easement rights in said real property, and that upon the filing of such proceedings, possession of the real property and interest therein may be taken immediately.
- 4. Upon the trial of any suit or action instituted to acquire the easement rights in said real property, the attorneys acting for and on behalf of the City of Albany be and hereby are authorized to make such stipulation, agreement or admission as in their judgment may be for the best interest of the City of Albany.
- 5. In order to protect the health, safety and welfare of the public, an emergency exists and it is necessary that no undue delay be encountered in obtaining access to and possession of the real property and interest therein described in Exhibits "3", "4" and "5" in order to establish and implement the sanitary sewer system and facility; and, therefore, this resolution shall be in force and effect from and after its passage by the City Council of the City of Albany.

6. This resolution is passed and adopted by the City Council of the City of Albany on this \_\_/2 day of February, 1992, and is hereby entered in full in the minutes and records of the City Council as of said date.

Mayor

ATTEST:

City Recorder

#### EXHIBIT "1"

Pamela J. Chambers 15828 Lobster Valley Rd. Alsea, Oregon 97324-9436 File No. 201

Ursula Tabor 1337 Skyline Drive N.W. Albany, Oregon 97321 File No. 292

Richard & Barbara Borden 1359 Skyline Drive N.W. Albany, Oregon 97321 File No. 203

Charles P. & Jean Mueller 6683 Timberlane Drive Independence, Ohio 44131-6565 File No. 204

Benton County Finance & Taxation, ATTN: Mary Otley 180 N.W. 5th Corvallis, Oregon 97330 File No. 205

Oscar C. & Mildred A. Aarnes 626 3rd Ave. S.E. Albany, Oregon 97321 File No. 206

Herbert Rigoni & Mary Simmons 10760 Dogwood Circle Yorba Linda, CA 92686 Property: 1452 Skyline Drive N.W., Albany, Oregon File No. 207

Denis H. Derksen & Rachel Derksen 1484 Skyline Drive N.W. Albany, Oregon 97321 File No. 208

#### EXHIBIT "1" CONT.

Hans H. & Alice A. Schallig 1242 Skyline Drive N.W. Albany, Oregon 97321 File No. 209

Mark D. Azeveda & Kathy L. Cook-Azevedo 1210 Skyline Drive N.W. Albany, Oregon 97321 File No. 210

Wayne A. & Mary F. Michele, Russell W. Tripp 2657 Skyline Drive N.W. Albany, Oregon 97321 File No. 211

Wayne A. & Mary F. Michele 2657 Skyline Drive N.W. Albany, Oregon 97321 File No. 212

James W. & Patricia H. Maier 2193 Maier Lane N.W. Albany, Oregon 97321 File No. 213

James W. & Patricia H. Maier 2193 Maier Lane N.W. Albany, Oregon 97321 File No. 214

#### EXHIBIT "2"

Tax Lot No. 10-4-26DD-1900, File No. 201

Tax Lot No. 10-4-36CB-1300, File No. 202

Tax Lot No. 10-4-36CB-1301, File No. 203

Tax Lot No. 10-4-36CB-1400, File No. 204

Tax Lot No. 10-4-36CB-1490, File No. 205

Tax Lot 10-4-36CB-1500, File No. 206

Tax Lot No. 10-4-36CB-1600, File No. 207

Tax Lot No. 10-4-36CB-1700, File No. 208

Tax Lot No. 10-4-36CC-100, 101, File No. 209

Tax Lot No. 10-4-36CC-200, File No. 210

Tax Lot No. 10-4-36CC-900, File No. 211

Tax Lot No. 10-4-36CC-2500, File No. 212

Tax Lot No. 10-4-36CC-3304, File No. 213

Tax Lot No. 10-4-36CC-3307, File No. 214

PAGE DE OF

ALBX0003

North Albany Wastewater Collection System Sheet No. 88 January 27, 1992

10-4-26DD Tax Lot No. 1900 File No. 201 Benton County Records Microfilm No. M-26970-81

## PAN

#### PERMANENT UTILITY EASEMENT

A portion of that tract of land conveyed by Deed recorded March 30, 1981 and filed as Microfilm Record M-26970-81, Benton County Records, being within the Northeast 1/4, Northeast 1/4, Section 35, Township 10 South and Range 4 West of the Willamette Meridian in Benton County, State of Oregon, being more particularly described as follows:

The northerly 8.00 feet of the southerly 20.00 feet of said tract.

Containing an area of 1,800 square feet, more or less.

#### TEMPORARY CONSTRUCTION EASEMENT

A portion of that tract of land conveyed by Deed recorded March 30, 1981 and filed as Microfilm Record M-26970-81, Benton County Records, being within the Northeast 1/4, Northeast 1/4, Section 35, Township 10 South and Range 4 West of the Willamette Meridian in Benton County, State of Oregon, being more particularly described as follows:

The southerly 30.00 feet of said tract.

Containing an area of 6,750 square feet, more or less.

Gary R. Anderson January 27, 1992

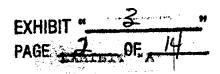
P.L.S. 2434

DAVID EVANS AND ASSOCIATES, INC.

ENGLIVEERS, SURVEYORS, PLANNERS, LANDSCAPE ARCHITECTS, SCIENTISTS OFFICES IN OREGON, WASHINGTON AND CALIFORNIA 2828 S.W. CORBETT AVENUE

PORTLAND, OREGON 97201-4830 S+d(503) 223-6663 FAX (503) 223-2701

TOLZ EZZ ERS OUSSH SNHAR MANTE TO ZG ZG SSI SLAT



ALBX0003

North Albany Wastewater Collection System Sheet No. 99 January 27, 1992

10-4-36CB Tax Lot No. 1300 File No. 202 Benton County Records Microfilm M-43233-73

### PAN

#### PERMANENT UTILITY EASEMENT

A portion of that fract of land conveyed by Deed recorded September 7, 1973 and filed in Microfilm Record M-43233-73, Benton County Records, being within the Northwest 1/4, Southwest 1/4, Section 36, Township 10 South and Range 4 West of the Willamette Meridian in Benton County, State of Oregon, being more particularly described as follows:

The northerly 8.00 feet of said tract.

Containing an area of 1,088 square feet, more or less.

#### TEMPORARY CONSTRUCTION EASEMENT

A portion of that tract of land conveyed by Deed recorded September 7, 1973 and filed in Microfilm Record M-43233-73, Benton County Records, being within the Northwest 1/4, Southwest 1/4, Section 36, Township 10 South and Range 4 West of the Willamette Meridian in Benton County, State of Oregon, being more particularly described as follows:

The northerly 18.00 feet of said tract.

Containing an area of 2,448 square feet, more or less.

Gary R. Anderson January 27, 1992

P.L.S. 2434

DAVID EVANS AND ASSOCIATES, INC.

ENGINEERS, SURVEYORS, PLANNERS, LANDSCAPE ARCHITECTS, SCIENTISTS OFFICES IN OREGON, WASHINGTON AND CALIFORNIA 2828 S.W. CORBETT AVENUE PORTLAND, OREGON 97201-4830

(\*93) 223-6663 FAX (503) 223-2701

TOUT COT COCCH CLULT ATA

PAGE BERELDING OF 14

ALBX0003

North Albany Wastewater Collection System Sheet No. 99 January 27, 1992 10-4-36CB Tax Lot No. 1301 File No. 203 Benton County Records Microfilm M-24581-81

## DEA

#### PERMANENT UTILITY EASEMENT

A portion of that tract of land conveyed by Deed recorded January 5, 1981 and filed in Microfilm Record M-24581-81, Benton County Records, being within the Northwest 1/4, Southwest 1/4, Section 36, Township 10 South and Range 4 West of the Willamette Meridian in Benton County, State of Oregon, being more particularly described as follows:

The northerly 20.00 feet of the westerly 190.00 feet of said tract as measured from the most westerly line of said tract.

Containing an area of 2,723 square feet, more or less.

#### TEMPORARY CONSTRUCTION EASEMENT

A portion of that tract of land conveyed by Deed recorded January 5, 1981 and filed in Microfilm Record M-24581-81, Benton County Records, being within the Northwest 1/4, Southwest 1/4, Section 36, Township 10 South and Range 4 West of the Willamette Meridian in Benton County, State of Oregon, being more particularly described as follows:

The northerly 30.00 feet of the westerly 190.00 feet of said tract as measured from the most westerly line of said tract.

Containing an area of 3,286 square feet, more or less.

Gary R. Anderson January 27, 1992

P.L.S. 2434

DAVID EVANS AND ASSOCIATES, INC.
ENGINEERS, SURVEYORS, PLANNERS, LANDSCAPE ARCHITECTS, SCIENTISTS
OFFICES IN OREGON, WASHINGTON AND CALIFORNIA

2828 S.W. CORBETT AVENUE

FORTLAND, OREGON 97201-4830 6 (433) 223-6663 FAX (503) 223-2701

LEB 04 . 65 05:33HW DUNID ENUNS HEROC 203 SS3 SS0T

ALBX0003

North Albany Wastewater Collection System Sheet No. 98 January 27, 1992

10-4-36CB Tax Lot No. 1400 File No. 204 Benton County Records Microfilm M-21786-86

#### PERMANENT UTILITY EASEMENT

A portion of that tract of land conveyed by Deed recorded September 25, 1986 and filed in Microfilm Record M-21786-86, Benton County Records, being within the Northwest 1/4, Southwest 1/4, Section 36, Township 10 South and Range 4 West of the Willamette Meridian in Benton County, State of Oregon, being more particularly described as follows:

The southerly 5.00 feet of the Westerly 350.00 feet of said tract.

Containing an area of 1,750 square feet, more or less.

#### TEMPORARY CONSTRUCTION EASEMENT

A portion of that tract of land conveyed by Deed recorded September 25, 1986 and filed in Microfilm Record M-21786-86, Benton County Records, being within the Northwest 1/4, Southwest 1/4, Section 36, Township 10 South and Range 4 West of the Willamette Meridian in Benton County, State of Oregon, being more particularly described as follows:

The southerly 15.00 feet of the westerly 360.00 feet of said tract.

Containing an area of 5,400 square feet, more or less.

Gary R. Anderson January 27, 1992

DAVID EVANS AND ASSOCIATES, INC.

ENGINEERS, SURVEYORS, PLANNERS, LANDSCAPE ARCHITECTS, SCIENTISTS OFFICES IN OREGON, WASHINGTON AND CALIFORNIA 2828 S.W. CORBETT AVENUE

PORTLAND, OREGON 97201-4850 (503) 223-6663 FAX (503) 223-2701 EXHIBIT "3"
PAGE 5 OF 4

ALBX0003

North Albany Wastewater Collection System Sheet No. 98 January 27, 1992 10-4-36CB Tax Lot No. 1490 File No. 205 Benton County Records Microfilm M-55583-75

## 53

#### PERMANENT UTILITY EASEMENT

A portion of that tract of land conveyed by Deed recorded May 7, 1975 and filed in Microfilm Record M-55583-75, Benton County Records, being within the Northwest 1/4, Southwest 1/4, Section 36, Township 10 South and Range 4 West of the Willamette Meridian in Benton County, State of Oregon, being more particularly described as follows:

The westerly 350.00 feet of said tract.

Containing an area of 5,250 square feet, more or less.

#### TEMPORARY CONSTRUCTION EASEMENT

A portion of that tract of land conveyed by Deed recorded May 7, 1975 and filed in Microfilm Record M-55583-75, Benton County Records, being within the Northwest 1/4, Southwest 1/4, Section 36, Township 10 South and Range 4 West of the Willamette Meridian in Benton County, State of Oregon, being more particularly described as follows:

The westerly 360.00 feet of said tract.

Containing an area of 5,400 square feet, more or less.

Gary R. Amderson

L.S. 2434

January 27, 1992

PAGE \*\*\*

ALBX0003

North Albany Wastewater Collection System Sheet No. 95 January 27, 1992

10-4-36CB Tax Lot No. 1500 File No. 206 Benton County Records Deed Book 181, Page 181

#### PERMANENT UTILITY EASEMENT

A portion of that tract of land conveyed by Deed recorded May 16, 1962 and filed in Deed Book 181, Page 181, Benton County Records, being within the Northwest 1/4, Southwest 1/4, Section 36, Township 10 South and Range 4 West of the Willamette Meridian in Benton County, State of Oregon, being more particularly described as follows:

The westerly 36.00 feet of said tract.

Containing an area of 10,764 square feet, more or less.

#### TEMPORARY CONSTRUCTION EASEMENT

A portion of that tract of land conveyed by Deed recorded May 16, 1962 and filed in Deed Book 181, Page 181, Benton County Records, being within the Northwest 1/4, Southwest 1/4, Section 36, Township 10 South and Range 4 West of the Willamette Meridian in Benton County, State of Oregon, being more particularly described as follows:

The westerly 46.00 feet of said tract.

Containing an area of 13,754 square feet, more or less.

Anderson

P.L.S. 2434

January 27, 1992

DAVID EVANS AND ASSOCIATES, INC.

ENGINEERS, SURVEYORS, PLANNERS, LANDSCAPE ARCHITECTS, SCIENTISTS OFFICES IN OREGON, WASHINGTON AND CALIFORNIA 2828 S.W. CORBETT AVENUE

PORTLAND, OREGON 97201-4830 (503) 223-6663 FAX (503) 223-2701

ALBX0003

North Albany Wastewater Collection System Sheet No. 95 January 27, 1992

10-4-36CB Tax Lot No. 1600 File No. 207 Benton County Records Microfilm No. M-117468-89

#### PERMANENT UTILITY EASEMENT

A portion of that tract of land conveyed by Deed recorded November 16, 1989 and filed as Microfilm Record M-117468-89, Benton County Records, being within the Northwest 1/4, Southwest 1/4, Section 36, Township 10 South and Range 4 West of the Willamette Meridian in Benton County, State of Oregon, being more particularly described as follows:

The westerly 32.00 feet of said tract.

Containing an area of 4,640 square feet, more or less.

#### TEMPORARY CONSTRUCTION EASEMENT

A portion of that tract of land conveyed by Deed recorded November 16, 1989 and filed as Microfilm Record M-117468-89, Benton County Records, being within the Northwest 1/4, Southwest 1/4, Section 36, Township 10 South and Range 4 West of the Willamette Meridian in Benton County, State of Oregon, being more particularly described as follows:

The westerly 42.00 feet of said tract.

Containing an area of 6,090 square feet, more or less.

Gary R. Anderson January 27, 1992

DAVID EVANS AND ASSOCIATES, INC.

ENGINEERS, SURVEYORS, PLANNERS, LANDSCAPE ARCHITECTS, SCIENTISTS OFFICES IN OREGON, WASHINGTON AND CALIFORNIA

2826 S.W. CORBETT AVENUE PORTLAND, OREGON 97201-4830

27 (203) 223-6663 FAX (503) 223-2701

エスノフ ピンフ そのこ つつべらみ らいみんご

PAGE OF 14

ALBX0003

North Albany Wastewater Collection System Sheet No. 95 January 27, 1992 10-4-36CB Tax Lot No. 1700 File No. 208 Benton County Records Microfilm No. M-131703-91

### D(2)

#### PERMANENT UTILITY EASEMENT

A portion of that tract of land conveyed by Deed recorded February 4, 1991 and filed as Microfilm Record M-131703-91, Benton County Records, being within the Northwest 1/4, Southwest 1/4, Section 36, Township 10 South and Range 4 West of the Willamette Meridian in Benton County, State of Oregon, being more particularly described as follows:

The westerly 30.00 feet of said tract.

Containing an area of 4,350 square feet, more or less.

#### TEMPORARY CONSTRUCTION EASEMENT

A portion of that tract of land conveyed by Deed recorded February 4, 1991 and filed as Microfilm Record M-131703-91, Benton County Records, being within the Northwest 1/4, Southwest 1/4, Section 36, Township 10 South and Range 4 West of the Willamette Meridian in Benton County, State of Oregon, being more particularly described as follows:

The westerly 40.00 feet of said tract.

Containing an area of 5,800 square feet, more or less.

Gary R. Amderson January 27, 1992 B I Q 2434

DAVID EVANS AND ASSOCIATES, INC.

ENGINEERS, SURVEYORS, PLANNERS, LANDSCAPE ARCHITECTS, SCIENTISTS OFFICES IN OREGON, WASHINGTON AND CALIFORNIA

2828 S.W. CORBETT AVENUE

PORTLAND, OREGON 97201-4830 61 (203) 223-6663 FAX (503) 223-2701

LEB 01 .92 05:39PM DAVID EVANS ASSOC 503 223 2701

ALBX0003

North Albany Wastewater Collection System Sheet No.'s 99 & 100 January 27, 1992 10-4-36CC Tax Lot No. 100, 101
File No. 209
Benton County Records
Microfilm No. M-57342-84

## **5**(3)

#### PERMANENT UTILITY EASEMENT

A portion of that tract of land conveyed by Deed recorded April 24, 1984 and filed as Microfilm Record M-57342-84, Benton County Records, being within the Southwest 1/4, Southwest 1/4, Section 36, Township 10 South and Range 4 West of the Willamette Meridian in Benton County, State of Oregon, being more particularly described as follows:

The westerly 40.00 feet of said tract. Together with the southerly 20.00 feet of said tract excepting therefrom the easterly 330.00 feet. Together with the easterly 30.00 feet of said tract.

Containing an area of 33,145 square feet, more or less.

#### TEMPORARY CONSTRUCTION EASEMENT

A portion of that tract of land conveyed by Deed recorded April 24, 1984 and filed as Microfilm Record M-57342-84, Benton County Records, being within the Southwest 1/4, Southwest 1/4, Section 36, Township 10 South and Range 4 West of the Willamette Meridian in Benton County, State of Oregon, being more particularly described as follows:

The westerly 50.00 feet of said tract. Together with the southerly 30.00 feet of said tract excepting therefrom the easterly 320.00 feet. Together with the easterly 30.00 feet of said tract.

Containing an area of 40,487 square feet, more or less.

Gary R. Anderson P.L.

P.L.S. 2434

January 27, 1992

DAVID EVANS AND ASSOCIATES, INC.

ENGENEERS, SURVEYORS, PLANNERS, LANDSCAPE ARCHITECTS, SCIENTISTS

OFFICES IN OREGON, WASHINGTON AND CALIFORNIA

2828 S.W. CORBETT AVENUE

**PORTLAND. OREGON 97201-4830** 

(\$03) 223-6663 FAX (\$03) 223-2701

LEB 01, 35 05:40PM DAVID EVANS ASSOC 503 223 2701

ALBX0003

North Albany Wastewater Collection System Sheet No.'s 97 & 99 January 27, 1992 10-4-36CC Tax Lot No. 200 File No. 210 Benton County Records Microfilm No. M-64328-85

#### PERMANENT UTILITY EASEMENT

A portion of that tract of land conveyed by Deed recorded January 28, 1985 and filed as Microfilm Record M-64328-85 Benton County Records, being within the Southwest 1/4, Southwest 1/4, Section 36, Township 10 South and Range 4 West of the Willamette Meridian in Benton County, State of Oregon, being more particularly described as follows:

The westerly 20.00 feet of said tract. Together with the southerly 20.00 feet of said tract excepting therefrom the easterly 250.00 feet. Together with the easterly 30.00 feet of said tract.

Containing an area of 7,578 square feet, more or less.

#### TEMPORARY CONSTRUCTION EASEMENT

A portion of that tract of land conveyed by Deed recorded January 28, 1985 and filed as Microfilm Record M-64328-85 Benton County Records, being within the Southwest 1/4, Southwest 1/4, Section 36, Township 10 South and Range 4 West of the Willamette Meridian in Benton County, State of Oregon, being more particularly described as follows:

The westerly 30.00 feet of said tract. Together with the southerly 30.00 feet of said tract excepting therefrom the easterly 250.00 feet. Together with the easterly 30.00 feet of said tract.

Containing an area of 9,264 square feet, more or less.

Gary R. Anderson P.L.S. 2434 January 27, 1992

DAVID EVANS AND ASSOCIATES, INC.

ENGINEERS, SURVEYORS, PLANNERS, LANDSCAPE ARCHITECTS, SCIENTISTS OFFICES IN OREGON, WASHINGTON AND CALIFORNIA 2828 S.W. CORDETT AVENUE

PORTLAND, OREGON 97201-4830 (503) 223-6663 FAX (503) 223-2701 EZ d

LEB QL . 35 QS: 41PM DAVID EVANS ASSOC 503 223 2701

PAGE PERFORMANCE PROPERTY PAGE

ALBX0003

North Albany Wastewater Collection System Sheet No. 95 January 27, 1992 10-4-36CC Tax Lot No. 900 File No. 211 Benton County Records Deed Book 179, Page 185

#### PERMANENT UTILITY EASEMENT

DEM

A portion of that tract of land conveyed as Lot 6, Block 2, SKYLINE TERRACE, by Deed recorded October 20, 1961 and filed in Deed Book 179, Page 185, Benton County Records, being within the Southwest 1/4, Southwest 1/4, Section 36, Township 10 South and Range 4 West of the Willamette Meridian in Benton County, State of Oregon, being more particularly described as follows:

The northeasterly 20.00 feet of said tract.

Containing an area of 2,964 square feet, more or less.

#### TEMPORARY CONSTRUCTION EASEMENT

A portion of that tract of land conveyed as Lot 6, Block 2, SKYLINE TERRACE, by Deed recorded October 20, 1961 and filed in Deed Book 179, Page 185, Benton County Records, being within the Southwest 1/4, Southwest 1/4, Section 36, Township 10 South and Range 4 West of the Willamette Meridian in Benton County, State of Oregon, being more particularly described as follows:

The northeasterly 30.00 feet of said tract.

Containing an area of 4,611 square feet, more or less.

Gary R. Anderson & P.L.S. 2434

January 27, 1992

DAVID EVANS AND ASSOCIATES, INC.
ENGINEERS, SURVEYORS, PLANNERS, LANDSCAPE ARCHITECTS, SCIENTISTS
OFFICES IN OREGON, WASHINGTON AND CALIFORNIA

2828 S.W. CORBETT AVENUE PORTIAND, OREGON 97201-4830 SZ -(203) 223-6663 FAX (503) 223-2701 PAGE WIDE OF 14

ALBX0003

North Albany Wastewater Collection System Sheet No. 96 January 27, 1992 10-4-36CC Tax Lot No. 2500 File No. 212 Benton County Records Microfilm No. M-46463-83

## 530

#### PERMANENT UTILITY EASEMENT

A portion of that tract of land conveyed as Lot 1, Block 2, SKYLINE TERRACE, by Deed recorded March 25, 1983 and filed as Microfilm Record M-46463-83, Benton County Records, being within the Southwest 1/4, Southwest 1/4, Section 36, Township 10 South and Range 4 West of the Willamette Meridian in Benton County, State of Oregon, being more particularly described as follows:

The southerly 20.00 feet of said tract, excepting therefrom the easterly 10.00 feet.

Containing an area of 2,534 square feet, more or less.

#### TEMPORARY CONSTRUCTION EASEMENT

A portion of that tract of land conveyed as Lot 1, Block 2, SKYLINE TERRACE, by Deed recorded March 25, 1983 and filed as Microfilm Record M-46463-83, Benton County Records, being within the Southwest 1/4, Southwest 1/4, Section 36, Township 10 South and Range 4 West of the Willamette Meridian in Benton County, State of Oregon, being more particularly described as follows:

The southerly 30.00 feet of said tract, excepting therefrom the easterly 10.00 feet.

Containing an area of 3,772 square feet, more or less.

Gary R. Anderson

P.L.S. 2434

January 27, 1992

DAVID EVANS AND ASSOCIATES, INC.

ENGINEERS, SURVEYORS, PLANNERS, LANDSCAPE ARCHITECTS, SCIENTISTS OFFICES IN OREGON, WASHINGTON AND CALIFORNIA 2828 S.W. CORBETT AVENUE

PORTLAND, OREGON 97201-4830

22 -03) 223-6663 FAX (503) 223-2701

EXHIBIT "\_\_\_\_3\_\_\_"
PAGE \_\_\_13\_\_ OF \_\_14\_\_

ALBX0003

North Albany Wastewater Collection System Sheet No. 98 January 27, 1992 10-4-36CC Tax Lot No. 3304
File No. 213
Benton County Records
Microfilm No. M-39501-73 &
Microfilm No. M-39866-73

#### PERMANENT UTILITY EASEMENT

A portion of that tract of land conveyed by Deeds recorded April 9, 1973 and filed as Microfilm Record M-39501-73 and recorded April 26, 1973 and filed as Microfilm Record M-39866-73, Benton County Records, being within the Southwest 1/4, Southwest 1/4, Section 36, Township 10 South and Range 4 West of the Willamette Meridian in Benton County, State of Oregon, being more particularly described as follows:

The westerly 20.00 feet of said tract.

Containing an area of 3,073 square feet, more or less.

#### TEMPORARY CONSTRUCTION EASEMENT

A portion of that tract of land conveyed by Deeds recorded April 9, 1973 and filed as Microfilm Record M-39501-73 and recorded April 26, 1973 and filed as Microfilm Record M-39866-73, Benton County Records, being within the Southwest 1/4, Southwest 1/4, Section 36, Township 10 South and Range 4 West of the Willamette Meridian in Benton County, State of Oregon, being more particularly described as follows:

The westerly 30.00 feet of said tract.

Containing an area of 4,465 square feet, more or less.

Gary R. Anderson January 27, 1992 P.L.S. 2434

DAVID EVANS AND ASSOCIATES, INC.

ENGINEERS, SURVEYORS, PLANNERS, LANDSCAPE ARCHITECTS, SCIENTISTS OFFICES IN OREGON, WASHINGTON AND CALIFORNIA

2828 S.W. CORBETT AVENUE PORTLAND, OREGON 97201-4830 SZ (23) 223-6663 FAX (503) 223-2701

TOTA CAS COU U

PAGE OF 14

ALBX0003

North Albany Wastewater Collection System Sheet No. 98 January 27, 1992 10-4-36CC Tax Lot No. 3307 File No. 214 Benton County Records Microfilm No. M-36530-72

#### PERMANENT UTILITY EASEMENT

DEM

A portion of that tract of land conveyed by Deed recorded November 20, 1992 and filed as Microfilm Record M-36530-72, Benton County Records, being within the Southwest 1/4, Southwest 1/4, Section 36, Township 10 South and Range 4 West of the Willamette Meridian in Benton County, State of Oregon, being more particularly described as follows:

The westerly 20.00 feet of said tract.

Containing an area of 5,488 square feet, more or less.

#### TEMPORARY CONSTRUCTION EASEMENT

A portion of that tract of land conveyed by Deed recorded November 20, 1992 and filed as Microfilm Record M-36530-72, Benton County Records, being within the Southwest 1/4, Southwest 1/4, Section 36, Township 10 South and Range 4 West of the Willamette Meridian in Benton County, State of Oregon, being more particularly described as follows:

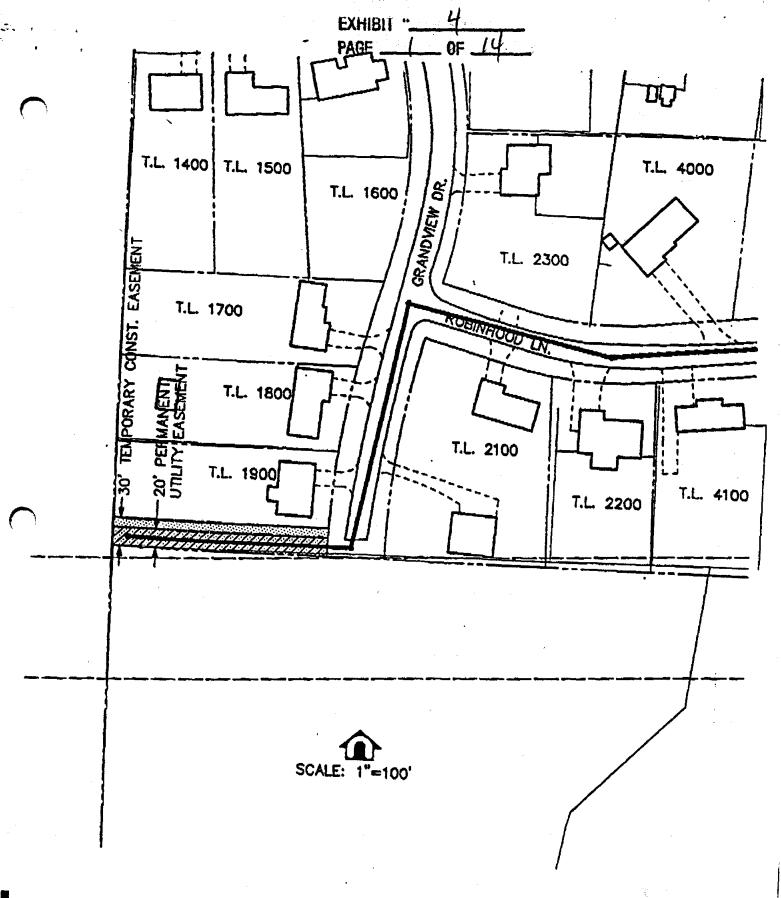
The westerly 30.00 feet of said tract.

Containing an area of 8,290 square feet, more or less.

Gary R. Amierson

P.L.S. 2434

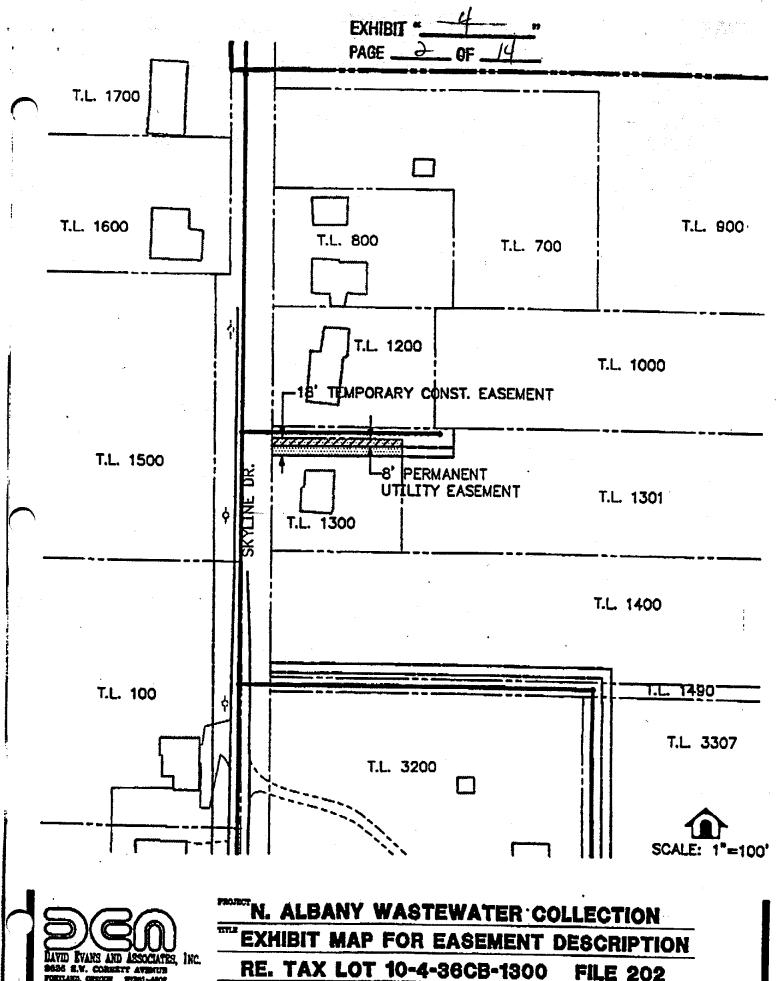
January 27, 1992





9.9

RE: TAX LOT 10-4-26DD-1900 FILE 201

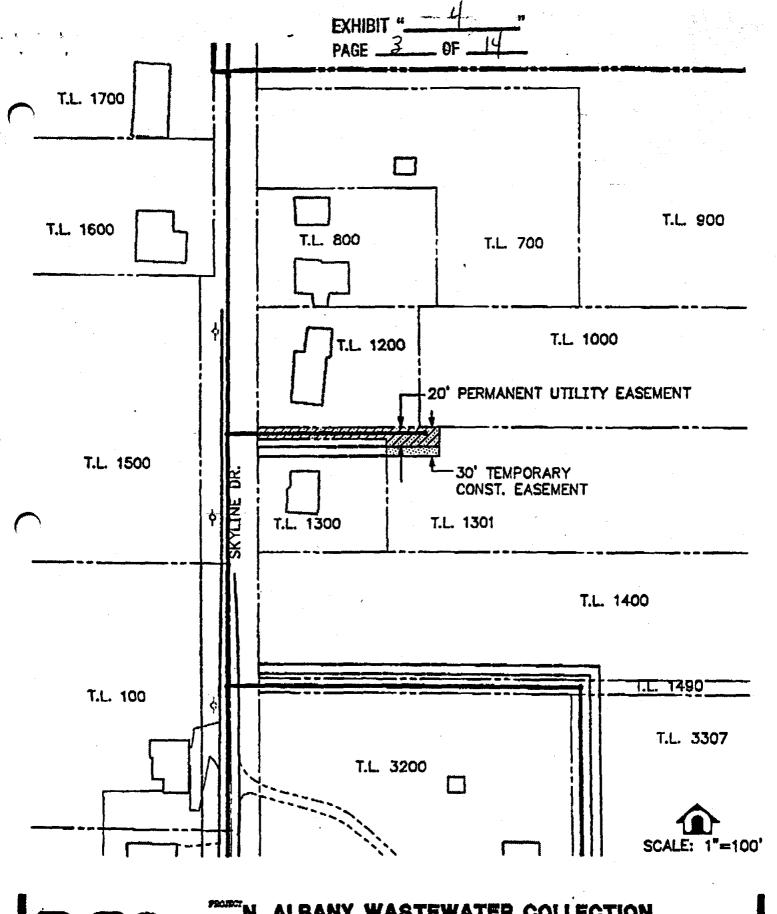


**FILE 202** BOALE

ALEXOCO3 **BD8** 

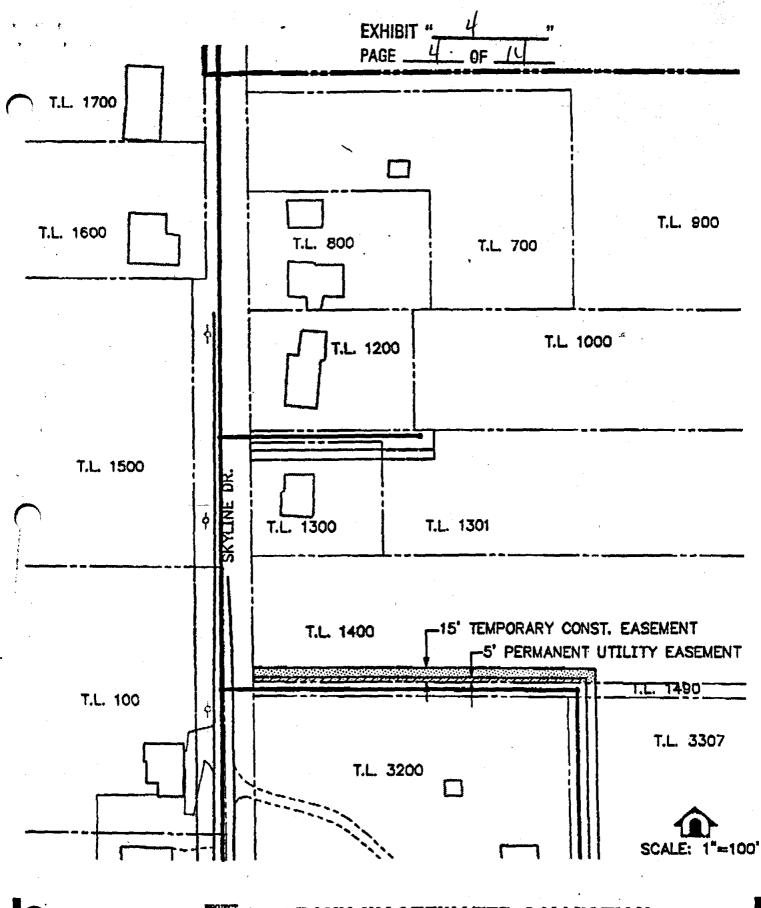
- 1"=100"

1-27-93





# PROJECT N. ALBANY WASTEWATER COLLECTION TITLE EXHIBIT MAP FOR EASEMENT DESCRIPTION RE. TAX LOT 10-4-36CB-1301 FILE 203 PILE DRAWN BY BEACH BY SCALE ALEXCOCCS EDG GRA 1"-100" 1-271-92





## \*\*\*EXHIBIT MAP FOR EASEMENT DESCRIPTION RE. TAX LOT 10-4-36CB-1400 FILE 204

PILE DRAWN BY DESIGN BY SCALE DATE ALEXCOCC SD6 GRA 14-100' 1-21-82

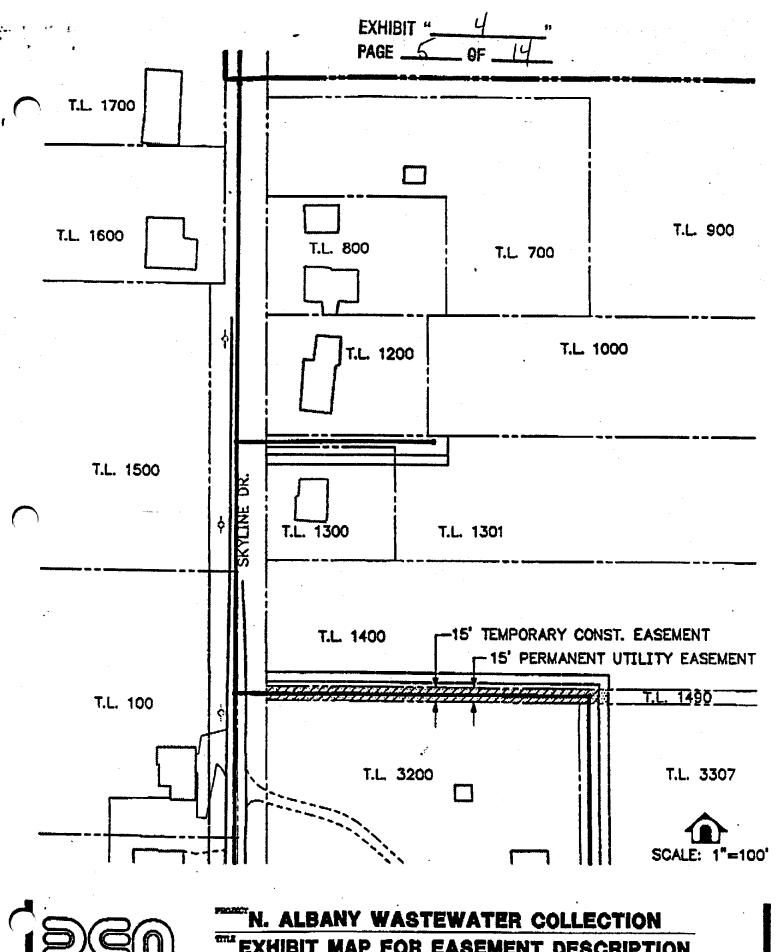
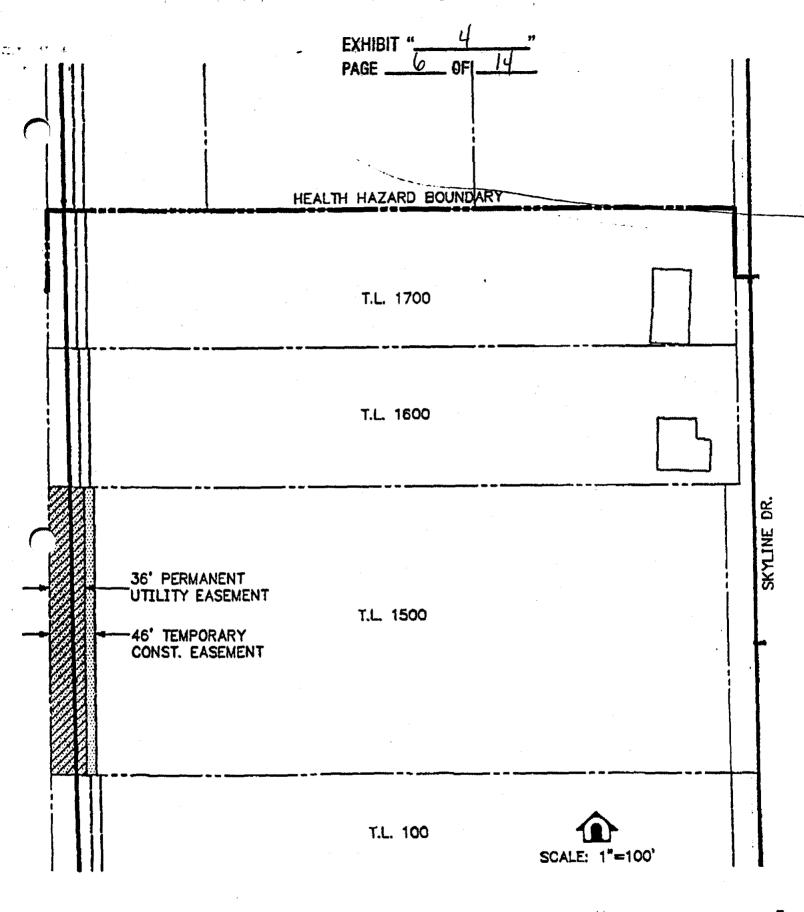
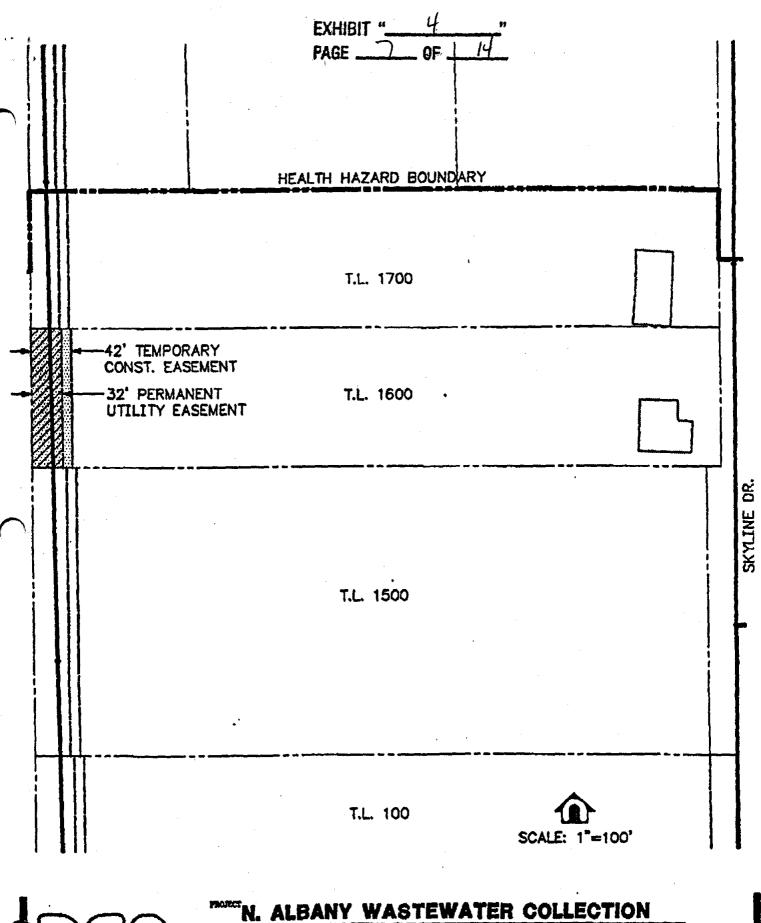


EXHIBIT MAP FOR EASEMENT DESCRIPTION EVANS AND ASSOCIATES, INC. RE. TAX LOT 10-4-36CB-1490 **FILE 205** DEATH MY ALBX0003 GRA 1"=100" 1-27-92 51.역


HER BY JOS BESTERN DHAID EARNS RESOC SEE SEE STAIL

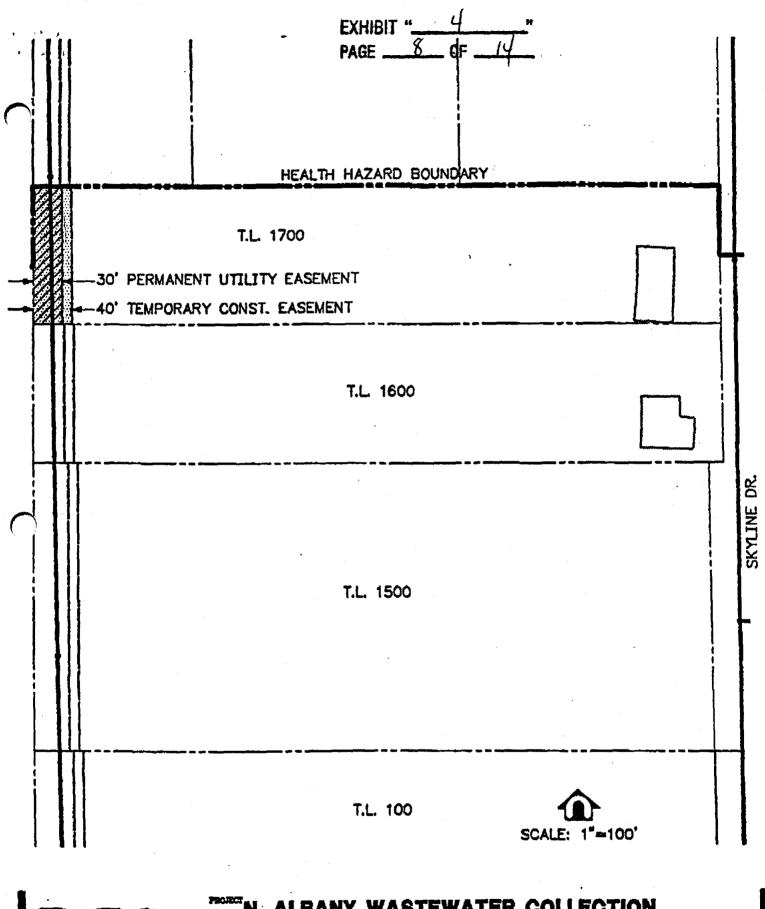






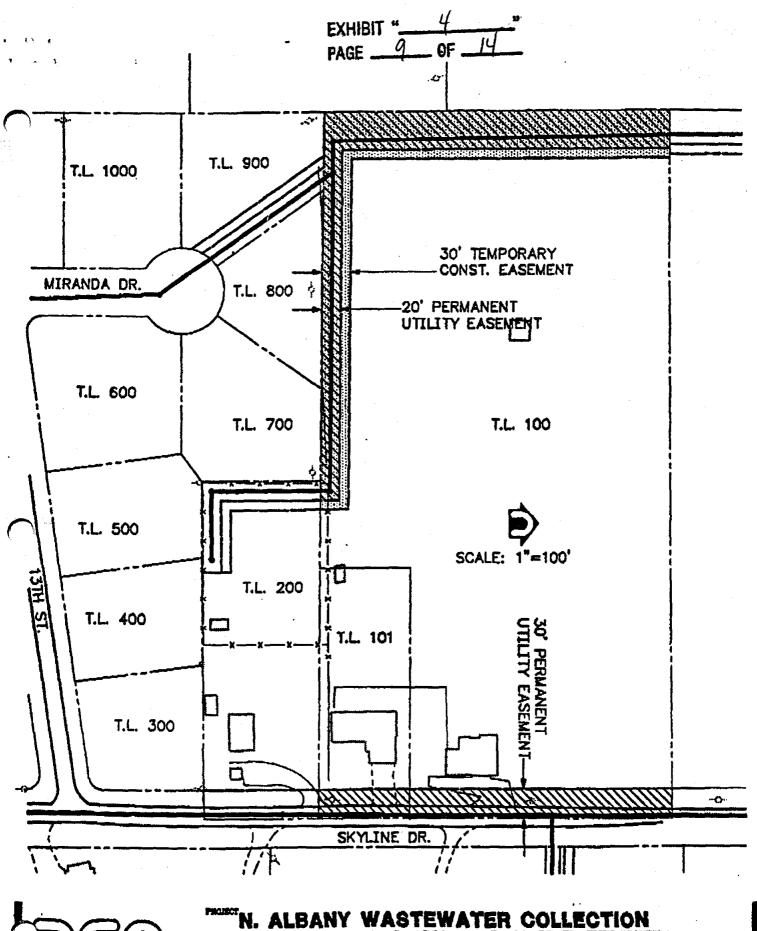








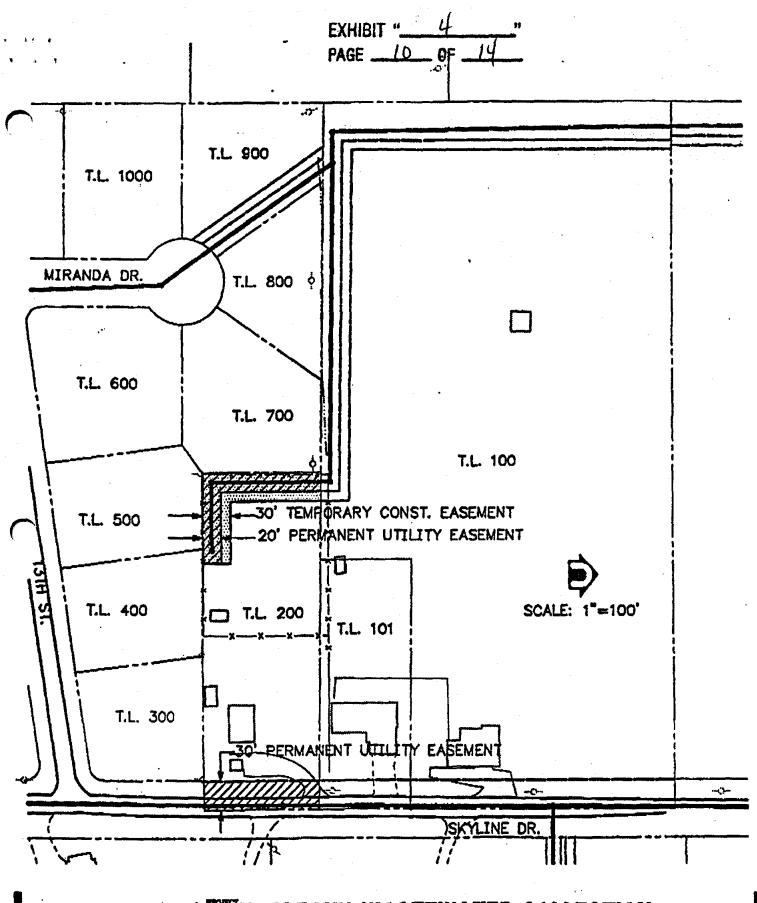
RE: TAX LOT 10-4-36CB-1700 FILE 208



DEGO BAYED BYANS AND ASSOCIATES, INC. 6663 S.V. CORRECT AVENUE PORTLAID, GREEON STROIT-4602 (600) 283-4661

RE: TAX LOT 10-4-36CC-100 & 101 FILE 209

FILE DEATH BY DESIGN BY COLUMN BATE
ALIDXOCOS EDG GRA 1"=100" 1-27-62





N. ALBANY WASTEWATER COLLECTION EXHIBIT MAP FOR EASEMENT DESCRIPTION

RE: TAX LOT 10-4-36CC-200

**FILE 210** 

7112 **BD**5 ALEXOCO3

GRA

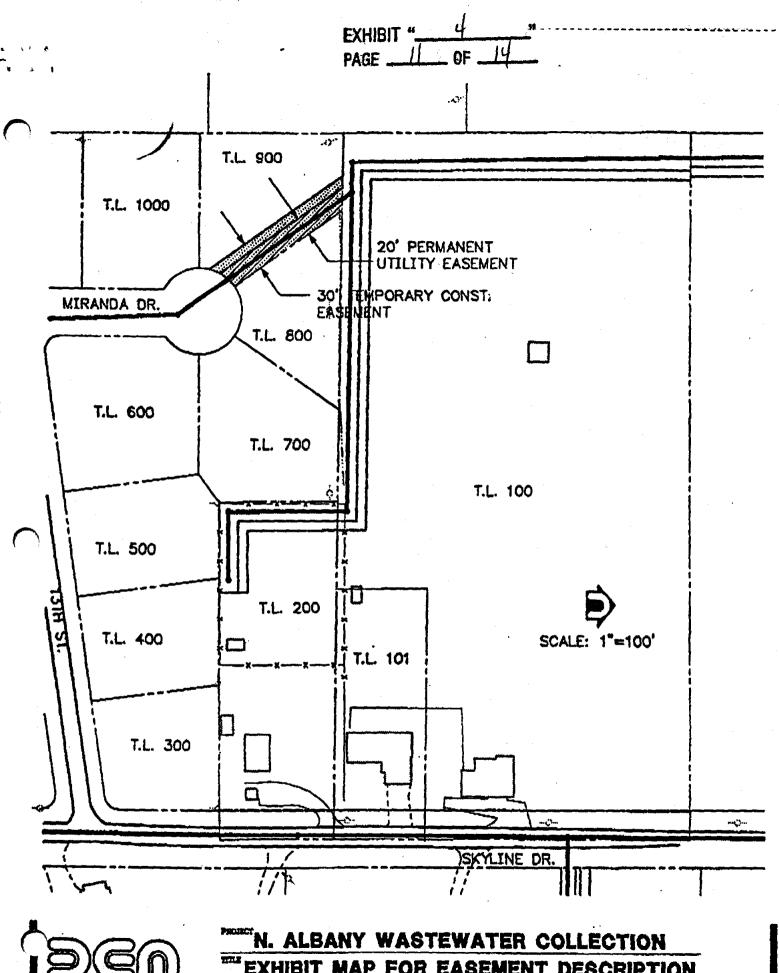




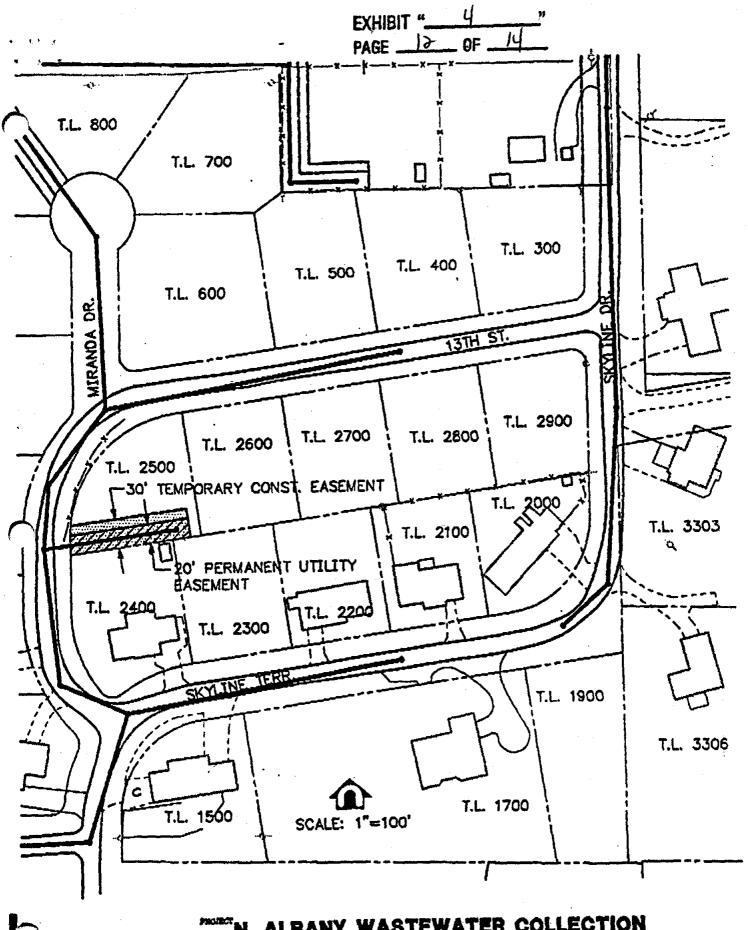
EXHIBIT MAP FOR EASEMENT DESCRIPTION

RE: TAX LOT 10-4-86CC-900 **FILE 211** 

712 ALEXOCO3 BDS DESCH BY GRA

1"-100"

DATE 1-27-82



AVID EVANS AND ASSOCIATES, INC.

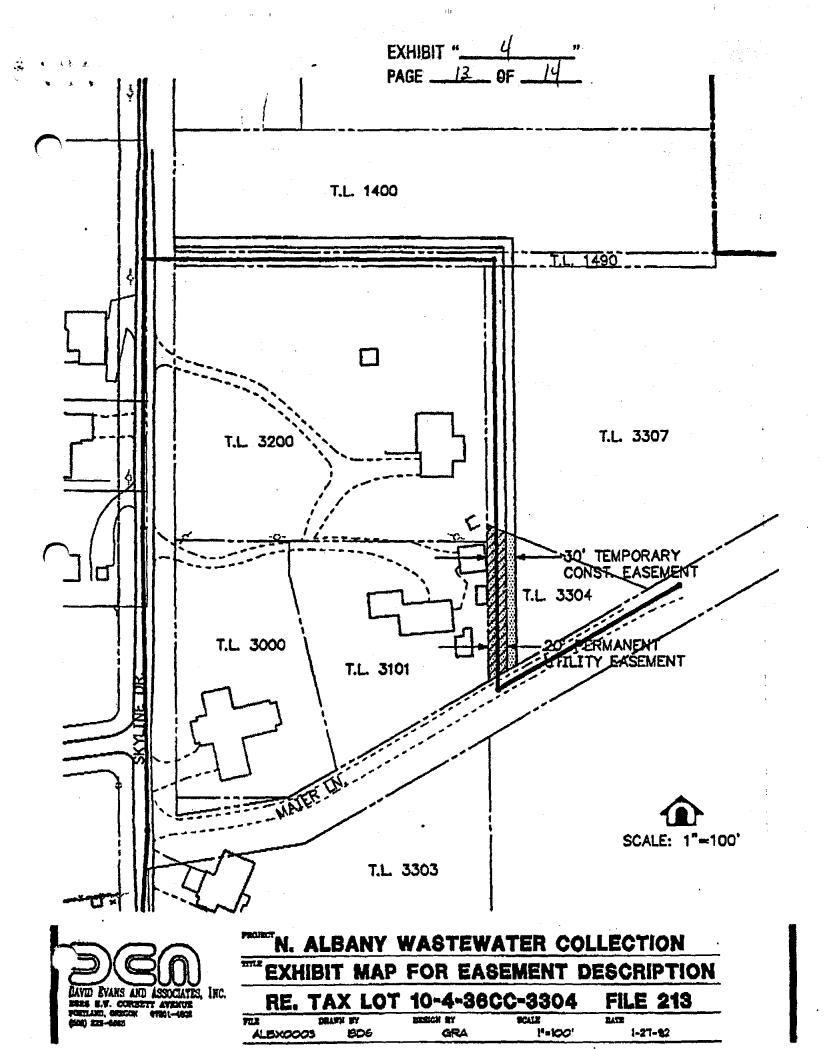
ALEXOCO3

**BD6** 

N. ALBANY WASTEWATER COLLECTION EXHIBIT MAP FOR EASEMENT DESCRIPTION

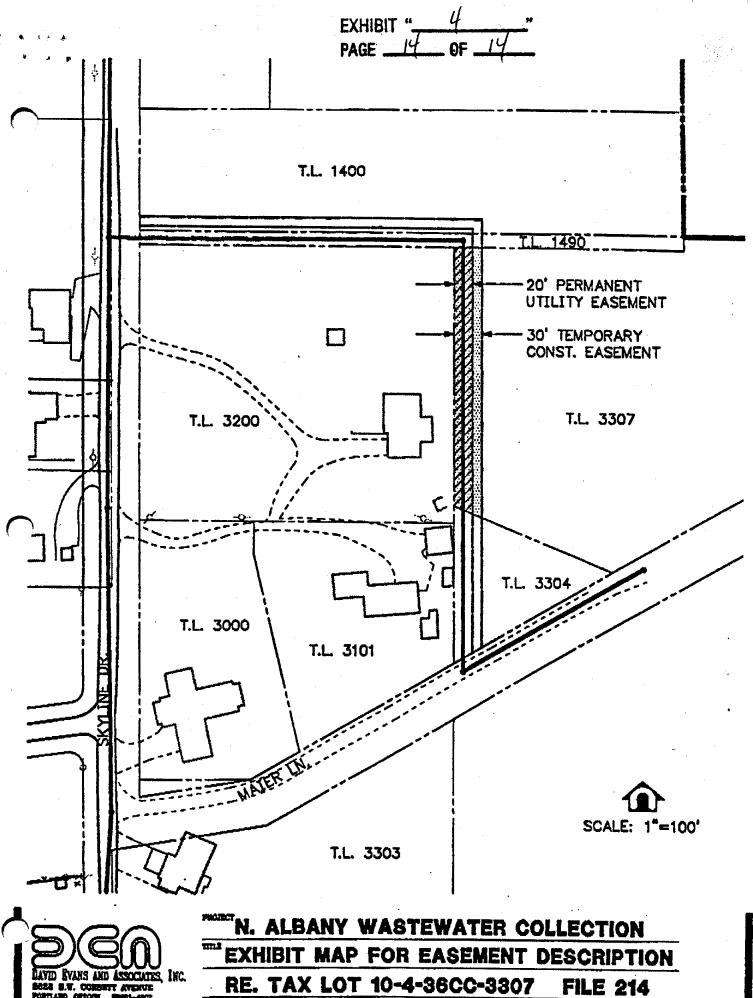
RE: TAX LOT 10-4-36CC-2500 **FILE 212** 1-27-92 GRA 1"-100"

מר שאננו האגדה באאום אססמר סמם כרם



P.30

TRIT CTT CAC TOCCH CHILL ATTHA HICK TO TO TO



DATE

DRAWN BY ALBX0003

BDS

GRA

" 1"-100"

1-27-92

## (SHERWOOD AREA)

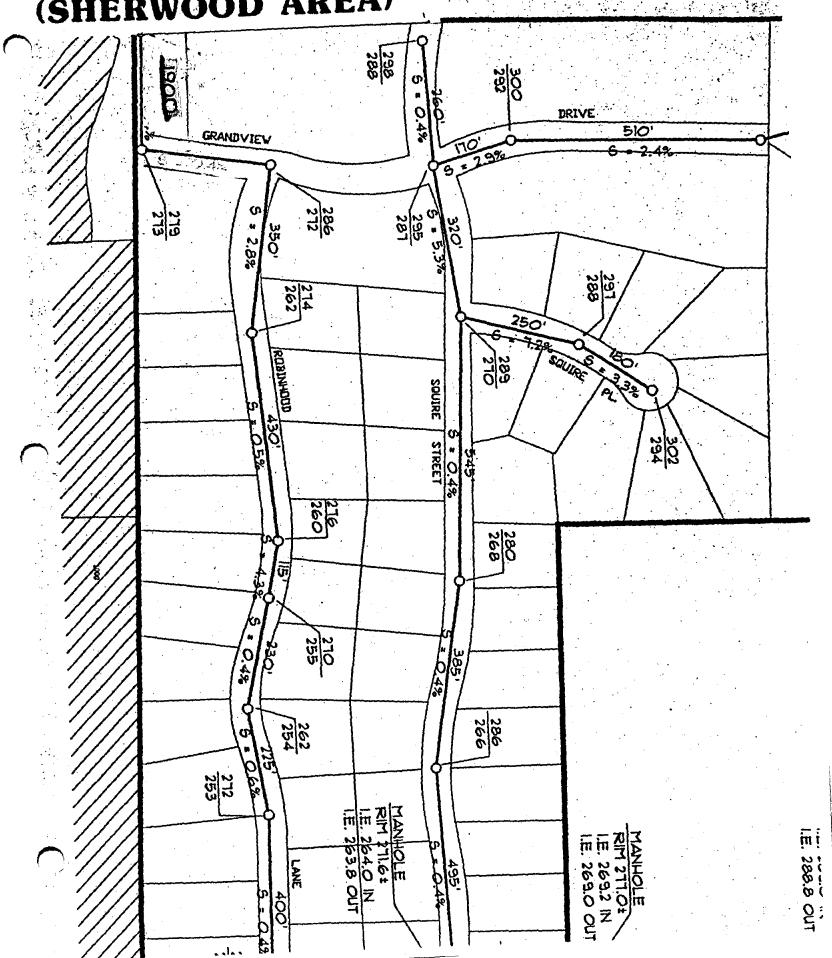


EXHIBIT 5 PAGE 2 OF 2

