RESOLUTION NO. 4222

A RESOLUTION ACCEPTING THE FOLLOWING DEDICATION:

Grantor

Purpose

City of Albany

1-foot wide barrier/reserve strips to be dedicated as public right-of-way, more particularly described in attached EXHIBIT "A," shown in the attached EXHIBITS "B" and "C".

NOW, THEREFORE, BE IT RESOLVED by the Albany City Council that it does hereby accept this dedication.

DATED THIS 26TH DAY OF JANUARY 2000.

Lalla Count in

ATTEST: <u>Ven Thempson</u> City Recorder

VOL 1088 PAGE 394

DEDICATION DEED

KNOW ALL MEN BY THESE PRESENTS, that, the **City of Albany**, **Oregon**, hereinafter referred to as the Grantor, does dedicate to the City of Albany for street and utility right-of-way purposes, all that real property situated in Linn County, State of Oregon, described as follows:

See legal description on attached Exhibit "A" and maps on attached Exhibits "B" and "C"

and covenants that the Grantor is the owner of the above described property free of all encumbrances save and except reservations in patents and easements of record, and will warrant and defend the same against all persons who may lawfully claim the same.

The deed granted herein is in consideration of \$1.00, receipt of which is acknowledged by the Grantor, and in further consideration of the public improvements to be placed upon said property and the benefits grantors may obtain therefrom. Nothing herein shall reduce or limit grantors obligation to pay any costs or assessments which may result from the improvements.

IN WITNESS WHEREOF, the Grantor has hereunto affixed his/her/their signature this \parallel^{\bullet} day of $J_{\Omega\Omega}$.

GRANTOR:

CITY OF ALBANY OREGON.

By:

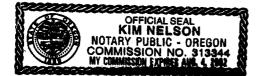
City Recorder

STATE OF OREGON) County of Linn) ss. City of Albany)

The foregoing instrument was acknowledged before me this $\underline{11 \pm 2}$ day of $\underline{\sqrt{anuart}}$, 2000, by Ken Thompson, City Recorder of the City of Albany, an Oregon Municipality, on behalf of municipality.

Notary Public for the State of

My Commission Expires: Qua 4, 2002



CITY OF ALBANY:

STATE OF OREGON)County of Linn) ss.City of Albany)

Manager

ATTEST:

in The

City Recorder

Reserve Strip to Right of Way Dedication Deed, Page 1 of 4

TAXES: EXEMPT

VOL 1088 PAGE 395

Exhibit "A"

(Legal Description of 1-foot wide barrier/reserve strips to be dedicated as public right-of-way):

Two 1-foot wide barrier strips in 27th and 28th Avenues between the First Addition to Kenwood Subdivision and Phase I of Lexington Subdivision in Albany, Linn County, Oregon (as described in Linn County Microfilm Deed Records Volume 887, Page 523). Labeled as Tract 1 and Tract 2 on attached Exhibit "B".

Tracts A, B, C, D, E, and F as shown on the Lexington Subdivision Phase I plat map, in Albany, Linn County, Oregon (as described in Linn County Microfilm Deed Records Volume 852, Page 447). Labeled as Tracts A, B, C, D, E, and F on attached Exhibit "B".

Tract M as shown on Lexington Subdivision Phase III plat map, in Albany, Linn County, Oregon (as described in Linn County Microfilm Deed Records Volume 948, Page 901). Labeled as Tract M on attached Exhibit "B".

Tracts U, V, and W as shown on the Lexington Subdivision Phase IV plat map, in Albany, Linn County, Oregon (as described in Linn County Microfilm Deed Records Volume 976, Page 671). Labeled as Tracts U, V, and W on attached Exhibit "B".

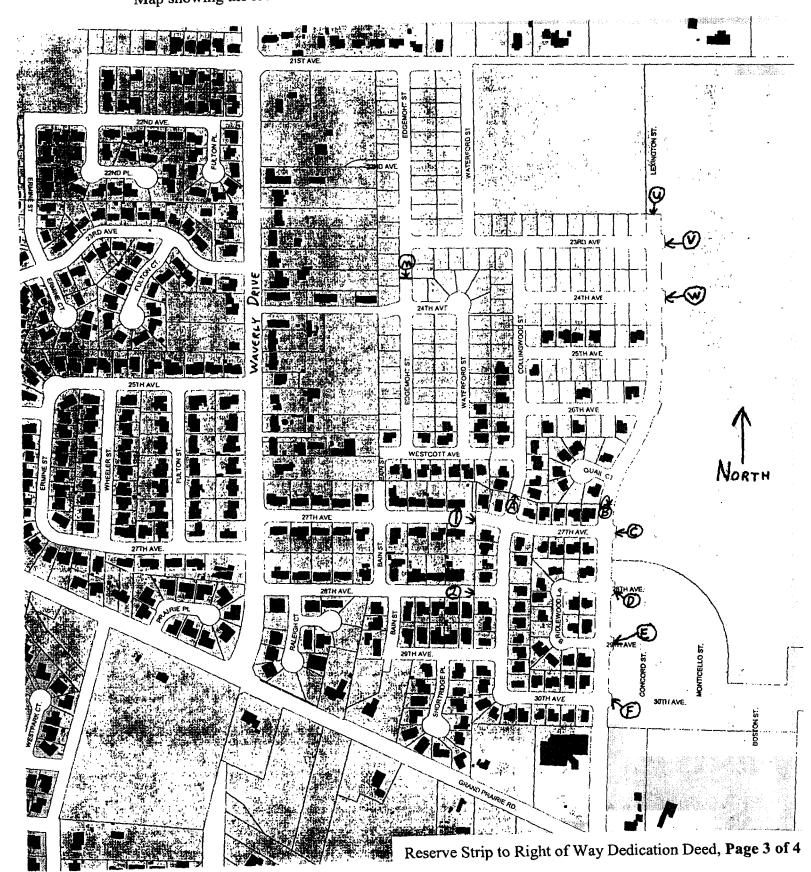
Tracts X, Y, Z, AA, and BB as shown on the Lexington Subdivision Phase V plat map, in Albany, Linn County, Oregon (as described in Linn County Microfilm Deed Records Volume 1074, Page 920). Labeled as Tracts X, Y, Z, AA, and BB on attached Exhibit "C".

Reserve Strip to Right of Way Dedication Deed, Page 2 of 4

Vol 1088ma 396

Exhibit "B"

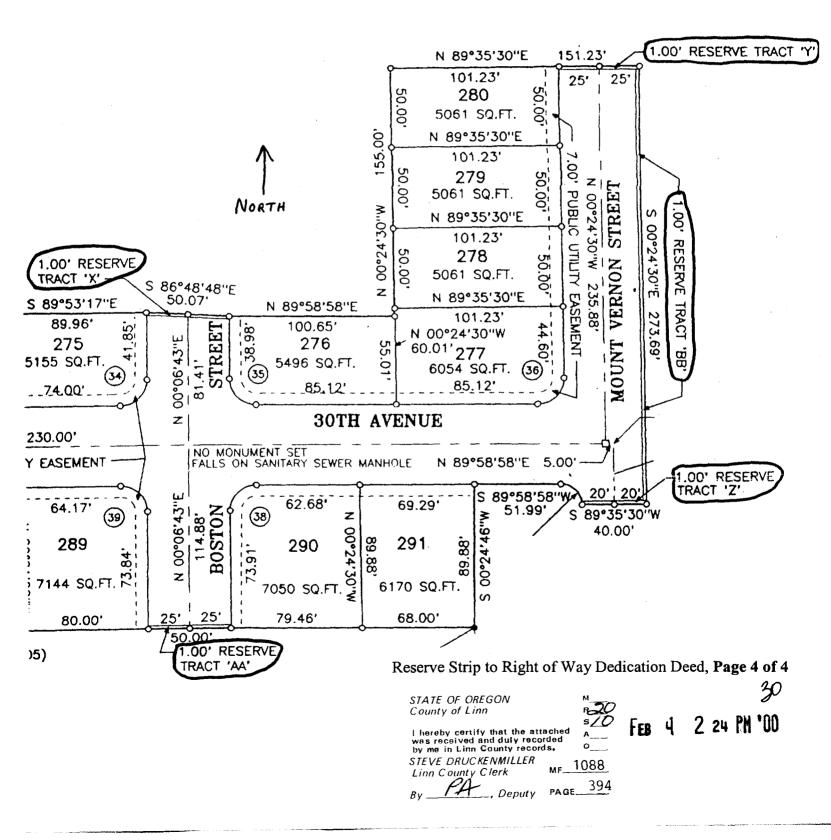
Map showing the locations of Tracts 1, 2, A, B, C, D, E, F, M, U, V, AND W.



VOL 1088 PAGE 397

Exhibit "C"

Map showing the locations of Tracts X, Y, Z, AA, and BB.



Resolution No. 4222

Recorded Document Recorder File No. 3539