RESOLUTION NO. 4235

A RESOLUTION ACCEPTING THE FOLLOWING EASEMENT:

Grantor

Purpose

Citizens Bank

A triangular piece of land at the northeast corner of Clay Street and 14th Avenue for sidewalk and public utility easement purposes, more particularly described in attached EXHIBIT "A," shown in the attached EXHIBIT "B," and located in attached vicinity map.

NOW, THEREFORE, BE IT RESOLVED by the Albany City Council that it does hereby accept this easement.

DATED THIS 8TH DAY OF MARCH 2000.

ATTEST:

G:\Legal\Easement\RCitizensBank-TS-99-1.DOC

EASEMENT FOR PUBLIC UTILITIES

THIS AGREEMENT, made and entered into this 24th day of whicipal Corporation, between Citizens Bank, herein called Grantors, and the CITY OF ALBANY, a Municipal Corporation, herein called "City."

WITNESSETH:

That for and in consideration of the total compensation to be paid by the City, the grantors have this day bargained and sold and by these presents do bargain, sell, convey, and transfer unto the City of Albany, an easement and right-of-way, including the right to enter upon the real property hereinafter described, and to maintain and repair public utilities for the purpose of conveying public utilities services over, across, through, and under the lands hereinafter described, together with the right to excavate and refill ditches and/or trenches for the location of the said public utilities and the further right to remove trees, bushes, under-growth, and other obstructions interfering with the location and maintenance of the said public utilities.

This agreement is subject to the following terms and conditions:

- 1. The right-of-way hereby granted consists of:
 - See attached legal description labeled EXHIBIT A and attached map labeled EXHIBIT B.
- 2. The permanent easement described herein grants to the City, and to its successors, assigns, authorized agents, or contractors, the perpetual right to enter upon said easement at any time that it may see fit, for construction, maintenance, evaluation and/or repair purposes.
- 3. The easement granted is in consideration of the public improvements to be placed upon said property and the benefits grantors may obtain therefrom.
- 4. The Grantors do hereby covenant with the City that they are lawfully seized and possessed of the real property above described and that they have a good and lawful right to convey it or any part thereof and that they will forever warrant and defend the title thereto against the lawful claims of all persons whomsoever.
- 5. Upon performing any maintenance, the City shall return the site to original or better condition.
- 6. No permanent structure shall be constructed on this easement.

Return to: City of Albany - Recorder P.O. Box 490, Albany, OR 97321

File: TS-99-1, 14TH & CLAY TRAFFIC SIGNAL

VOI 1094 PAGE 642

IN WITNESS WHEREOF, the Grantors have hereunto fixed their hands and seals the day and year above written.

GRANTOR: CITIZENS BANK	CITY OF ALBANY:
By: Jaollesqua Title: SVP/CFO	STATE OF OREGON) County of Linn) ss City of Albany)
STATE OF	I, Steve Bryant as City Manager of the City of Albany, Oregon, pursuant to Resolution Number, do hereby accept on behalf of the City of Albany, the above instrument pursuant to the terms thereof this, and, 2000.
by Lack Listers SUP/CFO (title), of Citizens Bank, an Occuponation, on behalf of the corporation. Notary Public for Occuponation	Sity Manager
My Commission Expires: May 39,3000	ATTEST:
OFFICIAL SEAL JENNIFER STANAWAY NOTARY PUBLIC - OREGON COMMISSION NO.054461 MY-GOMMISSION EXPIRES MAY 29, 2000 By:	Detty Laughrell City Rooteder Clurk
Title: 5VP/C00	
STATE OF	
OFFICIAL SEAL JENNIFER STANAWAY NOTARY PUBLIC - OREGON COMMISSION NO.054461 MY COMMISSION EXPIRES MAY 29, 2000	

G:\Engineer\Streets\CITIZENSEASEMENT.Y91.doc

File: TS-99-1, 14TH & CLAY TRAFFIC SIGNAL

Engineers • Planners • Surveyors

EXHIBIT "A"

(Description of Public Utility and Sidewalk Easement)

An easement over a portion of that Citizens Bank Tract described by deed recorded in Microfilm Volume 480, Page 863 of the Linn County Deed Records on September 6, 1988 that is more particularly described as follows:

Beginning at the southwest corner of said Citizens Bank Tract, which point being North 01°28′15" West 3432 feet, North 89°04′54" West 1016.78 feet and North 01°33′30" West 35.03 feet from the southeast corner of the Leander Burkhart Donation Land Claim No. 50 in Township 11 South, Range 3 West, Willamette Meridian, Linn County, Oregon; thence North 01°35′12" West, along the west line of said tract, a distance of 15.00 feet; thence South 43°35′24" East 20.91 feet to a point on the south line of said tract; thence North 89°23′41" West 14.00 feet to the Point of Beginning.

REGISTERED PROFESSIONAL LAND SURVEYOR

OREGON
JULY 14, 19/A
JACK R. BURRELL
1630

RENEWAL DATE 12 31 90

November 18, 1999 EXHIBIT "A" CITIZENS BANK TRACT (99-90-C) JRB:ls File: nm\legal\99-90c citizens tract

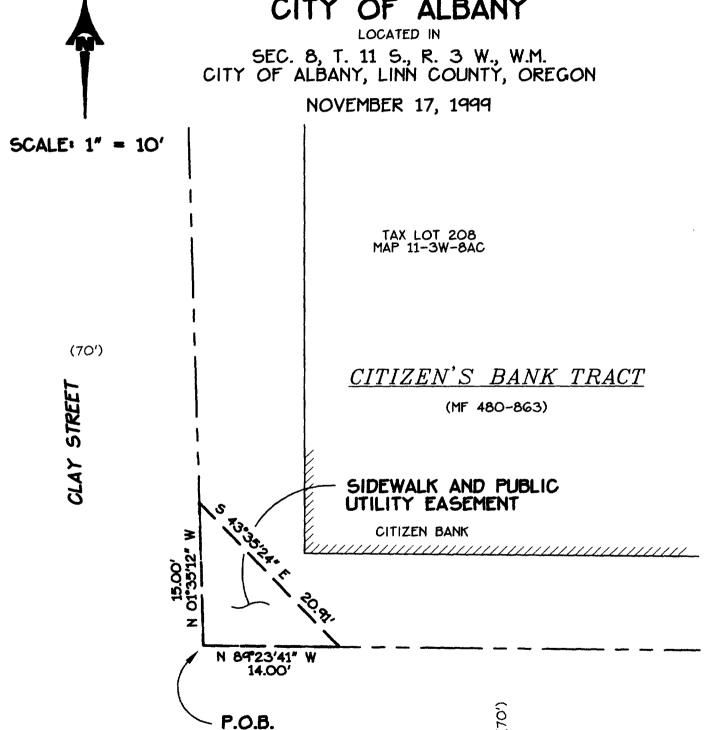
3of4

EXHIBIT "B"

SIDEWALK + PUBLIC UTILITY EASEMENT

FOR

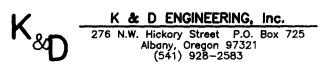
CITY OF ALBANY



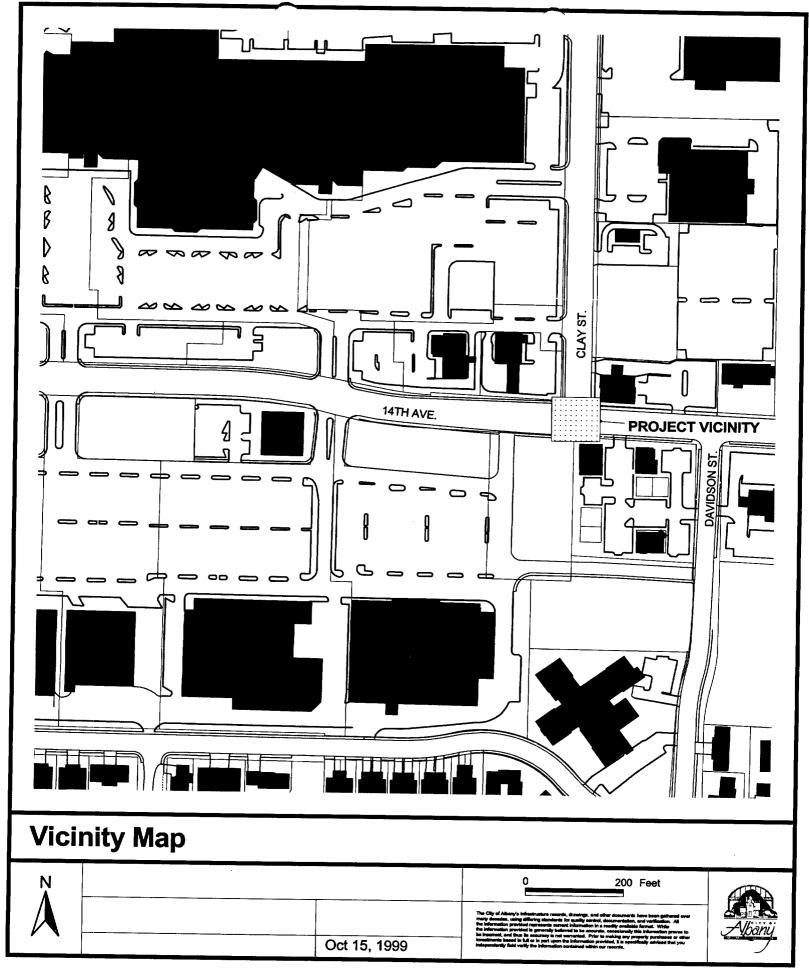
SW CORNER OF CITIZEN'S BANK TRACT PER MF 480-863

14th AVENUE

4of4



Date: 11/17/1999 Time: 15:37 View: PLOT Scale: 1=10 File: Dwg\99-90-C\9990-ex1.dwg (cpu#21 (meh)) VOL 1094 PAGE 645



. . . .

STATE OF OREGON County of Linn

I hereby certify that the attached was received and duly recorded by me in Linn Caunty records.

SIEVE DRUCKENMILLER

Linn County Clerk MF

мг 1094

Deputy PAGE 641

-25 Mar 10 3 25 PN '00

Resolution No. 4235

Recorded Document Recorder File No. 3566