RESOLUTION NO. 4313

A RESOLUTION ACCEPTING THE FOLLOWING EASEMENT FOR PUBLIC UTILITIES:

Grantor

<u>Purpose</u>

Larles Mayor

Melvin A. Yeager

A permanent public utility easement more particularly described in the attached legal description labeled "EXHIBIT A", shown in the attached map labeled "EXHIBIT B", and located in the attached vicinity map.

NOW, THEREFORE, BE IT RESOLVED by the Albany City Council that it does hereby accept this public utility easement.

DATED THIS 26TH DAY OF JULY 2000.

ATTEST:

City Recorder

VOL 1120 PAGE 599

EASEMENT FOR PUBLIC UTILITIES

THIS AGREEMENT, made and entered into this _	3 80	day of	JULY	2000 by	and between
Melvin A. Yeager, herein called Grantor, and the		-		_	
"City."			•		

WITNESSETH:

That for and in consideration of the total compensation to be paid by the City, the Grantor has this day bargained and sold and by these presents does bargain, sell, convey, and transfer unto the City of Albany, easement and right-of-way, including the right to enter upon the real property hereinafter described, and to maintain and repair public utilities for the purpose of conveying public utilities services over, across, through, and under the lands hereinafter described, together with the right to excavate and refill ditches and/or trenches for the location of the said public utilities and the further right to remove trees, bushes, under-growth, and other obstructions interfering with the location and maintenance of the said public utilities.

This agreement is subject to the following terms and conditions:

- 1. The right-of-way hereby granted consists of:
 - See attached legal description "EXHIBIT A" and attached map "EXHIBIT B".
- 2. The permanent easement described herein grants to the City, and to its successors, assigns, authorized agents, or contractors, the perpetual right to enter upon said easement at any time that it may see fit, for construction, maintenance, evaluation and/or repair purposes.
- 3. The easement granted is in consideration of \$1.00, receipt of which is acknowledged by the Grantor, and in further consideration of the public improvements to be placed upon said property and the benefits Grantor may obtain therefrom.
- 4. The Grantor does hereby covenant with the City that they are lawfully seized and possessed of the real property above described and that they have a good and lawful right to convey it or any part thereof and that they will forever warrant and defend the title thereto against the lawful claims of all persons whomsoever.
- 5. Upon performing any maintenance, the City shall return the site to original or better condition.
- 6. No permanent structure shall be constructed by Grantor on this easement.

IN WITNESS WHEREOF, the Grantor has hereunto fixed his hand and seal the day and year above written.

GRANTOR:	CITY OF ALBANY:
	STATE OF OREGON)
Add = 01 ==	County of Linn) ss.
Mehin a page	City of Albany)
Melvin A. Yeager	Ken Thompson Acting I, Steve Bryant as City Manager of the City of Alban
STATE OF OREGON)	Oregon, pursuant to Resolution Number $\frac{43/3}{}$, or
County of Linn) ss.	hereby accept on behalf of the City of Albany, the above
City of Albany)	instrument pursuant to the terms thereof this
The foregoing instrument was acknowledged before me this 3/2 day of	Hen Thompson City Manager Acting City Manager
Edua Jamaaw Notary Public for Otegon My Commission Expires: 24. 24, 2004	Setty Long well
\$	City Recorder Clefk
OFFICIAL SEAL EDNA CAMPAU NOTARY PUBLIC-OREGON COMMISSION NO. 331988 MY COMMISSION EXPIRES FEB. 24, 2004	

VOI 1120 PAGE 601

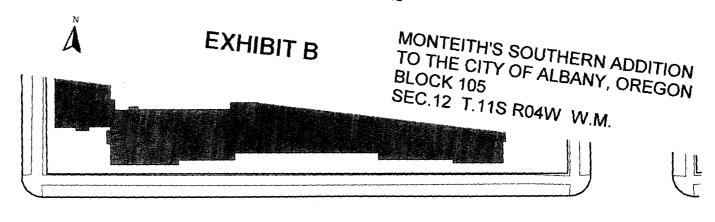
EXHIBIT A

Description of a permanent Public Utility Easement

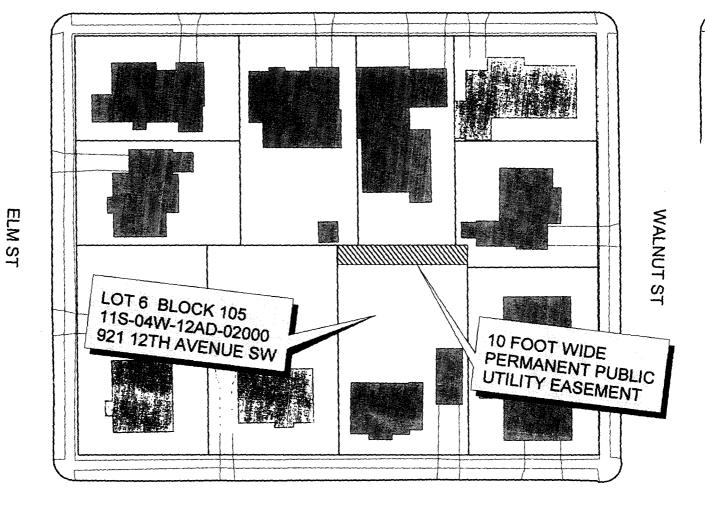
A 10.0 foot wide permanent public utility easement across that property conveyed to Melvin A. Yeager, described in Volume 1058, Page 605, Linn County Microfilm Deed Records, said easement being parallel, adjacent and south of the line described below and as shown on the attached map labeled "EXHIBIT A".

Beginning at the northwest corner of Lot 6, Block 105 of Monteith's Southern Addition to the City of Albany, Section 12, T.11S., R.4W., Willamette Meridian, Linn County, Oregon; thence easterly, parallel with the northern boundary line of said block, a distance of 66.66 feet, and there terminating.

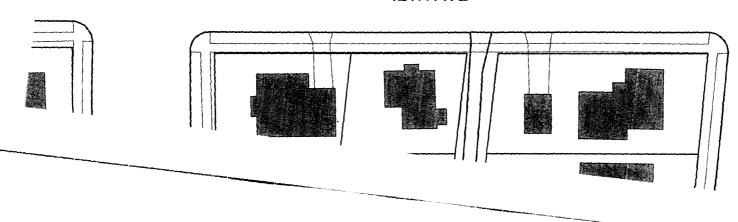
Containing 0.0153 acres of land, more or less.



11TH AVE



12TH AVE



Vicinity Map Yeager Public Utility Easement LOCATION OF PUBLIC UTILITY EASEMENT 11TH AVE ELM S 12TH AVE.

Resolution No. 4313

Recorded Document Recorder File No. 3653