A RESOLUTION ACCEPTING THE FOLLOWING EASEMENT FOR PUBLIC UTILITIES:

Grantor

Purpose

Michael K. and Penny R. Nading

A permanent 5-foot wide permanent public utility easement described in attached EXHIBIT A and as EXHIBIT shown in attached Β.

NOW, THEREFORE, BE IT RESOLVED by the Albany City Council that it does hereby accept this public utility easement.

DATED THIS 28TH DAY OF MARCH 2001.

Charless Mayor

ATTEST:

Ken I City Recorder

VOL 1169 PAGE 875

EASEMENT FOR PUBLIC UTILITIES

1:Jth _ day of <u>Marc</u> THIS AGREEMENT, made and entered into this , 2001, by and between MICHAEL K. AND PENNY R. NADING, herein called Grantor, and the CITY OF ALBANY, a Municipal Corporation, herein called "City."

WITNESSETH:

That for and in consideration of the total compensation to be paid by the City, the Grantor has this day bargained and sold and by these presents does bargain, sell, convey, and transfer unto the City of Albany, easement and right-of-way, including the right to enter upon the real property hereinafter described, and to maintain and repair public utilities for the purpose of conveying public utilities services over, across, through, and under the lands hereinafter described, together with the right to excavate and refill ditches and/or trenches for the location of the said public utilities and the further right to remove trees, bushes, under-growth, and other obstructions interfering with the location and maintenance of the said public utilities.

This agreement is subject to the following terms and conditions:

1. The right-of-way hereby granted consists of:

A 5.0 foot wide permanent public utility easement as shown on attached EXHIBIT B and described in attached EXHIBIT A.

- 2. The permanent easement described herein grants to the City, and to its successors, assigns, authorized agents, or contractors, the perpetual right to enter upon said easement at any time that it may see fit, for construction, maintenance, evaluation and/or repair purposes.
- 3. The easement granted is in consideration of \$1.00, receipt of which is acknowledged by the Grantor, and in further consideration of the public improvements to be placed upon said property and the benefits Grantor may obtain therefrom.
- 4. The Grantor does hereby covenant with the City that they are lawfully seized and possessed of the real property above described and that they have a good and lawful right to convey it or any part thereof and that they will forever warrant and defend the title thereto against the lawful claims of all persons whomsoever.
- 5. Upon performing any maintenance, the City shall return the site to original or better condition.
- 6. No permanent structure shall be constructed by Grantor on this easement.

IN WITNESS WHEREOF, the Grantor has hereunto fixed his hand and seal the day and year above written.

Return to: City of Albany - Recorder P.O. Box 490, Albany, OR 97321

G:\Legal\Easement\Nading.jfd.doc

Severale Getween to.

VOL 1169 PAGE 876

GRANTORS:

Nichael K Mudiny

MICHAEL K. NADING

STATE OF OREGON)	
County of Linn)	ss.
City of Albany)	

The foregoing instrument was acknowledged before me this $\underline{/475}$ day of \underline{March} , 2001 Michael K.

Nading as his voluntary act and deed OFFICIAL SEAL EDNA CAMPAU NOTARY PUBLIC-OREGON COMMISSION NO. 331988 MY COMMISSION EXPIRES FEB. 24, 2004 Δ Notary Public for Oregon 2004 My Commission Expires

CITY OF ALBANY:

STATE OF OREGON)
County of Linn) ss.
City of Albany)

ASSISTANT CITY MANAGER

ATTEST:

annul CITY CLEARK

STATE OF OREGON)County of Linn) ss.City of Albany)

The foregoing instrument was acknowledged before me this 14th day of March, 2001 by Penny R. Nading as her voluntary act and deed

OFFICIAL SEAL EDNA CAMPAU NOTARY PUBLIC-OREGON COMMISSION NO. 331988 MY COMMISSION EXPIRES FEB. 24, 2004 200 btary Public for Oregon My Commission Expires

\\GENESYS\Engineering\Legal\Easement\Nading.jfd.doc

VOL 1169 PAGE 877

EXHIBIT A

A 5.0 foot wide permanent public utility easement across that property conveyed **to** Michael K. AND Penny R. Nading, described in Volume 593, Page 859, Linn County Microfilm Deed Records, said easement being Southern 5 feet as shown on the attached map labeled "EXHIBIT B".

Lot 1, Block 1 of City View Addition to the City of Albany, Section 12, T.11S., R.4W., Willamette Meridian, Linn County, Oregon.

Containing 0.00596 acres of land, more or less.

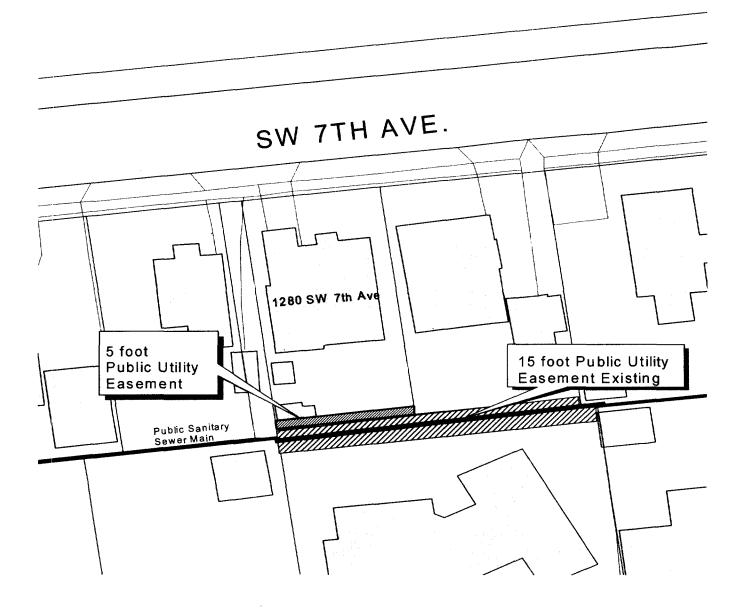
G:\Legal\Easement\Nading.jfd.doc



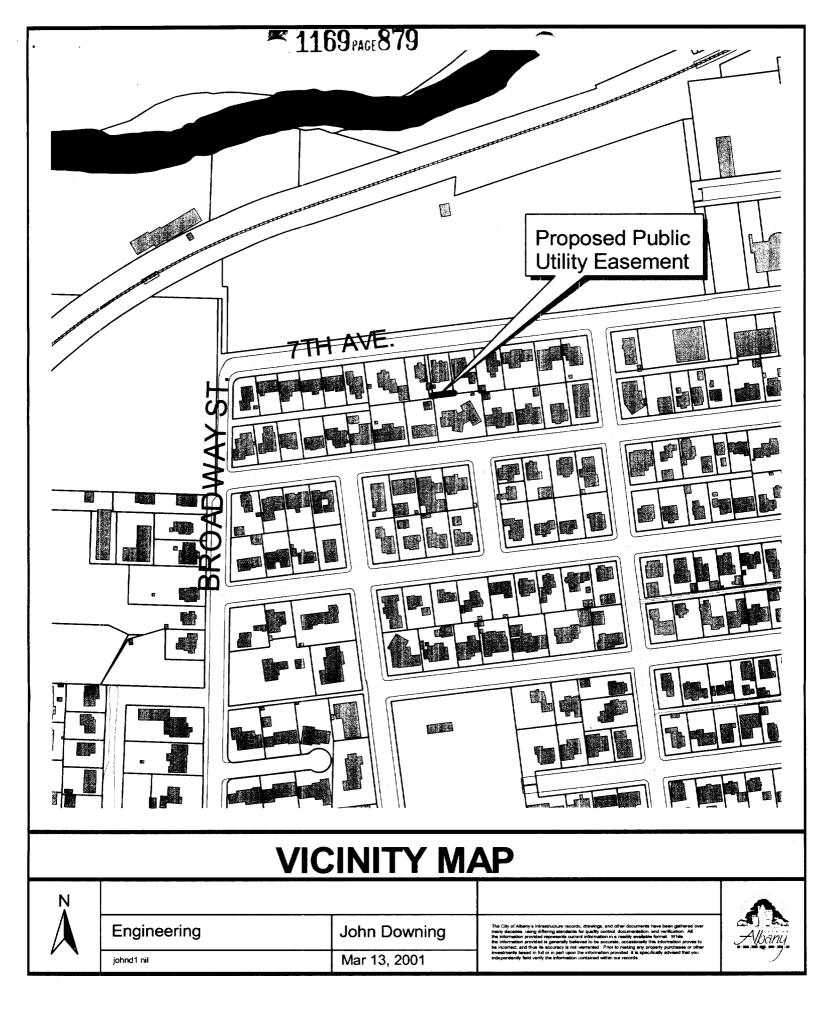
EXHIBIT B

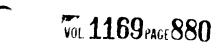
NADING PUBLIC UTILITY EASEMENT

LOT 1, BLOCK 1 OF CITY VIEW ADDITION SECT. 12, T. 11S., R.4W., WILLAMETTE MERIDIAN, LINN COUNTY, OREGON.



G:\Legal\Easement\Nading.jfd.doc





• • • •

46 STATE OF OREGON County of Linn 2 \$20 I hereby certify that the attached was received and duly recorded by me in Linn County records, ~4L 2001 APR 11 P 2:33 ٥___ STEVE DRUCKENMILLER Linn County Clerk mf_1169 By R. Deputy PAGE 875

Resolution No. 4403

Recorded Document Recorder File No. 3782