RESOLUTION NO. 4504

### A RESOLUTION ACCEPTING THE FOLLOWING EASEMENT:

Grantor

**Purpose** 

Robert F. Wendt Debra Lea Wendt A permanent Easement described in attached EXHIBIT A and as shown in attached EXHIBIT B.

NOW, THEREFORE, BE IT RESOLVED by the Albany City Council that it does hereby accept this easement.

DATED THIS 10TH DAY OF OCTOBER, 2001.

ATTEST:

# Return to: City of Albany - Recorder P.O. Dox 450, Albany, OR 97321

### 2' x 2' UTILITY EASEMENT S-012E

KNOW ALL MEN BY THESE PRESENTS, that Robert F. and Debra Lea Wendt, husband and wife, hereinafter referred to as the Grantor, does grant to the City of Albany for utility purposes situated in Linn County, State of Oregon, described as follows:

A tract of land as described in the attached description and as shown on Attached EXHIBIT A.

and covenants that the Grantor is the owner of the above described real property free of all encumbrances save and except reservations in patents and easements or record, and will warrant and defend the same against all persons who may lawfully claim the same.

The easement granted herein is in consideration of the public improvements to be placed upon said property and the benefits grantors may obtain there from. Nothing herein shall reduce or limit grantors obligation to pay any costs or assessments, which may result from the improvements.

IN WITNESS WEREOF, the Grantors have hereunto affixed their signatures this day of August , 2001.

my	2 M	Dela Lea Wend
ROBERT F. WEI	NDT	DEBRA LEA WENDT
STATE OF OREGON	)	STATE OF OREGON )
County of Linn City of Albany	)	STATE OF OREGON ) City of Albany )

**GRANTOR:** 

The foregoing instrument was acknowledged Before me this 20<sup>15</sup>-day of August.

2001 by his voluntary act and deed.

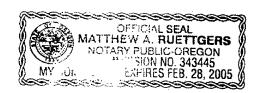
The foregoing instrument was acknowledged Before me this 20<sup>th</sup> day of August, 2001 by his voluntary act and deed.

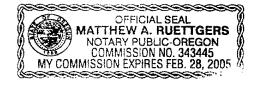
Notary Public for Oregon
My Commission Expires: 2-28-05

**GRANTOR:** 

Notary Public for Oregon

My Commission Expires: 2-28-05





### S-012E

CIT	V	OF	A T	$\mathbf{D}$	INY
	1	VF.	AL	$_{I}\mathbf{D}P$	LIN I

STATE OF OREGON )
County of Linn )
City of Albany )
I, Steve Bryant as City Manager of the
City of Albany, Oregon, pursuant to Resolution Number 4504, do hereby accept on
Number 4504 , do hereby accept on
Behalf of the City of Albany, the above
Instrument pursuant to the terms thereof this
Instrument pursuant to the terms thereof this
<u> 2001</u> .

o to the second second

ATTEST

Sity Recorder Clerk

### 2' X 2' UTILITY EASEMENT S-012E

A 2' X 2' utility easement located on that certain tract of land described in Vol 666 Page 685 of Linn County Deed of Records, described as follows:

Commencing at the northeast corner of said tract, thence Westerly along its North line a distance of 15 feet to a point; thence Southerly, parallel to the East line of said tract a distance of 3 feet to the **True Point of Beginning**; thence continuing Southerly, parallel to said East line a distance of 2 feet to a point; thence Westerly parallel to said North line a distance of 2 feet to a point; thence Northerly, parallel to said East line a distance of 2 feet to a point; thence Easterly, parallel to said North line a distance of 2 feet to the **True Point of Beginning**, All lying in the SE ¼ of Section 17, Township 11 South, Range 03 West, Willamette Meridian, Linn County, Oregon and containing 4 square feet, more or less.

For reference purposes, this tract of land can be seen on tax assessors map 113W17D tax lot 1300, and on the attached exhibit 'A'.

REGISTERED PROFESSIONAL LAND SURVEYOR

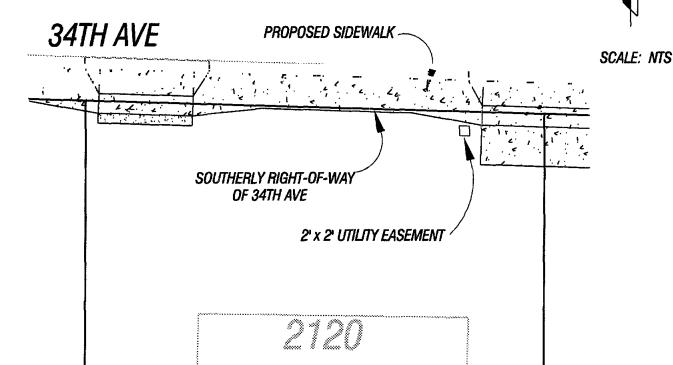
OREGON SEPTEMBER 23, 1977 LEONARD L. SMITH

RENEWAL 6/30/2002

## EXHIBIT 'A' S-012E

VOL 1226 PAGE 708

# STREET ADDRESS 2120 TAX MAP 113W17D TAX LOT 1300





OREGON SEPTEMBER 23, 1977

RENEWAL 6/30/2002

EONARD L. SMIT

# PacWest

Engineering

1530 NINTH AVE. SE ALBANY, OR. 97321 TEL 1-888-926-7634 FAX 541-926-7539

Client:

CITY OF ALBANY

Drawn: Field:
J.BLAINE D.BECKER
Calc'd: Checked:
J.BLAINE L.SMITH

Project:

99-051

Drawing No.: ROWTAKES/BASE

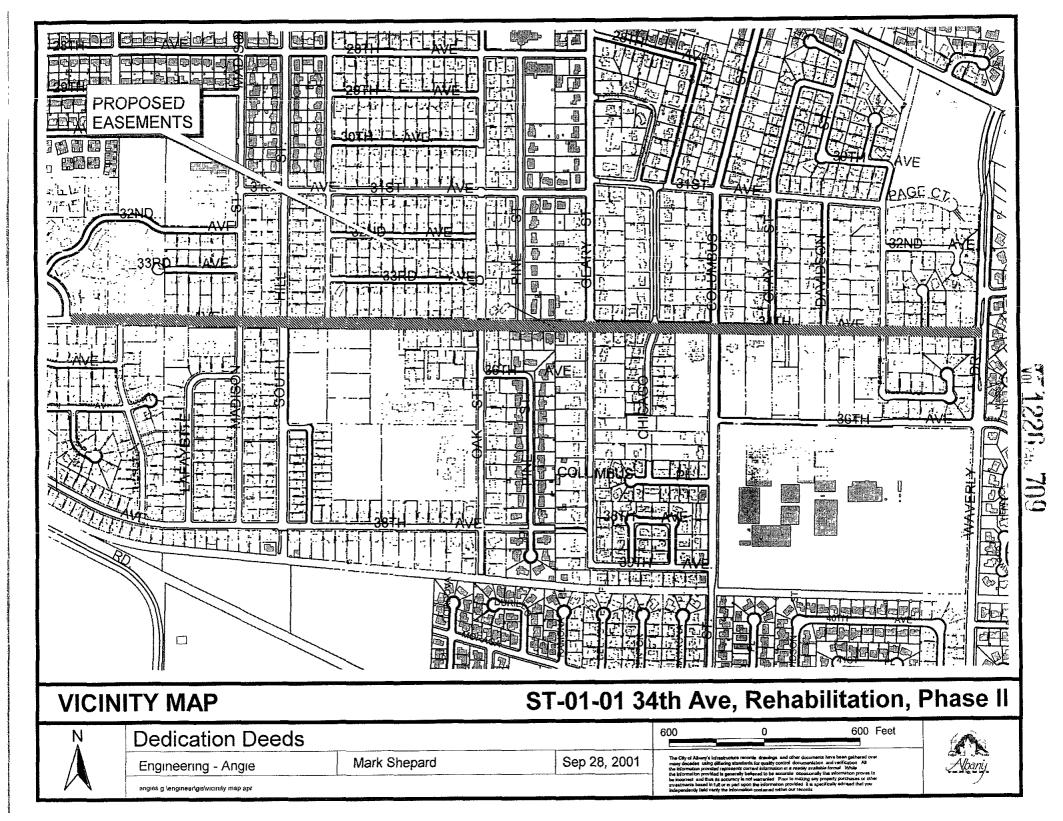
Date:

02-22-01

Scale:

NTS

*Page Of* 2 2



# Resolution No. 4504

# Recorded Document Recorder File 3929