## RESOLUTION NO. 4507

### A RESOLUTION ACCEPTING THE FOLLOWING EASEMENT:

Grantor

**Purpose** 

Robert F. Wendt Debra Lea Wendt A permanent Easement described in attached EXHIBIT A and as shown in attached EXHIBIT B.

NOW, THEREFORE, BE IT RESOLVED by the Albany City Council that it does hereby accept this easement.

DATED THIS 10TH DAY OF OCTOBER, 2001.

ATTEST:

Document2

OFFICIAL SEAL MATTHEW A. RUETT

# Return to: City of Albany - Recorder P.O. Box 450, Albany, OR 97321

# SIDEWALK & UTILITY EASEMENT S-012

KNOW ALL MEN BY THESE PRESENTS, that <u>Robert F. and Debra Lea</u> Wendt, husband and wife, hereinafter referred to as the Grantor, does grant to the City of Albany for sidewalk and utility purposes, situated in Linn County, State of Oregon, described as follows:

A tract of land as described in the attached description and as shown on Attached EXHIBIT A.

and covenants that the Grantor is the owner of the above described real property free of all encumbrances save and except reservations in patents and easements or record, and will warrant and defend the same against all persons who may lawfully claim the same.

The easement granted herein is in consideration of agreements made in the letter dated August 16<sup>th</sup> 2001 to the Grantor, the same being the attached EXHIBIT C, receipt of which is acknowledged by the Grantor, and in further consideration of the public improvements to be placed upon said property and the benefits grantors may obtain there from. Nothing herein shall reduce or limit grantors obligation to pay any costs or assessments, which may result from the improvements.

IN WITNESS WEREOF, the Grantors have hereunto affixed their signatures this day of August , 2001.

GRANTOR:	GRANTOR:			
ROBERT F. WENDT	Debra Lea Wends DEBRA LEA WENDT			
STATE OF OREGON ) County of Linn ) City of Albany )	STATE OF OREGON ) STATE OF OREGON ) City of Albany )			
The foregoing instrument was acknowledged Before me this 20 <sup>th</sup> -day of August	The foregoing instrument was acknowledged Before me this 20 <sup>12</sup> day of August, 2001 by his voluntary act and deed.			
Notary Public for Oregon My Commission Expires: 2-28-05	Motary Public for Oregon My Commission Expires: 2-28-05			

## S-012

<b>CITY</b>	OF	AL	$\mathbf{B}$	$\mathbf{A}$	$\mathbf{V}$

STATE OF OREGON ) County of Linn ) City of Albany )
I, Steve Bryant as City Manager of the City of Albany, Oregon, pursuant to Resolution Number 4507, do hereby accept on Behalf of the City of Albany, the above Instrument pursuant to the terms thereof this Day of October,
Sto By S City Manager

Margarit Jauguell Sity Recorder Clerk

#### DEDICATION DEED TO THE CITY OF ALBANY S-012

A portion of that certain tract of land described in Vol 666 Page 685 of Linn County Deed of Records, described as follows:

Beginning at the Northeast corner of said tract, thence Southerly along its East line a distance of 3 feet to a point; thence Westerly, parallel to the Southerly right of way of 34<sup>th</sup> Avenue a distance of 25 feet to a point; thence Northerly, parallel to said East line a distance of 2 feet to a point; thence Westerly, parallel to said Southerly right of way a distance of 33 feet to a point; thence Southerly, parallel to said East line a distance of 2 feet to a point; thence Westerly, parallel to said right of way to a point lying on the West line of said tract, said point being 3 feet from its Northwest corner; thence Northerly along said West line a distance of 3 feet to the Northwest corner of said tract; thence Easterly along said Southerly right of way to the point of beginning, All lying in the SE ½ of Section 17, Township 11 South, Range 03 West, Willamette Meridian, Linn County, Oregon and containing 211 square feet, more or less.

For reference purposes, this tract of land can be seen on tax assessors map 113W17D tax lot 1300, and on the attached exhibit 'A'.

REGISTERED PROFESSIONAL LAND SURVEYOR

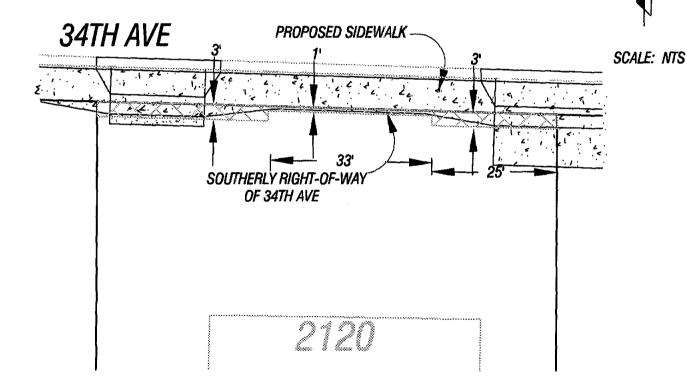
OREGON SEPTEMBER 23, 1977 LEONARD L. SMITH

RENEWAL 6/30/2002

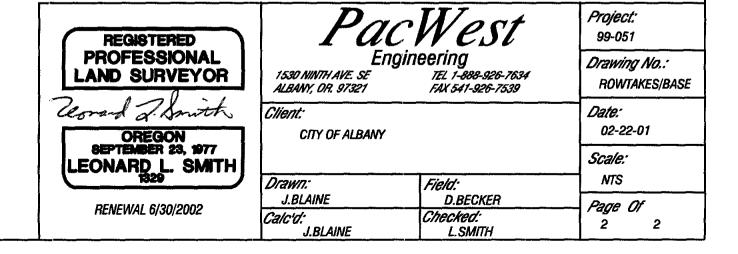
VOL 1226 PAGE 696

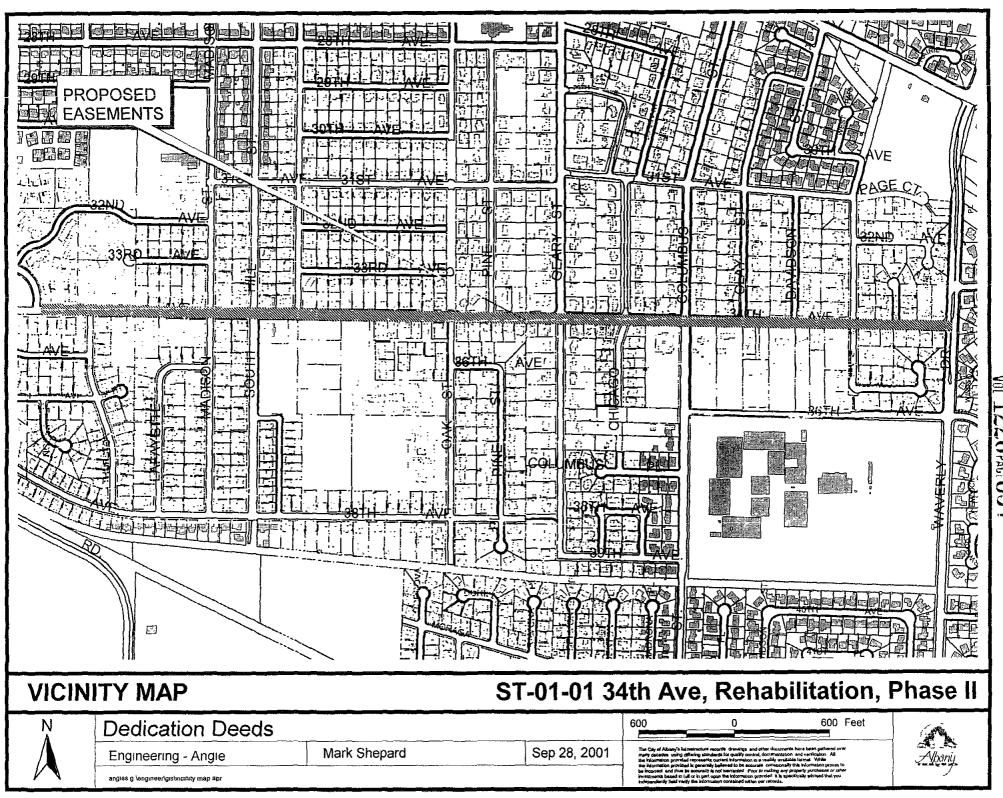
EXHIBIT 'A' S-012

## STREET ADDRESS 2120 TAX MAP 113W17D TAX LOT 1300









STATE OF OREGON County of Linn

1226

693 PA GE\_

46

2001 OCT 22 P 1: 57

## Resolution No. 4507

## Recorded Document Recorder File 3927