RESOLUTION NO. 4509

A RESOLUTION ACCEPTING THE FOLLOWING DEDICATION DEED:

<u>Grantor</u>

Purpose

Frank Susnik Jewell Susnik

A permanent Dedication Deed described in attached EXHIBIT A and as shown in attached EXHIBIT B.

NOW, THEREFORE, BE IT RESOLVED by the Albany City Council that it does hereby accept this easement.

DATED THIS 10TH DAY OF OCTOBER, 2001.

June althe Mayor ran

ATTEST:

Facuguell

VOL 1226 PAGE 586

DEDICATION DEED

KNOW ALL MEN BY THESE PRESENT, that Frank and Jewell Susnik, husband and wife, hereinafter referred to as the Grantor, does dedicate to the City of Albany, for street and utility right-of-way purposes property situated in Linn County, State of Oregon, described as follows:

A tract of land as described in the attached description and as shown on attached EXHIBIT A.

Grantor covenants that the Grantor is the owner of the above described real property and will warrant and defend the same against all persons who may lawfully claim the same.

The deed granted herein is in consideration of \$1.00, receipt of which is acknowledged by the Grantor, and in further consideration of the public improvements to be placed upon said property and the benefits Grantors may obtain therefrom.

IN WITNESS WHEREOF, the Grantors have hereunto affixed their signatures this day of <u>August</u>, 2001.

GRANTOR:

FRANK SUSNIK

GRANTOR:

JEWELL SUSNIK


)

)

)

STATE OF OREGON County of Linn City of Albany

NOTARY PUBLIC FOR OREGON My Commission Expires: <u>メムターごろ</u>



Return to: City of Abany - Recorder P.O. Box 490, Albany, OR 97321 STATE OF OREGON County of Linn City of Albany

The foregoing instrument was acknowledged before me this 1/7 day of 4/12/12, 2001, by his voluntary act and deed.

TARY PUBLIC FOR

My Commission Expires: <u>4-2-05</u>



VOL 1226 PAGE 587

CITY OF ALBANY

STATE OF OREGON County of Linn City of Albany

I, <u>Steve Bryant</u> as City Manager of the City of Albany, Oregon, pursuant to Resolution Number <u>4509</u>, do hereby accept on Behalf of the City of Albany, the above Instrument pursuant to the terms thereof this <u>11</u> day of October , 2001.

City Manager

ATTEST: der Clerk

)

)

)

DEDICATION DEED TO THE CITY OF ALBANY

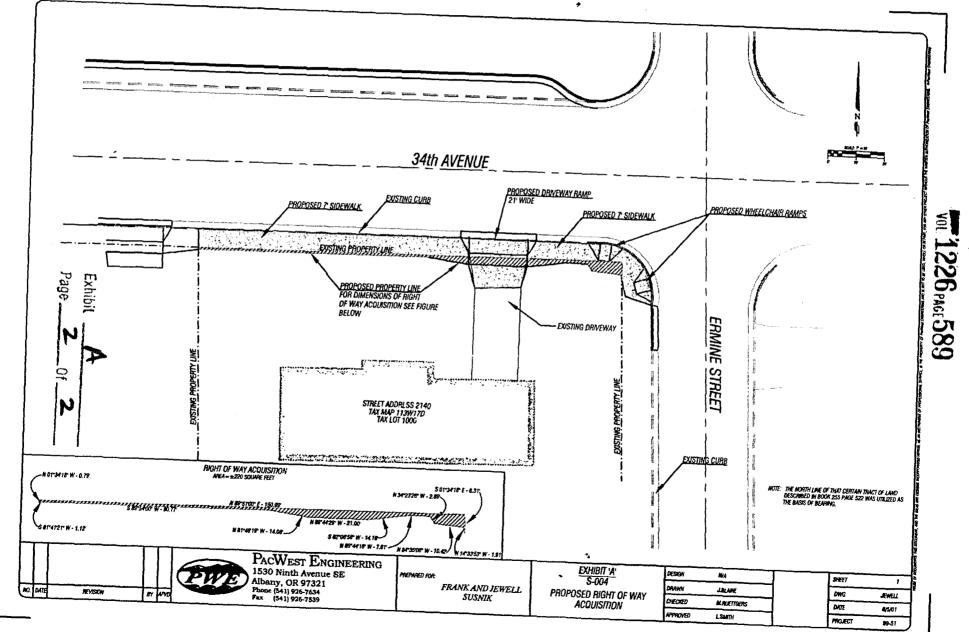
S-004

A portion of that certain tract of land described in Book 255 Page 522 of Linn County Deed of Records, described as follows:

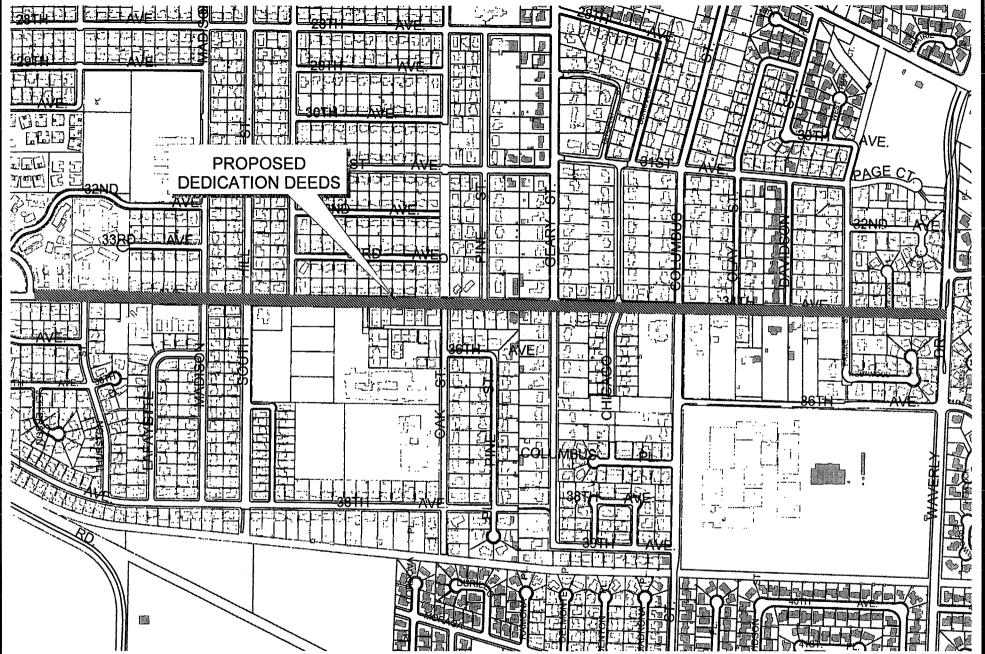
Beginning at the Northeast corner of said tract, thence along its East line South 01°34'18" East a distance of 6.31 feet to a point; thence North 14°33'53" West a distance of 1.91 feet to a point; thence North 84°35'06" West a distance of 10.42 feet to a point; thence North 34°23'26" West a distance of 2.89 feet to a point; thence North 89°44'16" West a distance of 7.81 feet to a point; thence South 82°08'58" West a distance of 14.16 feet to a point; thence North 89°44'29" West a distance of 21.00 feet to a point; thence North 81°48'19" West a distance of 14.08 feet to a point; thence South 89°54'00" West a distance of 80.77 feet to a point; thence South 81°41'21" West a distance of 1.12 feet more or less to a point lying on the West line of said tract; thence along said West line North 01°34'18" West a distance of 0.79 feet more or less to the Northwest corner of said tract; thence along its North line North 89°51'00" East a distance of 150.99 feet more or less to the point of beginning, All lying in the SE ¼ of Section 17, Township 11 South, Range 03 West, Willamette Meridian, Linn County, Oregon and containing 220 square feet, more or less.

For reference purposes, this tract of land can be seen on tax assessors map 113W17D tax lot 1000, and on the attached exhibit 'A'.

REGISTERED PROFESSIONAL LAND SURVEYOR
Leonard Smith
OREGON SEPTEMBER 23, 1977
1329
BEPTEMBER 23, 1977 LEONARD L. SMITH



. .



VICINITY MAP

ST-01-01 34th Ave, Rehabilitation, Phase II

0



Dedi	catior	Deed	S	
Engineering - Angie				

angles g:\engineer\gis\vicinity map.apr

Mark Shepard

Sep 28, 2001

600

The City of Albany's Infrastructure records, drawings, and other documents have been gathered ove many docades, using differing standards for quality control, documentation, and verification. All the biformation provided represents current information in a readily enable formal. While the information provided is generally balanced to be accurate, occasionally the information provided interface and the standard interfaces and the standard standard standard standards and standard standards and standard s



600 Feet

VOL 1226 PAGE 590

VOL 1226 PAGE 591

46 STATE OF OREGON County of Linn 2001 OCT 22 P 1: 57 I hereby certify that the attached was received and duly recorded by me in Linn County records. STEVE DRUCKENMILLER Linn County Clerk MF_1226 By _____, Deputy PAGE_586

Resolution No. 4509

Recorded Document Recorder File 3909