RESOLUTION NO. 4584

A RESOLUTION ACCEPTING THE FOLLOWING EASEMENT:

Grantor

Purpose

Robert Wiser Dorthy Wiser A permanent public utility easement described in attached EXHIBIT A and as shown in attached EXHIBIT B.

NOW, THEREFORE, BE IT RESOLVED by the Albany City Council that it does hereby accept this easement.

DATED THIS 9TH DAY OF JANUARY, 2002.

June Hally Mayor aran

ATTEST:

City Recorder

VOL 1255 PAGE 187

EASEMENT FOR PUBLIC UTILITIES

THIS AGREEMENT, made and entered into this 12^{+b} day of October, 2001, by and between Robert Wiser and Dorothy Wiser, herein called Grantors, and the CITY OF ALBANY, a Municipal Corporation, herein called "City."

WITNESSETH:

That the Grantor has this day granted unto the City of Albany, easement and right-of-way, including the right to enter upon the real property hereinafter described, and to maintain and repair public utilities for the purpose of conveying public utilities services over, across, through, and under the lands hereinafter described, together with the right to excavate and refill ditches and/or trenches for the location of the said public utilities and the further right to remove trees, bushes, under-growth, and other obstructions interfering with the location and maintenance of the said public utilities.

This agreement is subject to the following terms and conditions:

1. The right-of-way hereby granted consists of:

A 10.0-foot wide permanent public utility easement as shown on attached EXHIBIT B and described in attached EXHIBIT A.

- 2. In order that the work may be done in a timely and complete manner, we hereby agree to grant and allow a temporary right of entry for construction access to the City, its representatives and to the Contractor, for access to, upon and over our property for planning and construction of a sanitary sewer, service connection, and such appurtenances as are required to make the project complete. It is understood and agreed that this access agreement shall terminate on the date that such work has been satisfactorily completed and accepted by the City of Albany.
- 3. The permanent easement described herein grants to the City, and to its successors, assigns, authorized agents, or contractors, the perpetual right to enter upon said easement at any time that it may see fit, for construction, maintenance, evaluation and/or repair purposes.
- 4. The City agrees to replace the sanitary sewer service lateral <u>one time only</u>. The purpose of the replacement is to reduce infiltration to the public sanitary sewer system and protect the public health.
- 5. The Grantor does hereby covenant with the City that they are lawfully seized and possessed of the real property above described and that they have a good and lawful right to convey it or any part thereof and that they will forever warrant and defend the title thereto against the lawful claims of all persons whomsoever.
- 6. Upon performing any maintenance, the City shall return the site to original or better condition.
- 7. The Grantors and the City acknowledge that if a structure exists on the public utilities easement described herein either additional permanent structures or additions to the existing structure may not be constructed on the public utilities easement. If the existing structure is removed from the public utility easement, no permanent structure may be reconstructed in its place.

G:\Legal\Easement\Wiser.s17.doc

VOL 1255 PAGE 188

8. Should the City determine that maintenance, repair, or reconstruction of the utilities located under the structure requires the removal or alteration of said structure, the City may undertake such removal or alteration as may be needed. In such event, however, the City shall, upon completion of said maintenance, repair, or reconstruction, restore the structure at City expense to its original or better condition.

IN WITNESS WHEREOF, the Grantor has hereunto fixed his hand and seal the day and year above written.

GRANTORS:

1 Wise

The foregoing instrument was acknowledged before

Robert Wiser

STATE OF OREGON)County of Linn) ss.City of Albany)

me this <u>loth</u> day of <u>OC</u>.

Wiser as his voluntary act and deed.

STATE OF OREGON County of Linn City of Albany

)) ss.)

The foregoing instrument was acknowledged before me this <u>2</u>th day of <u>0</u>CHOUN, 2001, by **Dorothy Wiser** as his voluntary act and deed.

Notary Public for Oregon


My Commission Expires: NV. 19, 209

CITY OF ALBANY:

Notary Public for Oregon

My Commission Expires:

OFFICIAL SEAL CARMEN J OHLING NOTARY PUBLIC-OREGON COMMISSION NO. A340520 MY COMMISSION EXPIRES NOV 19,2004



STATE OF OREGON County of Linn City of Albany) ss.

____, 2001, by **Robert**


I, Steve Bryant as City Manager of the City of Albany, Oregon, pursuant to Resolution Number $\underline{4584}$, do hereby accept on behalf of the City of Albany, the above instrument pursuant to the terms thereof this 10° day of 40° MMMMM 2002.

	SO 6	3 T	
	Manager	OF JACK	
ATT	EST		
	Val Th	-002 #	
City	Recorder		

G:\Legal\Easement\Wiser.s17.doc

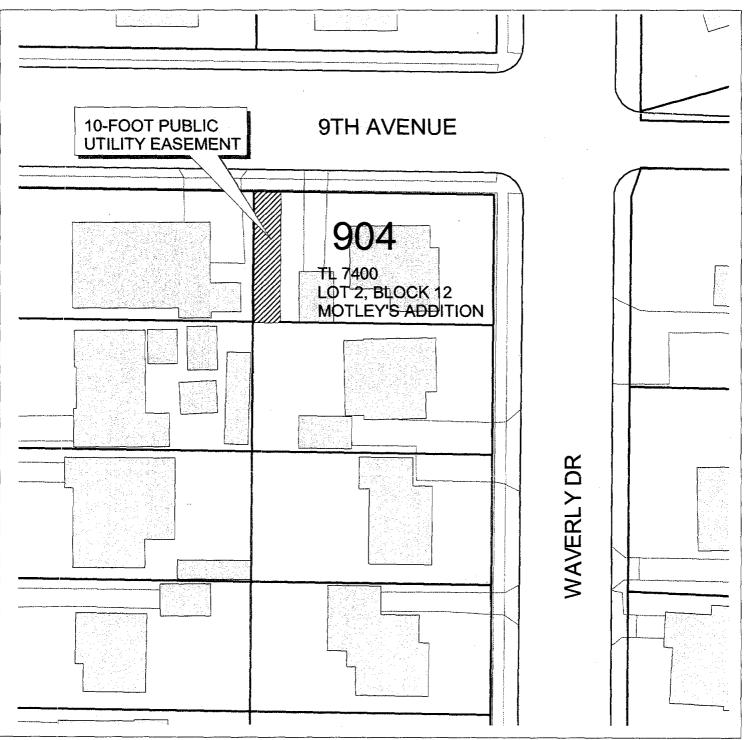


EXHIBIT B



WISER PUBLIC UTILITY EASEMENT

LOT 2, BLOCK 12 OF MOTLEY'S ADDITION SECTION T 11 S, R 3 W, WILLAMETTE MERIDIAN, LINN COUNTY, OREGON



			Tion 1255 Page 190	
			Proposed Easements	
		INITY M		
N	Waverly/Fulton/Pacific Perpe SS-01-07 Kelly Albers	Blog Engineering	WIDE PUBLIC UTILITY EASEMENT ock 12- Motley's Addition	Albanij
	angles J:AV_PROJ/SITE_MAP.APR	Sept. 4, 2001	dependently field vertig the information contained within our records.	

VOL 1255 PAGE 191

EXHIBIT A

PERMANENT UTILITY EASEMENT

A permanent public utility easement across that property conveyed to Robert Wiser and Dorothy Wiser, described in Volume 988, Page 299, Linn County Microfilm Deed Records, said easement being more particularly described as follows and as shown on the attached map labeled "EXHIBIT B".

The Western 10 feet of Lot 2, Block 12, Motley's Addition to the City of Albany, Section 8, T. 11S., R3W., Willamette Meridian, Linn County Oregon. A subdivision recorded in Linn County, Records in Book of Plats, Volume 8, pg. 28, on the 15th day of February, 1946.

Containing 0.0126 acres of land, more or less.

46 STATE OF OREGON County of Linn I hereby certify that the attached was received and duly recorded by me in Linn County records. 2002 JAN 16 P 1:471 STEVE DRUCKENMILLER 1255 Linn County Clerk MF 187 8v≥ Deputy PAGE.

G:\Legal\Easement\Wiser.s17.doc

Resolution No. 4584

Recorded Document Recorder File 4033