### RESOLUTION NO. 4800

A RESOLUTION DECLARING A NECESSITY THAT THE CITY ACQUIRE CERTAIN REAL PROPERTY LOCATED IN THE CITY OF ALBANY, LINN COUNTY, OREGON, FOR THE PURPOSE OF CREATING A MULTIMODAL TRANSPORTATION FACILITY.

WHEREAS, under and by virtue of the laws of the State of Oregon, the City of Albany is duly authorized and empowered to exercise the power of eminent domain to acquire interests in private property for public use; and

WHEREAS, the properties that are the subject of this resolution are necessary for the renovation and construction of a multimodal transportation facility.

NOW, THEREFORE, BE IT RESOLVED as follows:

Section 1: Based upon the above findings, which are incorporated herein by reference and hereby adopted, the City Council of the City of Albany does hereby find, declare, and determine that it is necessary to acquire the real property more particularly described in Attachments "A," "B," "C," and "D," attached hereto and incorporated herein in order to renovate and construct a multimodal transportation facility to serve the people of the City of Albany.

Section 2: The parcels of real property described herein are necessary for the renovation and construction of the multimodal transportation facility and it is in the public interest to acquire these properties for the creation of this facility. The multimodal transportation facility is necessary and in the public interest and is planned, designed, located, and will be constructed, in a manner that will be most compatible with the greatest public benefit and the least private injury or damage.

Section 3: The City of Albany and its attorneys and its representatives are hereby authorized to attempt to agree with the owners and all other persons in interest in the real properties described herein as Attachments "A," "B," "C," and "D," as to the compensation to be paid for the property and any remaining damage, if any, to the balance of any property owed but not acquired. In the event no satisfactory agreement can be reached, then the attorneys and representatives of the City of Albany are hereby directed and authorized to commence and prosecute to final determination such proceedings as may be necessary to acquire the property described above and that upon the filing of such proceedings, possession of the property and all interest therein may be taken immediately as such immediate possession is necessary and in the public interest.

<u>Section 4</u>: Upon the trial of any suit or action instituted to acquire the easement described above, or any settlement in lieu of trial, the attorneys and representatives for and on behalf of the City of Albany are hereby authorized to make such stipulation, agreement, settlement, or admission, as, in their judgment, may be in the best interest of the City of Albany.

Larber Affe Mayor

DATED AND EFFECTIVE THIS 26th DAY OF FEBRUARY 2003.

ATTEST:

City Recorder

Exhibit "A"

Page 1/2

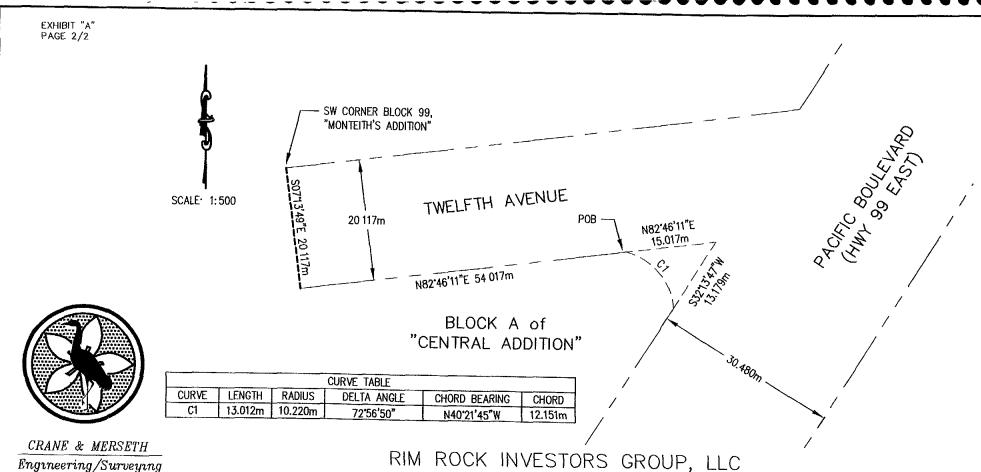
Rim Rock Investor's Group, Inc. 534 NW 2<sup>nd</sup> Street Corvallis, OR 97330 11 3W 7CB 00100

### RIM ROCK INVESTOR'S GROUP, INC. TO CITY OF ALBANY

A tract of land in a portion of Lot 2, Block "A", Central Addition, in the southwest ¼ of Section 7, T.11S., R.3W., Willamette Meridian, City of Albany, Linn County, Oregon, said tract being more particularly described as follows:

**BEGINNING** at a point on the north line of said Lot 2 (being the south right of way line of 12<sup>th</sup> Avenue), said point being S07°13'49"E 20.117 meters and N82°46'11"E 54.017 meters from a ½ inch iron rod marking the southwest corner of Block 99, "Monteith's Addition"; thence N82°46'11"E 15.017 meters to the northwesterly right of way line of Pacific Boulevard (Highway 99 East); thence S32°13'47"W along said right of way line 13.179 meters to the beginning of a 10.220 meter nontangent curve concave southwesterly; thence, leaving said northwesterly right of way line, and proceeding along the arc of said curve, which chord bears N40°21'45"W 12.151 meters, and which central angle subtends 72°56'50", 13.012 meters to the **POINT OF BEGINNING**.

Said tract of land contains 59.8 square meters, more or less.



6566 SE LAKE Rd., SUITE D MILWAUKIE, DREGON 97222

PH (503) 654-2005 FAX: (503) 654-2575

> PROJECT NO 154-026f JUNE 28, 2002

RIM ROCK INVESTORS GROUP, LLC 11 3W 7CB 00100

SW 1/4 SECTION 7, T 11 S, R 3 W, WILLAMETTE MERIDIAN CITY OF ALBANY, LINN COUNTY, OREGON

Attachment	R
/ (ttaoiniiciit	_

T7.8	T 1	11.	N.T	
File	HO	lder.	No.	

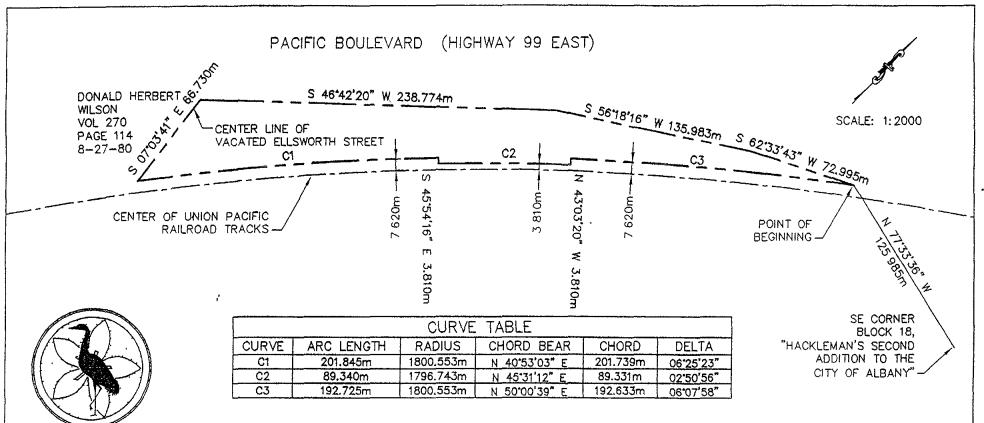
### EXHIBIT B

## Legal Description of Sale Parcel

A tract of land in the northwest ¼ of Section 7, T.11.S, R.3W., Willamette Meridian, City of Albany, Linn County, Oregon, said tract being more particularly described as follows:

**BEGINNING** at a point on the southeasterly right of way line of Pacific Boulevard (also knows has Highway 99 East), said point being N77°33'36"W 125.985 meters (413.231 feet) from a 5/8 inch iron rod marking the southeast corner of Block 18, "Hackleman's Second Addition To The City Of Albany"; thence S62°33'43"W along said southeasterly right of way line 72.995 meters (239.424 feet) to a point on the east line of Block 7, "Hackleman's 2nd Addition To The City Of Albany" that measures 50.292 meters (164.958 feet) from the northwest corner thereof; thence S56°18'16"W 135.983 meters (446.024 feet) to a point on the southerly extension of the east line of Block 71, "Eastern Addition" that measures 44.394 meters (145.612 feet) from the southeast corner thereof; thence S46°42'20"W 238.774 meters (783.179 feet) to the centerline of vacated Ellsworth Street; thence, leaving said Pacific Boulevard right of way line, S07°03'41"E along said centerline 66.730 meters (218.874 feet) to the beginning of a curve concave southeasterly of radius 1,800.553 meters (5,905.814 feet); thence, on said curve and parallel with and 7.620 meters (24.994 feet) northwesterly of the center of the Union Pacific Railroad Company tracks as existing in November, 2000, through a central angle of 06°25'23" (which chord bears N40°53'03"E 201.739 meters [661.704 feet]), an arc distance of 201.845 meters (662.052 feet) to a point; thence S45°54'16"E along a radial line 3.810 meters (12.497 feet) to a point lying a radial distance of 3.810 meters (12.497 feet) northwesterly of the center of the aforementioned railroad tracks, said point being on a curve concave southeasterly of radius 1,796.743 meters (5,893.317 feet); thence, on said curve and parallel with said tracks, a central angle of 02°50'56" (which chord bears N45°31'12"E 89.331 meters[293.006 feet]), an arc distance of 89.340 meters (293.035 feet) to a point; thence N43°03'20"W along a radial line 3.810 meters (12.497 feet) to a point lying a radial distance of 7.620 meters (24.994 feet) northwesterly of the center of said railroad tracks, said point be on a curve concave southeasterly of radius 1,800.553 meters (5.905.814 feet); thence on said curve and parallel with said tracks through a central angle of 06°07'58" (which chord bears N50°00'39"E 192.633 meters[631.836 feet]) an arc distance of 192.725 meters (632.138 feet) to the **POINT OF BEGINNING.** 

Said track of land contains 13,503.0 square meters (3.336 acres), more or less.



CRANE & MERSETH Engineering/Surveying

6566 SE LAKE Rd. SUITE D MILWAUKIE, OREGON 97222

PH<sup>-</sup> (503) 654-2005 FAX (503) 654-2575

PROJECT NO 154-026 AUGUST 30, 2001

# SANTA FE PACIFIC REALTY CORPORATION TO CITY OF ALBANY

NW 1/4 SECTION 7, T 11 S, R 3 W, WILLAMETTE MERIDIAN CITY OF ALBANY, LINN COUNTY, OREGON

541 967 6563 P.02

Attachment C

Ø3 12:15

· `.

FIRST AMER. TITLE

VIN CHUICHGE EUC WARRANTY DEED

### Grantor Office Offi
in the County of LINN and
Liens, assessments, rights of way and evation district. Reservation Page 114.
Grantee <u>lts</u> Heirs and Assigns forever.  Ls lawfully seized in fee simple of the above granted
d administrators, shall warrant and forever defend the granted is, except as above stated.  2 And day of CT , 19, 96 .  DONALD HERBERT WILSON (SEAL)  (SEAL)  day of
Notary Public for Oregon ly Commussion expires
STATE OF OREGON  County of

IN CONTROL OF WILMWATE "ALLEN

Voi (1832 PAGE 793

Page 4 Order No. 210695-L

#### "A" TIGIFICE

#### TRACT I:

The Southeast quarter of Block 98, MONTEITH'S SOUTHERN ADDITION TO THE CITY OF ALBANY, Line County, Oregon, the division lines to run parallel with the boundary lines of said block, as the same appears of record on the maps and plats of said city and addition now on the and of record in the office of the County Recorder of said Line County, Oregon, being the same premises conveyed to Standard Oil Company, lows, by J.W. Cusick, by deed dated May 2, 1891, and recorded May 8, 1891, in Line County, Oregon, in Deed Book 40, Page 468.

EXCEPT that portion deeded to the State of Oregon, by deed dated January 5, 1939 and recorded January 18, 1939, in Deed Book 149, Page 129.

#### TRACT II:

The Nonheast quarter of Block 98, MONTEITH'S SCUTHERN ADDITION TO THE CITY OF ALEIANY, Linn County, Oregon, as the same appears on the maps and plats of said addition to said city, now on the and of record in the office of the Recorder of Conveyances in and for said county and state.

EXCEPT that portion deeded to the State of Oregon, by deed dated January 5, 1939 and recorded January 18, 1939, in Deed Book 149, Page 129.

#### TRACT NI:

The West one-helf of Elsworth Street in the City of Albany, Linn County, Oregon, lying between the South line of Eleventh Street and the North line of Twelfth Street in MONTEITH'S SOUTHERN ADDITION TO THE CITY OF ALBANY, Linn County, Oregon, as vacated by Ordinance No. 2740, dated March 25, 1963.

EXCEPTING that portion lying within the Southern Pacific Company's right-of-way.

#### TRACT IV:

A parcel of land lying in Lot 7, Block 98, MONTEITH'S SOUTHERN ADDITION TO THE CITY OF ALBANY, Linn County, Oregon, situated in Section 7, Township 11 South, Range 3 West of the Willametre Meridian, the same parcel being described as follows:

Beginning at the Southeast corner of said Lot 7, Block 98; thence South 81° 03' West, along the Southerly line of said Lot 7, a distance of 58.55 feet; thence North 30° 24' East, a distance of 92.31 feet to a point on the Easterly line of said Lot 7; thence South 8° 58' East, along the Easterly line of said Lot 7, a distance of 71.38 feet to the point of beginning.

wilson

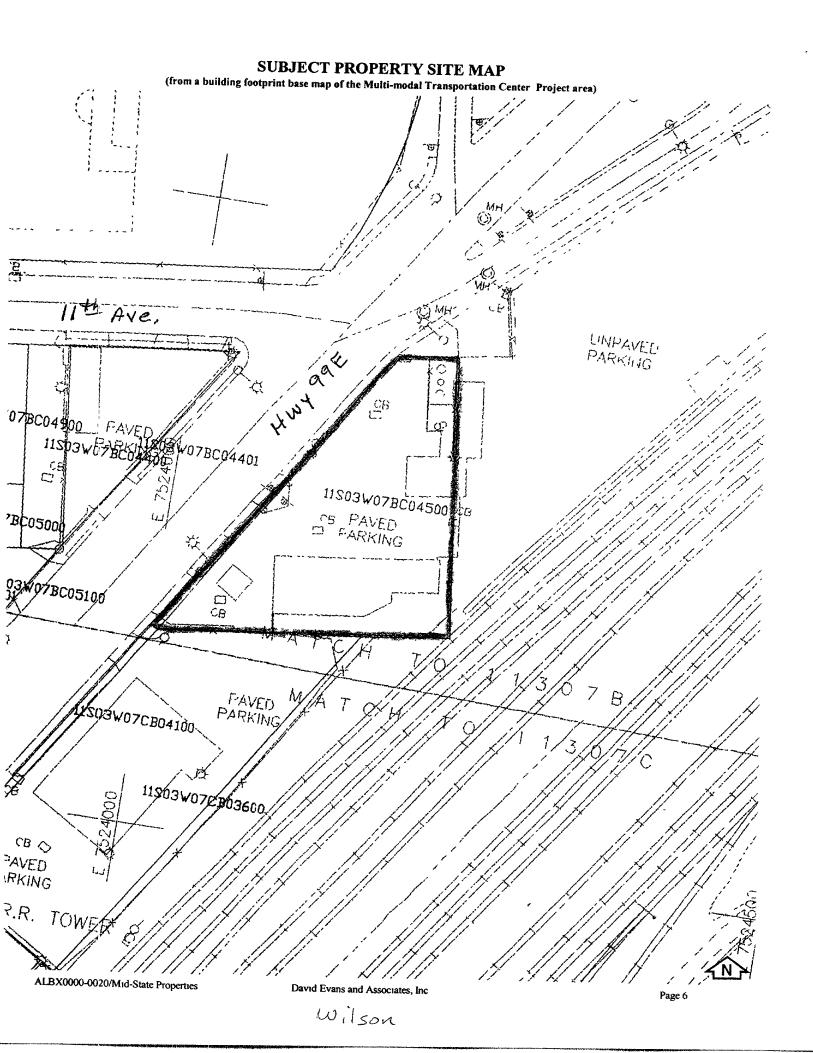
STATE OF OREGON County of Linn 型 Oct 23 || 18 AN '96

i hereby carries must the arrectives a received and duty records. So my to Lies Genery records.

STEVE DRUCKENMILLER Ling Genery Clark

832

200 Deputy PAGE 792



# 06 - 19 - 90

	CEL	1900 Junioria Carrier VOL 534 MG	Er300 """ eine biebeligent ban en bellichen ber ein
•	<del></del>	UTITATE-GREG YTKARRAW Qothare Japonium	RY PORM
	RUSSELL W. TRIPP	. Trustee.	trades typhus trades applications — which applicated as some constitutions of the ph
Š	conveys and warrants to . ROD!  IRIPR ITUSE dated J.	NEY W. TRIPP and MARTHA	S. TRIPP under the Rodney W.
K			ring described reel property free of encumbrance
}	except as specifically set forth h	herein situated in InFIR	
, , ,	See Exhibit "A"	attached hereto & made	a part hereof.
と異			
2 1 Ta			
	į	•	
:: 5			
3.3		HE SPACE HAMPICHINE CONTINUE RESCHIFTION OF CONTINUE RESCHIFTION OF	on statest fibe
ξ,	The said property is free from	encumbrances except those of	record
į			
3.7			
73	) The true consideration for the s	management is 1 DONE - 256-	re comply with the requirements of ORS 93 030
7.1		solution distribution	is continua mitte the technicalistics of CLC2 23 no.
( )		* * **********************************	
1 2	Daled the JA day of	D. 7" " 1889 "	· · · · ·
- 19 E	= = = = = = = = = = = = = = = = = = = =		ill w Dingo Dinter
_ 4 =	INID INDINUMENT WILL NOT ALLOW I		
_ vi 3	SCRIBED IN THIS INSTRUMENT IN VIOL	ATION OF APPLICABLE LAND	11
1 1 1 1 1 1 1 1 1 1 1 1 1 1 1 1 1 1 1	SCRIBED IN THIS INSTRUMENT IN VIOLE USE LAWS AND REGULATIONS BEFORE THIS INSTRUMENT THE PERSON ACQ PROPERTY SHOULD CHECK WITH THE	ATION OF APPLICABLE LAND RE SIGNING OR ACCEPTING DURING PEE TITLE TO THE HE APPROPRIATE CITY OF	
127 1	THIS INSTRUMENT WILL NOT ALLOW I SCRIBED IN THIS INSTRUMENT IN VIOL- USE LAWS AND REGULATIONS BEFOI THIS INSTRUMENT THE PERSON ACO PROPERTY SHOULD CHEEK WINN TH COUNTY PLANNING DEPARTMENT TO V	ATION OF APPLICABLE LAND RE SIGNING OR ACCEPTING UNITING PER SITE TO THE HE APPROPRIATE CITY OR JERRY APPROVED USES	
1	STATE OF OREGON. County of	d Linn	)45.
1	STATE OF OREGON, County of	of Linn	) 45. W. Tripp / Oct. 18,1989
1	STATE OF OREGON. County of	of Linn	W. Tripp / Oct. 18,1989
1	STATE OF OREGON, County of This faminument was acknown by Russell M. Tripp	of Linn	W. Tripp / Det 18, 1989
1	STATE OF OREGON, County of This Manigument was acknowled to Tripp	of Linn projected before me on Russell	Detro Williams
1	STATE OF OREGON, County of This Manigument was acknowled to Tripp	of Linn Russell	Detr Wilmel
1	STATE OF OREGON, County of This faminument was acknown by Russell M. Tripp	ofLinn owicded before me on Bussell Notary Pu My comm	Detra Wilmell
1	STATE OF OREGON, County of This faminument was acknow by Russell W. Tripp	ofLinn owicded before me on Bussell Notary Pu My comm	Detra Wilmers
1	STATE OF OREGON, County of This Manufacture of was acknow  (b) Russell M. Tripp  (b) County of  (SEAL)  WARRANTY DEER	of Linn  owicdfed before me on Russell  Notery Pu My comm	W. Tripp / Det. 18, 1989  Date: W. Seeld  Dictor Oregon  assion expires 5-30-23  STATE OF OREGON,
1	STATE OF OREGON, County of This finitument was acknow the Principal W. Tripp Puello (SEAL)	ol Linn  reledfed before me on Russell  Notery Pu My comm	M. Tripp / Det. 18.,1989  Out William 18.,1989  Out of Original State Original State Of Original State Or
H	STATE OF OREGON, County of This statement was maken  BO FRIESCH M. Tripp  FUE LLC  (SEAL)  OF OF OREGON, COUNTY OF TRIPP  Tripp  Tripp	of Linn  owicdfed before me on Russell  Notery Pu My comm	STATE OF OREGON,  County of  Coun
H	STATE OF OREGON, County of This standard was maked by Russell M. Tripp  FUELLO (SEAL)  OF OTHER WARRANTY DEER Tripp  Tripp  Tripp  About commoding solution in	of Linn  owicdfed before me on Russell  Notery Pu My comm	STATE OF OREGON,  Country of  I certify that the withen inserse ment was received for record on the
H	STATE OF OREGON, County of This finitument was acknown to the County of	of Linn  owicdfed before me on Russell  Notery Pu My comm	STATE OF OREGON,  County of  I certify that the within ireter  was received for record on the state of the st
H	STATE OF OREGON, County of This finitument was acknowledged to the County of This seed to the County of the County	of Linn  owicdfed before me on Russell  Notery Pu My comm	STATE OF OREGON,  County of  I certify that the within instrument was received for record on the condition book/reel/volume No.
1	STATE OF OREGON, County of This finitument was acknown to the County of	Of Linn Deviceded before me on Russell Notery Pu My comm	STATE OF OREGON,  County of  County of  Cartify that the within irreting the second on the second of the second on the second of the second on
H	STATE OF OREGON, County of This finitument was acknowledged to the County of This seed to the County of the County	Of Linn  pwicdfed before me on Russell  Notery Pu My comm  Charge  Charge	STATE OF OREGON,  County of  I certify that the withen instrument was received for record on the book/reel/volume No.  page or at tee/fite/instrument/microtillm/reception No.
H	STATE OF OREGON, County of This statement was acknow  BO FRIESCIA W. Tripp  FOR OF STATEMENT DEER  Tripp  Tripp  Tripp  Tripp  Rodney W. Tripp  P.O. Box 747  Albany, Or 97321	Od Linn  Devicted before me on Russell  Notery Pu My comm  Description  Chartes  Search Receives  Property of the company	W. Tripp / Det. 18,1989  Date: W. Serect  Diction to Original State OF OREGON,  STATE OF OREGON,
1	STATE OF OREGON, County of This standard was acknown to policy of the second with the second was acknown to policy of the second was acknown to the second was acknown acknown to the second to the second was acknown a	Od Linn  Devicted before me on Russell  Notery Pu My comm  Description  Chartes  Search Receives  Property of the company	STATE OF OREGON,  County of  I certify that the within instrument was received for record on it day of of clock. M., and records in book/reel/volume No.  Page or as tee/fite/instrument/microtilm/reception No.  Record of Deck of said county.
1	STATE OF OREGON, County of This finite received at law statement was maken  ED TRIBES 13 M. Tripp  PUELLO  SEAL)  OF OF ORE  WARRANTY DEER  Tripp  Tripp  Tripp  P.O. Box 747  Albany, Or 97321  Book advance to received at law statements and to the bridge of the statement of of t	Od Linn  Devicted before me on Russell  Notery Pu My comm  Description  Chartes  Search Receives  Property of the company	STATE OF OREGON,  County of  Lectity that the within ineit  ment was received for record on the book/reel/volume No.  Record of Dede of said county.  Wilness my hand and seal
1	STATE OF OREGON, County of This Maniferment was acknow  BP I Russell M. Tripp  (SEAL)  OF OT  WARRANTY DEER  Tripp  Tripp  Tripp  Tripp  Albany, Or 97321  Base advance to reported all for chance shall be read to the believing address  ROBERT PO. Box 747  PO. Box 747	Od Linn  Devicted before me on Russell  Notery Pu My comm  Description  Chartes  Search Receives  Property of the company	STATE OF OREGON,  County of  Lectily that the within instrument was received for record on the book/reel/volume No.  Record of Deede of said county.  Wilness my hand and seal
H	STATE OF OREGON, County of This finite received at law statement was maken  ED TRIBES 13 M. Tripp  PUELLO  SEAL)  OF OF ORE  WARRANTY DEER  Tripp  Tripp  Tripp  P.O. Box 747  Albany, Or 97321  Book advance to received at law statements and to the bridge of the statement of of t	Od Linn  Devicted before me on Russell  Notery Pu My comm  Description  Chartes  Search Receives  Property of the company	STATE OF OREGON,  County of Service How within irrait ment was received for record on the day of the service of

# 06 - 19 - 90

EXHIBIT "A"
LEGAL DESCRIPTION

va. 534 mg339

Beginning at the point of intersection of the Southerly line of MONTEITH'S ADDITION to the City of Albany with the Southeasterly line of Pacific Righway U.S. 99E; thence Southeasterly along said Southeasterly line, 260 feet; thence Southeasterly at right angles from last described course, 125 feet to a point in a line parallel from last described course, 125 feet to a point in a line parallel with and distant 15.0 feet horthwesterly, measured at right angles, with and distant 15.0 feet horthwesterly, measured at right angles, with and center line of that certain spur tract ending in said Southerly line of MONTEITH'S ADDITION; thence Northeasterly along said parallel line, 160 feet to a point in said Southerly line; thence Westerly along said Southerly line, 160 feet to the point of beginning, Linn County, Oregon.

EXCEPTING THEREFROM that portion of the above described property lying within the limits of public roads and highways.

FURTHER EXCEPTING: Deginning at an iron rod at the point of intersection of the Southerly line of MONTEITH'S SOUTHERN ADDITION to the City of Albany, with the Southeasterly line of Pacific Highway U.S. 99E (100 feet wide); thence South 30°24'00" West along said Southeasterly line, 256.92 feet to the true point of beginning of the parcel of land to be described; thence continuing South 30°24'00" West along said Southeasterly line, 3.08 feet; thence South 59°36'00" West along said Southeasterly line, 3.08 feet; thence South 59°36'00" West along said Southeasterly line, 3.08 feet; thence South 59°36'00" West along said southeasterly line, and distant 15 feet Northwesterly, measured at right angles, from the center line of that certain Track No. 2108 (known as the Drill Track) of the Southern Pacific Transportation Company; thence North 30°39'10" East along said parallel line, 2.85 feet to a point distant South 59°29'38" East 120.56 feet from said true point of beginning; thence North 59°29'38" West 120.56 feet to the true point of beginning.

Tripp

40

Jun 19 2 37 PH '90

STATE OF ONEGON

persons and upp the straiged are in

534 page 338

STEVE DRUCHEHIMLLE

by Ay Deputy

# SUBJECT PROPERTY SITE MAP

