## RESOLUTION NO. \_\_\_\_\_\_

### A RESOLUTION ACCEPTING THE FOLLOWING RIGHT-OF-WAY DEDICATION:

Grantor

Purpose

Oliver Petty and Loretta Petty

Dedicate Right-of-Way

NOW, THEREFORE, BE IT RESOLVED by the Albany City Council that it does hereby accept this right-of-way dedication deed.

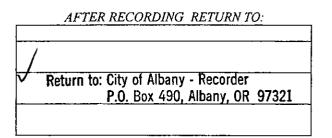
BE IT FURTHER RESOLVED that this resolution shall take effect immediately upon passage by the Council and approval by the Mayor.


DATED AND EFFECTIVE THIS 27TH DAY OF APRIL 2005.

Mayor ran

ATTES Maull

**RECORDING COVER SHEET ALL TRANSACTIONS, ORS: 205.234** This cover sheet has been prepared by the person Presenting the attached instrument for recording. Any errors in this cover sheet DO NOT affect the Transaction(s) contained in the instrument itself.





1.) NAME(S) OF THE TRANSACTION(S) required by ORS 205.234(a)

ATON

2.) DIRECT PARTY / GRANTOR, required by ORS 205.125(1)(b) and ORS 205.160

Olivert oretta

3) INDIRECT PARTY / GRANTEE, required by ORS 205.125(1)(a) and ORS 205.160

4) TRUE and ACTUAL CONSIDERATION (if any), ORS 93.030

5) ALL TAX STATEMENTS SHALL BE SENT TO THE FOLLOWING ADDRESS:

6) FULL OR PARTIAL SATISFACTION ORDER or WARRANT FILED IN THE COUNTY CLERKS LIEN RECORDS, ORS 205.121(1)(e)

7) THE AMOUNT OF THE CIVIL PENALTY or THE AMOUNT, INCLUDING PENALTIES, INTEREST AND OTHER CHARGES FOR WHICH THE WARRANT, ORDER OR JUDGMENT WAS ISSUED. ORS 205.125(1)(c) and ORS 18.325

8) Rerecorded to correct Previously recorded as

#### **RIGHT-OF-WAY DEDICATION**

KNOW ALL MEN BY THESE PRESENTS, that Oliver Petty and Loretta Petty, hereinafter referred to as Grantor, hereby dedicate to the City of Albany, a Municipal Corporation, hereinafter called "City" for right-ofway purposes, portions of that real property situated in Benton County, Oregon, conveyed to Grantors by deed recorded in Book 159, Page 570, Benton County deed records, and being more particularly described as follows:

See attached Legal Description labeled Exhibit A, attached Vicinity Map labeled Exhibit B, and attached Right-of-Way Map labeled Exhibit C.

The Grantor covenants that they are lawfully seized and possessed of the real property above described and that they have a good and lawful right to convey it or any part thereof and that they will forever warrant and defend the same against all persons who may lawfully claim the same.

The right-of-way dedicated herein is in consideration of \$29,000.00, receipt of which is acknowledged by the Grantor, and in further consideration of the public improvements to be placed upon said property and the benefits grantors may obtain therefrom.

## IN WITNESS WHEREOF, the Grantor has hereunto fixed their hand and seal the day and year written below.

**GRANTORS:** 

Oliver W. Pet Oliver Petty

STATE OF OREGON)County of Linn) ss.City of Albany)

The foregoing instrument was acknowledged before me this 29<sup>th</sup> day of <u>March</u>, 2005, by **Oliver Petty** 

as their voluntary act and deed.



Notary Public for Oregon

My Commission Expires: Jeb., 24, 2008

#### **CITY OF ALBANY:**

STATE OF OREGON)County of Linn) ss.City of Albany)

L'oretta Petty

STATE OF OREGON)County of Linn)City of Albany)

) ss. )

The foregoing instrument was acknowledged before me this  $29^{\text{m}}$  day of <u>March</u>, 2005, by Loretta Petty by as their voluntary act and deed.

OFFICIAL SEAL PAUL R JACOBSON NOTARY PUBLIC - OREGON COMMISSION NO. 384556 MY COMMISSION EXPIRES SEPT. 9, 2008

My Commission Expires:

I, Steve Bryant as City Manager of the City of Albany, Oregon, pursuant to Resolution Number \_\_\_\_\_\_, do hereby accept on behalf of the City of Albany, the above instrument pursuant to the terms thereof this \_\_\_\_\_\_ day of \_\_\_\_\_\_ 2005.

City Manager aull ATTEST City Re

# K & D ENGINEERING, Inc.

#### Engineers • Planners • Surveyors

#### EXHIBIT "A"

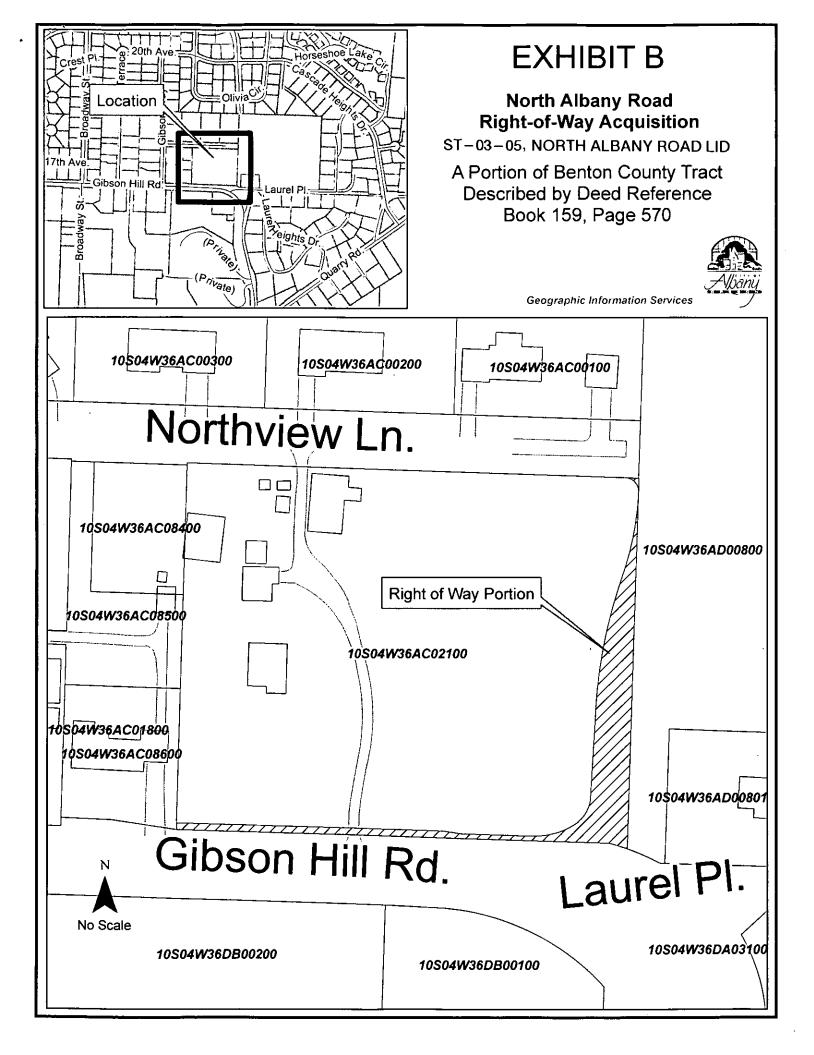
## CITY OF ALBANY RIGHT-OF-WAY ACQUISITION A PORTION OF THAT PETTY TRACT

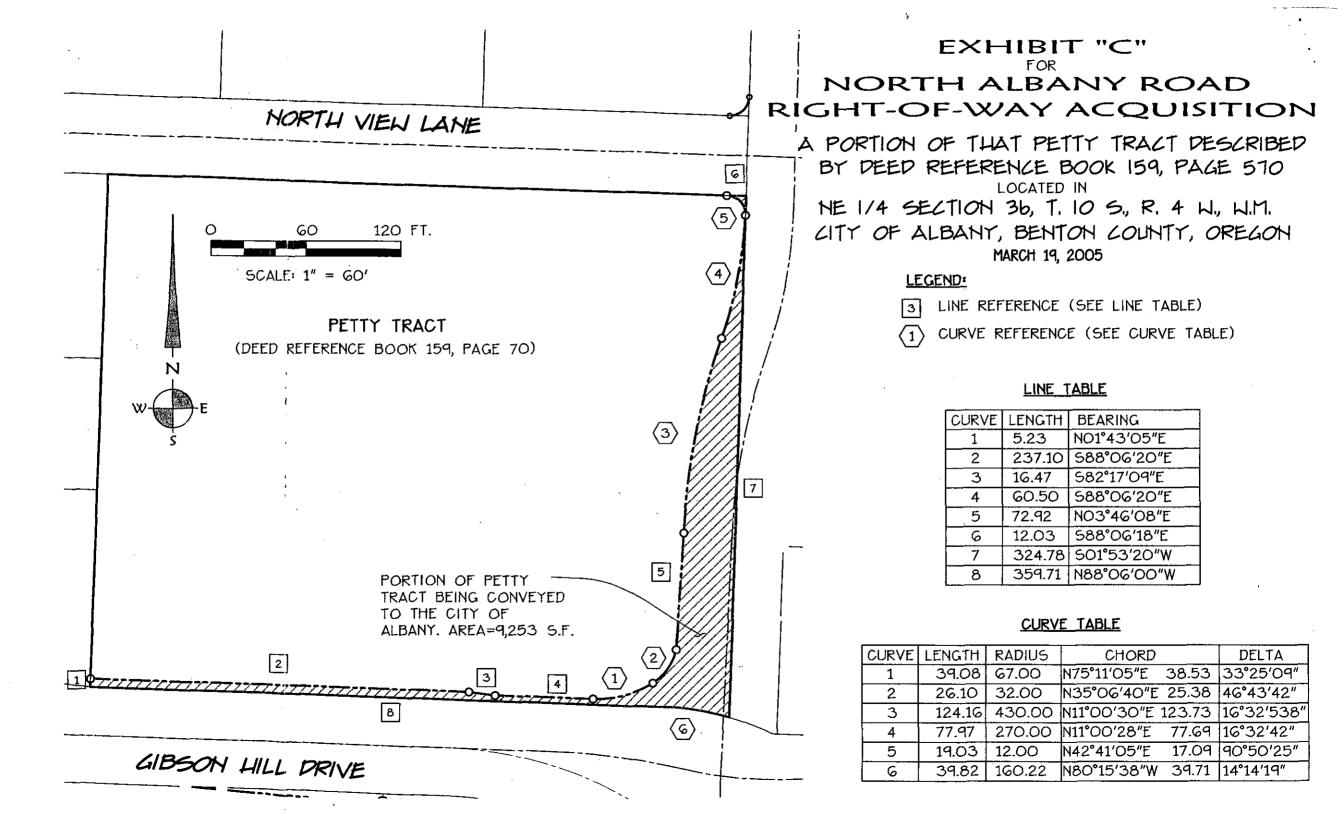
A portion of that Petty tract described by deed recorded in Book 159, Page 570 of the Benton County, Oregon Deed Records on May 33, 1957 that is more particularly described as follows:

Beginning at a 5/8 inch rod at the southwest corner of said Petty tract which corner being South 88°05'59" East 1662.35 feet and North 01°54'01" East 30.00 feet of the southwest corner of the Gallatin Adkins Donation Land Claim No. 43 in Township 10 South, Range 4 West, Willamette Meridian; thence North 01°43'05" East, along the west line of said Petty tract, 5.23 feet; thence South 88°06'20" East 237.10 feet; thence South 82°17'09" East 16.47 feet; thence South 88°06'20" East 60.50 feet; thence along the arc of a 67.00 feet radius curve to left (long chord of which bears North 75°11'05" East 38.53 feet) a distance of 39.08 feet; thence along the arc of a 32.00 foot radius curve to the left (long chord of which bears North 35°06'40" East 25.38 feet) a distance of 26.10 feet; thence North 03°46'08" East 72.92 feet; thence along the arc of a 430.00 foot radius curve to the right (long chord of which bears North 11°00'30" East 123.73 feet) a distance of 124.16 feet; thence along the arc of a 270.00 foot radius curve to the left (long chord of which bears North 11°00'28" East 77.69 feet) a distance of 77.97 feet; thence along the arc of a 12.00 foot radius curve to the left (long chord of which bears North 42°41'05" West 17.09 feet) a distance of 19.03 feet to a point on the north line of said Perry tract; thence along the boundary lines of said Petty tract the following four (4) courses: 1) South 88°06'18" East 12.03; 2) thence South 01°53'20" West 324.78 feet to a 5/8 inch rod; 3) thence along the arc of a 160.22 foot radius curve to the left (long chord of which bears North 80°58'38" West 39.71 feet) a distance of 39.81 feet; 4) thence North 88°05'59" West 359.71 feet to the Point of Beginning. Containing 9253 square feet of land, more of less.

March 21, 2005 RIGHT-OF-WAY PETTY TRACT (03-180) JJC:nm File: nm\shared\03-180 NA Rd\legal\Petty.doc







Resolution No. 5117

**Recorded Document Recorder File 4552**