RESOLUTION NO. 5161

A RESOLUTION ACCEPTING THE FOLLOWING RIGHT-OF-WAY DEDICATION:

Grantor

Purpose

Benton County

Dedicate Right-of-Way

NOW, THEREFORE, BE IT RESOLVED by the Albany City Council that it does hereby accept this right-of-way dedication deed.

BE IT FURTHER RESOLVED that this resolution shall take effect immediately upon passage by the Council and approval by the Mayor.

DATED AND EFFECTIVE THIS 22ND DAY OF JUNE 2005.

Justera

ATTEST:

After Recording Return to Benton County Public Works 360 SW Avery Avenue Corvallis Oregon 97333

Return to: City of Albany - Recorder P.O. Box 490, Albany, OR 97321

T. 10 S., R. 45 W., S. 36 Tax Lots(s) 100 County Road No. 14400

RIGHT OF WAY DEDICATION (Strip Conveyance)

THAT Benton County, a political subdivision of the State of Oregon hereby dedicate unto the City of Albany, a Municipal Corporation, a strip of land for Road and utility purposes, from the parcel described in M-57929-84 Benton County Deed Records; Benton County, Oregon, and adjoining the Southerly Right of Way of NW Gibson Hill Road (County Road No. 04910 and the Westerly Right of Way of NW North Albany Road County Road No. 14400), situated in Benton County, State of Oregon, described as follows:

See Exhibit "A" Attached	
Dated this _ 24 th day of _ May, 2005.	
Dedicator (Grantor)	
BENTON COUNTY	7
Quale	Waremed
Annabelle Jaramillo Benton County Boar	, Chair,
STATE OF OREGON)) ss.	d of commissioners
County of Benton)	
May 24 , 2005	,
Before me personally appeared the above-named <u><u><u>Umabelle</u></u> the Chair of the Benton County Board of Commissioners and ac foregoing instrument to be their voluntary act.</u>	Anamillo as knowledged the
NOTARY PUBLIC	OREGON BOUGOUET

NOTARY PUBLIC-OREGON

COMMISSION NO. 365615 My Commission

ACCEPTED BY CITY OF ALBANY:

STATE OF OREGON Counties of Linn & Benton) ss. City of Albany)

1, Steve Bryant, as City Manager of the City of Albany, Oregon, pursuant to Resolution Number 5161, do hereby accept on behalf of the City of Albany, the above instrument pursuant to the terms thereof this day of the 2005.

Steve Bryant, City Manager

STATE OF OREGON) County of Lune _) ss. City of HI Daul

The instrument was acknowledged before me this \mathcal{A} 2005, by day of Steve Bryant, City Manager, as a representative of City of Albany.



Notary Public for Oregon 198 My Commission Expires:

OFFICIAL SEAL ARGARET LANGWELL AUX PUBLIC - OREGON WISSION NO. 383050 A LAPAGES SEPTEMBER 2, 2008



K & D ENGINEERING, Inc.

Engineers • Planners • Surveyors

<u>EXHIBIT "A</u>"

CITY OF ALBANY RIGHT-OF-WAY ACQUISITION A PORTION OF THAT BENTON COUNTY TRACT

Two portions of that Benton County, a political subdivision of the State of Oregon, tract described by deed recorded in M-57929-84 of the Benton County, Oregon Deed Records on May 18, 1984 which are more particularly described as follows:

Portion #1


2

Beginning at the northwest corner of said Benton County tract which corner being South 88°05'59" East 1848.38 feet and South 01°54'01" West 30.00 feet of the southwest corner of the Gallatin Adkins Donation Land Claim No. 43 in Township 10 South, Range 4 West, Willamette Meridian; thence South 88°05'59" East, along the north line of said Benton County tract, 39.87 feet; thence along the arc of a 208.73 foot radius curve to the right (long chord of which bears South 82°07'27" East 43.46 feet) a distance of 43.54 feet; thence North 88°17'31" West 11.61 feet; thence along the arc of a 62.00 feet radius curve to the left (long chord of which bears South 89°07'23" West 5.59 feet) a distance of 5.59 feet; thence South 86°32'18" West 13.38 feet; thence North 88°06'20" West 15.50 feet; thence along the arc of a 2065.67 foot radius curve to the right (long chord of which bears South 87°35'29" West 37.08 feet to a point on the west line of said Benton County tract; thence North 01°57'41" East 5.76 feet to the Point of Beginning. Containing 403 square feet of land, more or less.

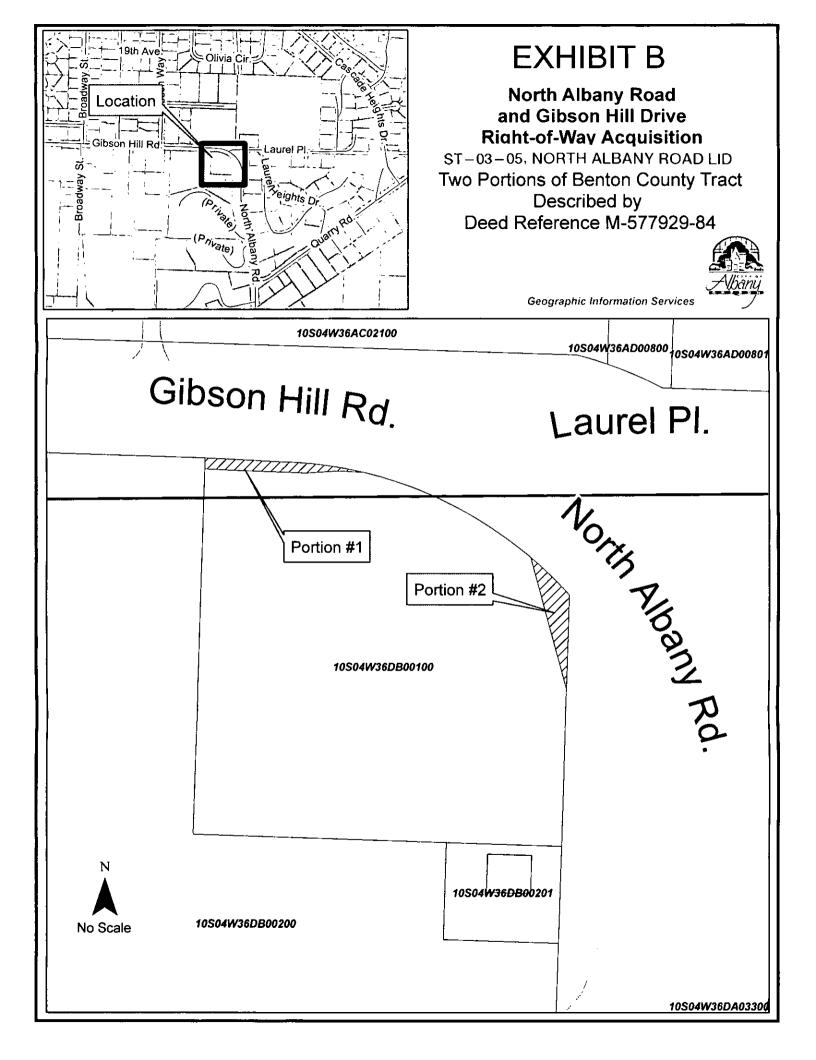
Portion #2

Beginning at a point on the east line of said Benton County tract which point being North 01° 54'44" East 82.53 feet of the southwest corner of said Benton County tract; thence North 14°49'16" West 71.03 feet to a point on the northerly line of said Benton County tract; thence along the arc of a 208.73 foot radius curve to the right long chord of which bears South 45°17'32" East 27.87 feet) a distance of 27.89 feet; thence South 01°54'44" West 49.09 feet to the Point of Beginning. Containing 511 square feet of land, more or less.

March 21, 2005 RIGHT-OF-WAY BENTON COUNTY TRACT (03-180) JJC:nm File: nm\shared\03-180 NA Rd\legal\Benton Co.doc



276 N.W. Hickory Street • P.O. Box 725 • Albany, OR 97321 • (541) 928-2583 • Fax: (541) 967-3458



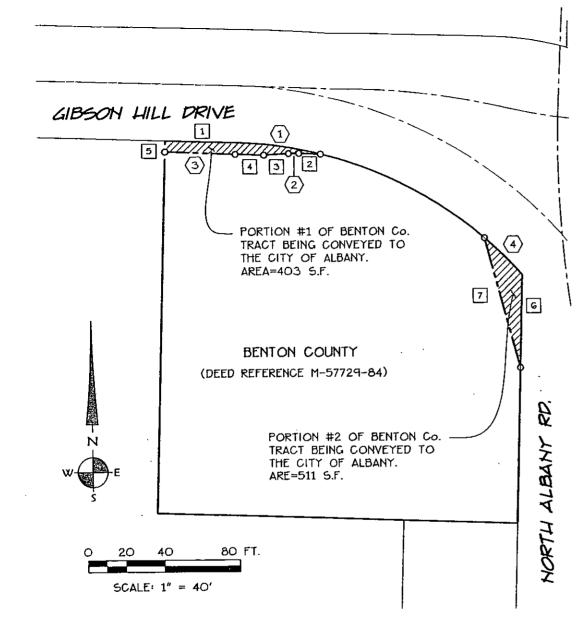


EXHIBIT "C" FOR NORTH ALBANY ROAD AND GIBSON HILL DRIVE RIGHT-OF-WAY ACQUISITION A PORTION OF THAT BENTON COUNTY TRACT

DESCRIBED BY DEED REFERENCE M-577929-84 LOCATED IN SE 1/4 SECTION 36, T. 10 S., R. 4 W., W.M. CITY OF ALBANY, BENTON COUNTY, OREGON MARCH 19, 2005

LEGEND:

[3] LINE REFERENCE (SEE LINE TABLE)

 $\langle 1 \rangle$ CURVE REFERENCE (SEE CURVE TABLE)

LINE TABLE

CURVE	LENGTH	BEARING
1	39.87	588°05'59″E
2	11.61	N88°17'31"W
3	13,38	586°32'18"W
4	15.50	N88°06'20"W
5	5.76	NO1°57'41"E
6	49.09	501°54'44"W
7	71.03	N14°49'16"W

CURVE TABLE

CURVE	LENGTH	RADIUS	CHORD		DELTA
1	43.54	208.73	582°07'27"E	43.46	11°57'03"
2	5.59	61.00	589°07'23"W		05°10′11″
3	37.08	2065.67	N87°35'29"W		01°01'43″
4	27.89	208.73	N48°32'10"E	27.87	07°39′24″

RECORDING COVER SHEET ALL TRANSACTIONS, ORS: 205.234 This cover sheet has been prepared by the person Presenting the attached instrument for recording. Any errors in this cover sheet DO NOT affect the Transaction(s) contained in the instrument itself.

AFTER RECORDING RETURN TO:

Return to: City of Albany - Recorder P.O. Box 490, Albany, OR 97321

	BENTON COUNTY, OR DE-EAS Cnt=1 Stn=5 MR	EGON 2005-38942 07/27/2005 10:16:33 A	
ļ	\$30.00 \$11.00 \$10.00 \$1	15.00 \$86.	00
TĿ	000914622005038942		
COÚ	I, James V. Morales, County Ci County, Oregon, certify that the Identified herein was recorded records. James V. Morales - Co	• instrument In the Clerk	

PRINT or TYPE ALL INFORMATION

1.) NAME(S) OF THE TRANSACTION(S) required by ORS 205.234(a)

2.) DIRECT PARTY / GRANTOR, required by ORS 205.125(1)(b) and ORS 205.160 Benton County

3) INDIRECT PARTY / GRANTEE, required by ORS 205.125(1)(a) and ORS 205.160

4) TRUE and ACTUAL CONSIDERATION (if any), ORS 93.030

5) ALL TAX STATEMENTS SHALL BE SENT TO THE FOLLOWING ADDRESS:

6) FULL OR PARTIAL SATISFACTION ORDER or WARRANT FILED IN THE COUNTY CLERKS LIEN RECORDS, ORS 205.121(1)(e)

7) THE AMOUNT OF THE CIVIL PENALTY or THE AMOUNT, INCLUDING PENALTIES, INTEREST AND OTHER CHARGES FOR WHICH THE WARRANT, ORDER OR JUDGMENT WAS ISSUED. ORS 205.125(1)(c) and ORS 18.325

8) Rerecorded to correct	<u> </u>	· · · · ·		
Previously recorded as			<u> </u>	

Resolution No. 5161

Recorded Document Recorder File No. 4581