## A RESOLUTION ACCEPTING THE FOLLOWING EASEMENT:

Grantor

Purpose

Larry O Heer and Dennis Ranta

Public Water Line Easement for 2200 Block of Oak Street Water Line

NOW, THEREFORE, BE IT RESOLVED by the Albany City Council that it does hereby accept this easement.

BE IT FURTHER RESOLVED that this resolution shall take effect immediately upon passage by the Council and approval by the Mayor.

DATED AND EFFECTIVE THIS 28TH DAY OF JUNE 2006.

ATTEST:

.1.140931

### **EASEMENT FOR PUBLIC UTILITIES**

THIS AGREEMENT, made and entered into this \_\_\_\_\_\_ day of \_\_\_\_\_\_\_, 2006, by and between Larry O Heer and Dennis Ranta, hereinafter called Grantor, and the CITY OF ALBANY, a Municipal Corporation, herein called "City."

### WITNESSETH:

That for and in consideration of the total compensation to be paid by the City, the grantor has this day bargained and sold and by these presents does bargain, sell, convey, and transfer unto the City of Albany, an easement and right-of-way, including the right to enter upon the real property hereinafter described, and to maintain and repair public utilities for the purpose of conveying public utilities services over, across, through, and under the lands hereinafter described, together with the right to excavate and refill ditches and/or trenches for the location of the said public utilities and the further right to remove trees, bushes, under-growth, and other obstructions interfering with the location and maintenance of the said public utilities.

This agreement is subject to the following terms and conditions:

- 1. The right-of-way hereby granted consists of:
  - See attached Legal Description labeled Exhibit A, attached Vicinity Map labeled Exhibit B, and attached Easement Map labeled Exhibit C.
- 2. The permanent easement described herein grants to the City, and to its successors, assigns, authorized agents, or contractors, the perpetual right to enter upon said easement at any time that it may see fit, for construction, maintenance, evaluation and/or repair purposes.
- 3. The easement granted is in consideration of \$1.00, receipt of which is acknowledged by the Grantor, and in further consideration of the public improvements to be placed upon said property and the benefits grantors may obtain therefrom.
- 4. The Grantor does hereby covenant with the City that they are lawfully seized and possessed of the real property above-described and that they have a good and lawful right to convey it or any part thereof and that they will forever warrant and defend the title thereto against the lawful claims of all persons whomsoever.
- 5. Upon performing any maintenance, the City shall return the site to original or better condition.
- 6. No permanent structure shall be constructed on this easement.

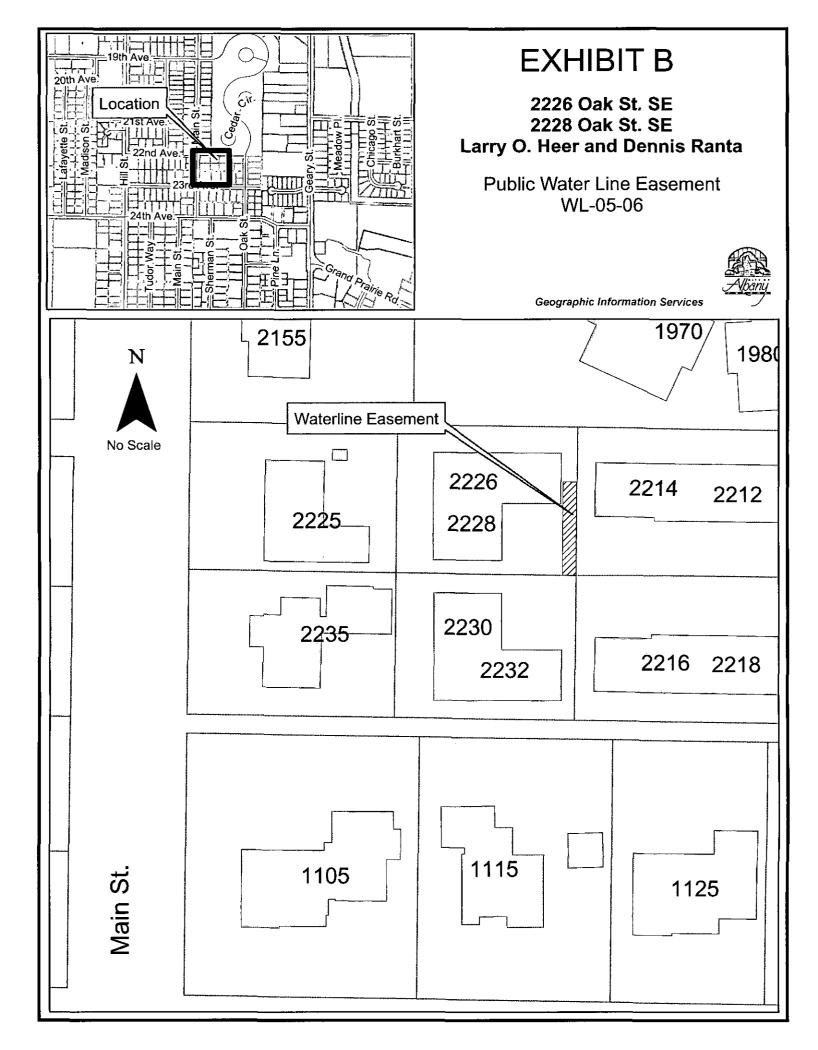
IN WITNESS WHEREOF, the Grantor has hereunto fixed their hand and seal the day and year written below.	
GRANTORS:	Dania Railo
Larry O Heer	Dennis Ranta
STATE OF OREGON ) County of Linn ) ss. City of Albany )	STATE OF OREGON ) County of Linn ) ss. City of Albany )
The foregoing instrument was acknowledged before me this _/_ day of _/	The foregoing instrument was acknowledged before me this 21 day of February, 2006, by Dennis Ranta as his/her voluntary act and deed.
ALFRED L HOLMAN JR NOTARY PUBLIC - OREGON COMMISSION NO. 357331 MY COMMISSION EXPIRES MAY 6, 2006	OFFICIAL SEAL STACY BOSTROM NOTARY PUBLIC-OREGON COMMISSION NO. 388872 MY COMMISSION EXPIRES MARCH 4, 2009
Notary Public for Oregon My Commission Expires: Mg 6 206	Notary Public for Oregon My Commission Expires: Mark 4, 2009
CITY OF ALBANY:	
STATE OF OREGON ) County of Linn ) ss. City of Albany )	
I, Wes Hare, as City Manager of the City of	Albany, Oregon, pursuant to Resolution Number of Albany, the above instrument pursuant to the terms 2006.
	City Manager
	ATTEST:  Outy Conguell  City Clork

# **EXHIBIT A**

#### PERMANENT UTILITY EASEMENT

A permanent public utility easement across that property conveyed to Larry O Heer and Dennis Ranta, described in Volume 1786, Page 780, Linn County Microfilm Deed Records, said easement being more particularly described as follows and as shown on the attached Vicinity Map labeled "EXHIBIT B" and Easement Map labeled "EXHIBIT C".

Beginning at the Northwest of Tract 1, Morningside Tracts, City of Albany, Linn County, Oregon; thence North 89° 4' East 107 feet; thence South 1° 14' East 77.47 feet; thence North 89° 4' East 86 feet to the POINT OF BEGINNING; thence North 1° 14' West 49 feet; thence North 89° 4' East approximately 7 feet to a point on the Eastern line of said property described in Linn County Survey 10396; thence along said line approximately 49 feet to its intersection with the Southern line of Tract 1; thence South 89° 4' West approximately 7 feet to the POINT OF BEGINNING.



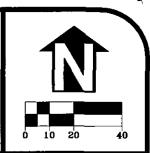


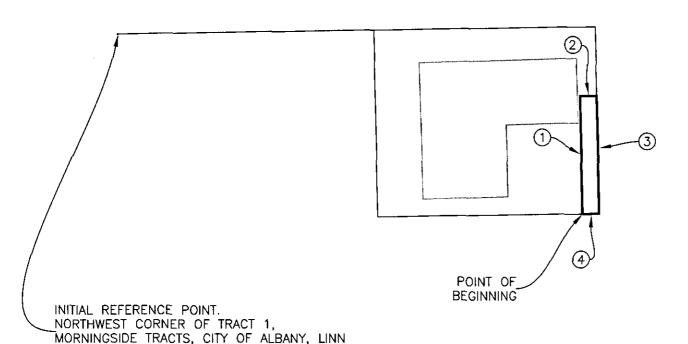
COUNTY, OREGON

# EXHIBIT C

WL-05-06, 2200 BLOCK OF OAK STREET AND NORTH OF 27TH AVENUE PUBLIC WATER LINE EASEMENT

11S3W17BB01201 2226 OAK ST. SE 2228 OAK ST. SE





- (1) N 01' 14' W 49'
- (2) N 89° 04' E 7'
- ③ S 01' 14' E 49'
- (4) S 89° 04' W 7'

## LINN COUNTY

Recording Cover Sheet All Transactions, ORS: 205.234

After Recording Return To:	LINN COUNTY, OREGON 2006-16815 E-UT 07/11/2006 02:05:06 PM  Cnt=1 Stn=1 COUNTER \$51.00 \$30.00 \$11.00 \$10.00
City of Albany Recorder	00018969200600168150060062
PO Box 490	1, Steve Druckenmiller, County Clerk for Linn County, Oregon, certify that the Instrument Identified herein was recorded in the Clerk
Albany, OR 97321	records.
All Tax Statements Should Be Sent To:	
Government Agency - Exempt	
1. Name/Title of Transaction - by ORS 205	.234 (a)
Easement for Public Utilities	
2. Grantor/Direct Party - required by ORS 2	205.125(1)(b) and ORS 205.160
Larry O Heer and Dennis Ranta	(2)(0) and 01th 2001100
3. Grantee/Indirect Party - required by ORS	205.125(1)(a) and ORS 205.160
City of Albany	
4. True and Actual Consideration (if there is	s one), ORS 93.030
\$1.00	

2006-16815

# Resolution No. 5288

# Recorded Document Recorder File No. 4801