| RESOLUTION NO. | 5312 |
|----------------|------|
|----------------|------|

## A RESOLUTION ACCEPTING THE FOLLOWING RIGHT-OF-WAY DEDICATION:

**Grantor** 

<u>Purpose</u>

North Pointe Homeowners Association

Right-of-way dedication for the extension of North

Pointe Drive NW

NOW, THEREFORE, BE IT RESOLVED by the Albany City Council that it does hereby accept this right-of-way dedication deed.

DATED AND EFFECTIVE THIS 9TH DAY OF AUGUST 2006.

ATTEST:

ity Clerk

#### RIGHT-OF-WAY DEDICATION

KNOW ALL MEN BY THESE PRESENTS, that North Pointe Homeowners Association, hereinafter referred to as Grantor, hereby dedicate to the City of Albany, a Municipal Corporation, hereinafter called "City" for right-of-way purposes, portions of that real property situated in Benton County, Oregon, conveyed to Grantors by deed recorded in M276319, Benton, County deed records, and being more particularly described as follows:

See legal description on attached Exhibit A and maps on attached Exhibits B and C.

The Grantor covenants that they are lawfully seized and possessed of the real property above described and that they have a good and lawful right to convey it or any part thereof and that they will forever warrant and defend the same against all persons who may lawfully claim the same.

The right-of-way dedicated herein is in consideration of \$1.00, receipt of which is acknowledged by the Grantor, and in further consideration of the public improvements to be placed upon said property and the benefits grantors may obtain therefrom.

IN WITNESS WHEREOF, the Grantor has hereunto fixed their hand and seal the day and year written below.

| GRANTOR:   |  |
|--|--|
| North Rointe Homeowners Association  | n. 6 2   |
| Agner . Jone   | By   |
| Title  | - Secretary Title  |
| STATE OF OREGON ) County of Line ) ss. City of Almany  | STATE OF OREGON ) County of Line ) ss. City of Albany  |
| The instrument was acknowledged before me this  18th day of 2006,  by By James C. (2004).  Title Chair as a representative of North Pointe Homeowners Association. | The instrument was acknowledged before me this   |
| OFFICIAL SEAL LAURA C. GRANT NOTARY PUBLIC-OREGON COMMISSION NO. 366814 MY COMMISSION EXPIRES MAY 10, 2007   | OFFICIAL SEAL LAURA C. GRANT NOTARY PUBLIC-OREGON COMMISSION NO. 366814 MY COMMISSION EXPIRES MAY 10, 2007 |
| Notary Public for Oregon My Commission Expires: 5'10.07  | Notary Public for Oregon My Commission Expires: 5.10.07  |
| CITY OF ALBANY:  |  |
| STATE OF OREGON ) County of Linn ) ss. City of Albany )  | 212  |
| l, Wes Hare, as City Manager of the City of Albany, Or accept on behalf of the City of Albany, the above instrumer of  | regon, pursuant to Resolution Number do hereby at pursuant to the terms thereof thisday                    |
| ATTEST:  Lity Lauguell  City Clerk   |  |

## **Exhibit A**



TED J. LANGTON - REGISTERED SURVEYOR

720 NW 4<sup>th</sup> Street, Corvallis, Oregon 97330 Phone 541-757-9050; FAX 541-757-7578

# RIGHT OF WAY DEDICATION LEGAL DESCRIPTION for

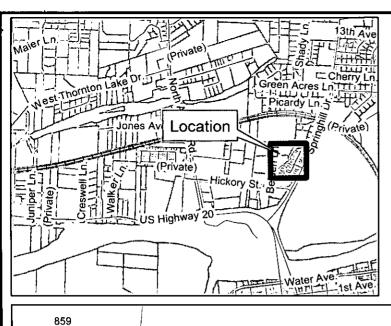
#### MATRIX DEVELOPMENT

June 9, 2006

### PORTION TL 2500

A portion of the North Pointe Drive right-of-way, as platted for North Pointe Subdivision – Phase 1, located in the Northwest 1/4 of Section 6, Township 11 South, Range 3 West, Willamette Meridian, City of Albany, Benton County, Oregon, being more particularly described as follows:

Beginning at a point on the southerly line of said right-of-way, lying N 88°07'20"E 41.94 feet from a 5/8" iron rod at the most northerly corner of Parcel 1, Partition Plat No. 2004-05, said Township and Range; thence along said southerly line, on the arc of a 125.00 foot radius curve right (long chord: N 30°50'29"W 14.60 feet) 14.61 feet; thence leaving said line S 65°08'41"E 28.40 feet; thence S 88°07'20"W 18.29 feet to the point of beginning; containing 119 square feet, more or less.

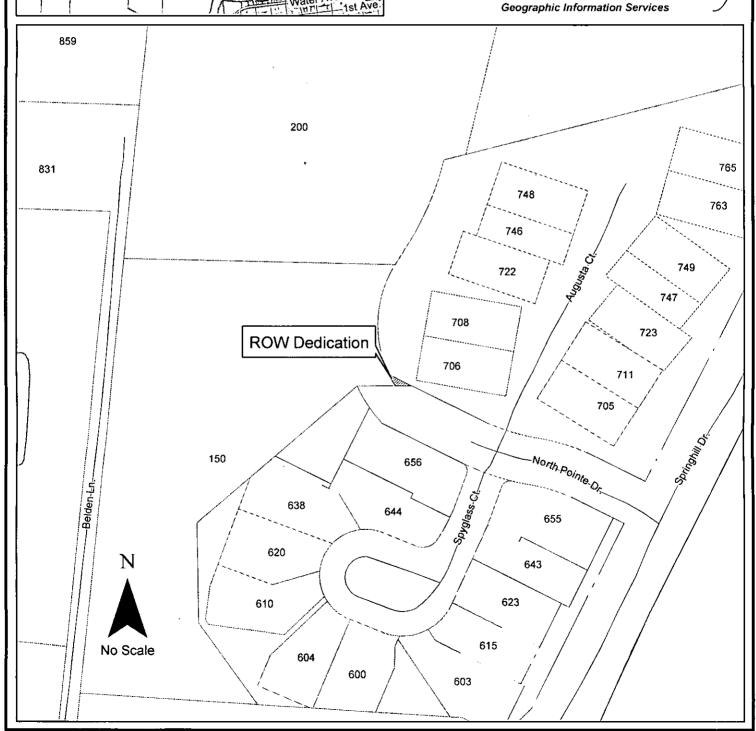


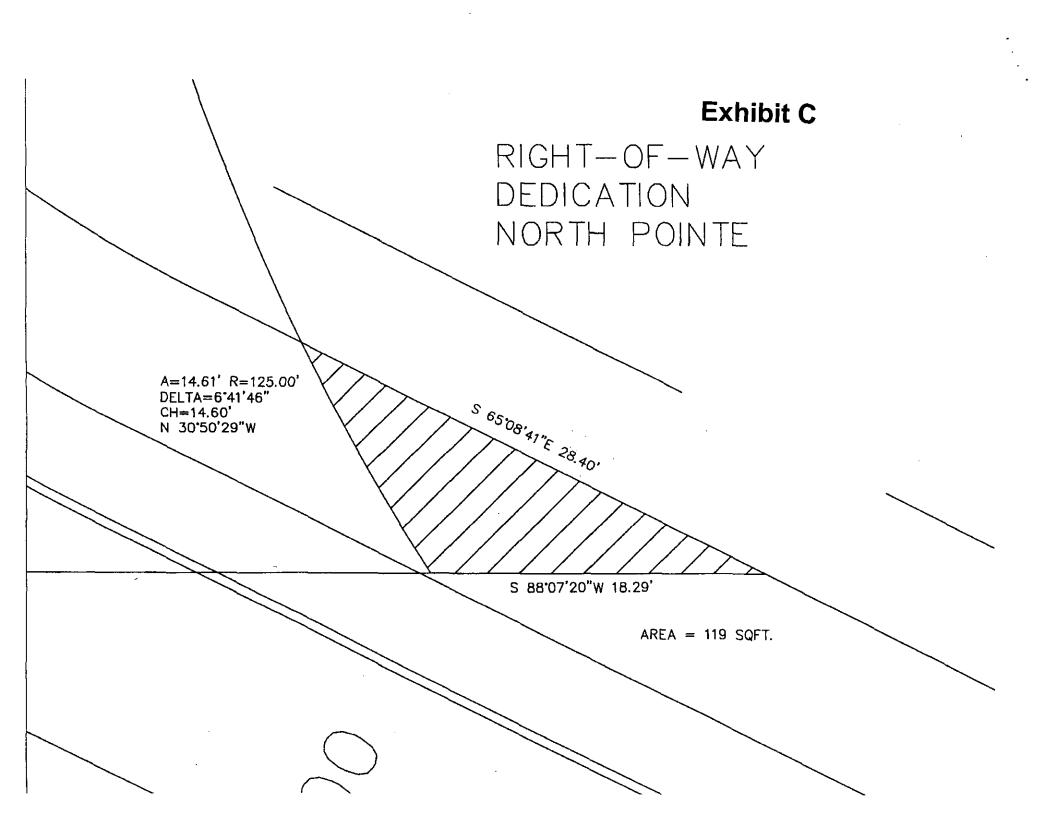
# **EXHIBIT B**

11SO3W06BC02500

Right-of-way dedication for the extension of North Point Drive NW







#### RECORDING COVER SHEET **ALL TRANSACTIONS, ORS: 205.234**

This cover sheet has been prepared by the person Presenting the attached instrument for recording. Any errors in this cover sheet DO NOT affect the Transaction(s) contained in the instrument itself.

| AFTER RECORDING RETURN TO:   | CO I, James V. Moreles, County Clerk for Benton County, Oregon, certify that the Instrument Identified herein was recorded in the Clerk records.  James V. Moreles - County Clerk |  |
|--|---|--|
| Return to: City of Albany - Recorder P.O. Box 490, Albany, OR 97321  | PRINT or TYPE ALL INFORMATION   |  |
| 1.) NAME(S) OF THE TRANSACTION(S) real   | quired by ORS 205.234(a)  |  |
| 2.) DIRECT PARTY / GRANTOR, required by  |   |  |
| North Pounte Homeowners 17680  3) INDIRECT PARTY / GRANTEE, required by O  | ·¥  |  |
| 4) TRUE and ACTUAL CONSIDERATION (if any   | ), ORS 93.030   |  |
| 5) ALL TAX STATEMENTS SHALL BE SENT TO Exempt- Covermental   | ) THE FOLLOWING ADDRESS:  |  |
| 6) FULL OR PARTIAL SATISFACTION ORDER<br>CLERKS LIEN RECORDS, ORS 205.121(1)(e)  | or WARRANT FILED IN THE COUNTY  |  |
| 7) THE AMOUNT OF THE CIVIL PENALTY or I<br>INTEREST AND OTHER CHARGES FOR WHIC<br>WAS ISSUED. ORS 205.125(1)(c) and ORS 18.325 | THE AMOUNT, INCLUDING PENALTIES,<br>TH THE WARRANT, ORDER OR JUDGMENT   |  |
| 8) Rerecorded to correct   |   |  |

BENTON COUNTY, OREGON

\$30.00 \$11.00 \$10.00 \$15.00

DE-EAS

Cnt≈1 Stn=5 MR

2006-409378

\$66,00

08/25/2006 11:18:18 AM

# Resolution No. 5312

Recorded Document Recorder File No. 4760