RESOLUTION NO.	5575	

A RESOLUTION ACCEPTING THE FOLLOWING EASEMENT:

Grantor

Purpose

CGM LLC

A 20-foot wide utility easement for the purpose of constructing a sewer force main.

NOW, THEREFORE, BE IT RESOLVED by the Albany City Council that it does hereby accept this easement.

DATED AND EFFECTIVE THIS 27TH DAY OF FEBRUARY 2008.

Mayor

ATTEST:

EASEMENT FOR PUBLIC UTILITIES

THIS AGREEMENT, made and entered into this 30th day of Tenuery, 2008, by and between CGM LLC, hereinafter called Grantors, and the CITY OF ALBANY, a Municipal Corporation, herein called "City."

WITNESSETH:

That for and in consideration of the total compensation to be paid by the City, the grantor has this day bargained and sold and by these presents does bargain, sell, convey, and transfer unto the City of Albany, an easement and right-of-way, including the right to enter upon the real property hereinafter described, and to maintain and repair public utilities for the purpose of conveying public utilities services over, across, through, and under the lands hereinafter described, together with the right to excavate and refill ditches and/or trenches for the location of the said public utilities and the further right to remove trees, bushes, under-growth, and other obstructions interfering with the location and maintenance of the said public utilities.

This agreement is subject to the following terms and conditions:

- 1. The right-of-way hereby granted consists of:
 - A 20-foot wide utility easement for the purpose of constructing a sewer force main. See attached legal description labeled Exhibit A and map labeled Exhibit B.
- 2. The permanent easement described herein grants to the City, and to its successors, assigns, authorized agents, or contractors, the perpetual right to enter upon said easement at any time that it may see fit, for construction, maintenance, evaluation and/or repair purposes.
- 3. The easement granted is in consideration of \$4,639.00, receipt of which is acknowledged by the Grantors, and in further consideration of the public improvements to be placed upon said property and the benefits grantors may obtain therefrom.
- 4. The Grantor does hereby covenant with the City that they are lawfully seized and possessed of the real property above-described and that they have a good and lawful right to convey it or any part thereof and that they will forever warrant and defend the title thereto against the lawful claims of all persons whomsoever.
- 5. Upon performing any maintenance, the City shall return the site to original or better condition.
- 6. No permanent structure shall be constructed on this easement.

IN WITNESS WHEREOF, the Grantor has hereunto fixed their hand and seal the day and year written below.

GRANTOR:
CGM LLC
MALLE
By Gteven G. Wise
Manager/Member
Title
STATE OF (Abtornia) County of OYAMAC) ss.
County of OYAMAC) ss.
City of Huntinaton Beach)
The instrument was acknowledged before me this <u>30</u> day
of January, 2008, by Steve Wise
Title Manager/Member , as
a representative of CGM LLC

Notary Public for California My Commission Expires: Sept. 16, 2008

CITY OF ALBANY:

STATE OF OREGON County of Linn City of Albany)) ss.)			ý.
I, Wes Hare, as City Maccept on behalf of the day Fibruary	lanager of the City City of Albany, the , 2008.	of Albany, Oregon above instrument p	, pursuant to Resolut ursuant to the terms	ion Number do thereof this <u></u>
of fracting	1 Hila			
City Manager				
Setty Law	anul			
City Clerk				

EXHIBIT A

SEWER EASEMENT

KNOW ALL MEN BY THESE PRESENTS, that CCGM LLC, hereinafter referred to as Grantor, hereby grants to the City of Albany, a Municipal Corporation, hereinafter called "City" for public utility easement purposes, portions of that real property situated in Linn County, Oregon, lying within Parcel I of Volume 790, Page 647, recorded on May 11, 1996, situated in the N.W. ¼ of Section 20, Township 11 South, Range 3 West of the Willamette Meridian, in the City of Albany, being more particularly described as follows and as shown on the attached Map labeled "Exhibit B":


Beginning at the intersection of the west and south line of said Parcel I; thence 209.09 feet, along said south line to the POINT OF BEGINNING; thence 11.99 feet along said south line; thence North 72° 19' 59" East 19.60 feet; thence South 85° 10' 1" East 99.86 feet, parallel with the south line of said Parcel I; thence South 62° 40' 1" East 19.60 feet to a point on the south line of Parcel I; thence South 85° 10' 1" East 53.63 feet along said south line; thence North 72° 19' 59" East 19.60 feet; thence South 85° 10' 1" East 211.12 feet, parallel with the south line of said Parcel I; thence South 62° 40' 1" East 19.60 feet to a point on the south line of Parcel I; thence South 85° 10' 1" East 11.99 feet along said south line; thence North 27° 19' 59" East 15.41 feet; thence North 62° 40' 1" West 34.65 feet; thence North 85° 10' 1" West 219.08 feet, parallel with the south line of said Parcel I; thence South 72° 19' 59" West 34.65 feet; thence North 85° 10' 1" West 17.89 feet, parallel with the south line of said Parcel I; thence North 62° 40' 1" West 34.65 feet; thence North 85° 10' 1" West 107.82 feet, parallel with the south line of said Parcel I; thence South 72° 19' 59" West 34.65 feet; thence South 17° 40' 1" East 15.41 feet to the POINT OF BEGINNING.

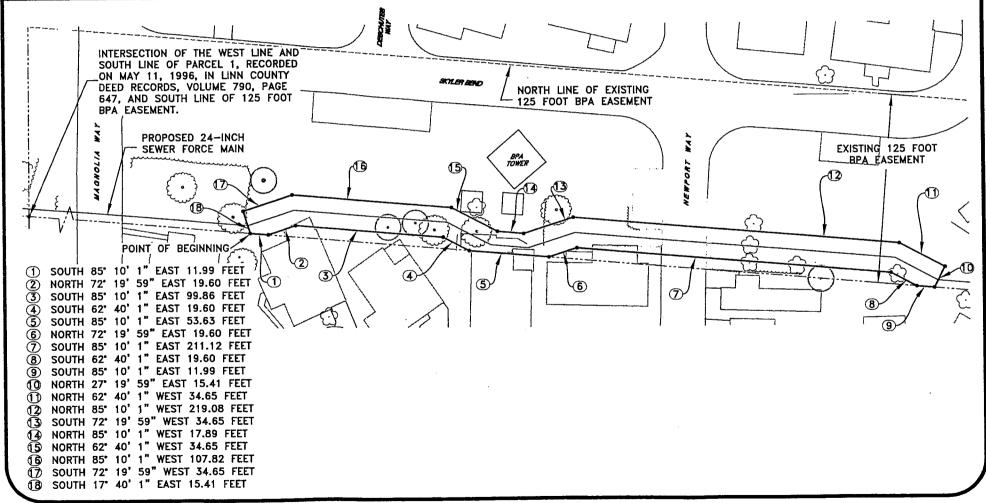
This tract contains 9,277.77 square feet more or less.

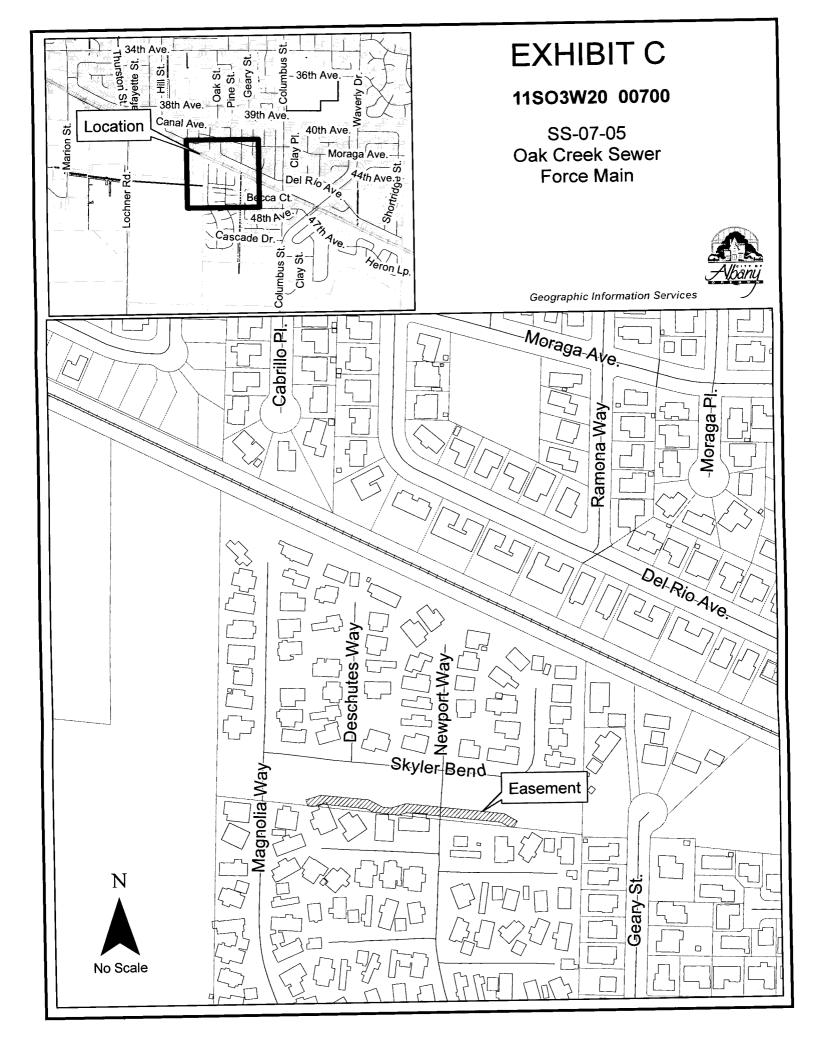


EXHIBIT B

SS-07-05, OAK CREEK SEWER FORCE MAIN EASEMENT 20-FT Public Utility Easement (Approximately 9,277.77 SF) CGM LLC MF 790-645 11S3W20 00700







Recording Cover Sheet 2008-08386 LINN COUNTY, OREGON All Transactions, ORS: 205.234 E-PAU 04/24/2008 03:08:54 PM Cnt=1 Stn=1 COUNTER \$35.00 \$11.00 \$10.00 After Recording Return To: I, Steve Druckenmiller, County Clerk for Linn County, Oregon, certify that the instrument identified herein was recorded in the Clerk City of Albany City Clerk_____ Steve Druckenmiller - County Clerk PO Box 490 Albany, OR 97321 All Tax Statements Should Be Sent To: City of Albany - Exempt 1. Name/Title of Transaction - by ORS 205.234 (a) EASEMENT FOR PUBLIC UTILITIES 2. Grantor/Direct Party - required by ORS 205.125(1)(b) and ORS 205.160 CGM LLC 3. Grantee/Indirect Party - required by ORS 205.125(1)(a) and ORS 205.160

City of Albany

4. True and Actual Consideration (if there is one), ORS 93.030

\$0.00

LINN COUNTY

Resolution No. 5575

Recorded Document Recorder File No. 5067