| RESOLUTION NO. 5652 |
|---------------------|
|---------------------|

A RESOLUTION ACCEPTING THE FOLLOWING SLOPE AND PUBLIC UTILITIES EASEMENT:

Grantor

Mary Morris, Trustee of the Evelyn F. Brandis Family Charitable Trust #1 and #2; John S. Brandis, Jr.; Trinity O. Lind, fka Gail Brandis Jacob, Gail Brandis Yarborough, and Gale Brandis Coleman; Susan B. Decker; and Timberhill Corporation.

Purpose

10-foot wide slope and public utility easement adjacent to the Brandis Avenue and Knox Butte Road right-of-way, in connection with the street project to Timber Ridge School.

Wan Bedon Mayor

NOW, THEREFORE, BE IT RESOLVED by the Albany City Council that it does hereby accept this slope and franchise utility easement.

DATED AND EFFECTIVE THIS 27TH DAY OF AUGUST 2008.

ATTECT

SLOPE AND FRANCHISED PUBLIC UTILITIES EASEMENT

THIS AGREEMENT, made and entered into this 24th day of July, 2008, by and between Mary Morris in her capacity as Trustee of the Evelyn R. Brandis Family Charitable Trust #1 and #2; John S. Brandis, Jr.; Trinity O. Lind, fka Gail Brandis Jacob, Gail Brandis Yarborough, and Gail Brandis Coleman; Susan B. Decker; and Timberhill Corporation, an Oregon Corporation collectively as their interest in the property may appear, hereinafter called Grantor, and the CITY OF ALBANY, a Municipal Corporation, and those Utility Companies with Franchise Agreements with the City, herein called "Grantee."

WITNESSETH:

That for and in consideration of the total compensation to be paid by the City, the Grantor does hereby grant, bargain, sell, convey, and transfer unto Grantee, an easement and right-of-way, including the right to enter upon the real property hereinafter described, and to place, maintain and repair public utilities and the roadway fill slope, for the purpose of conveying public franchised utilities services and the roadway fill slope over, across, through, and under the lands hereinafter described, together with the right to excavate and refill ditches and/or trenches for the location of the said public utilities and roadway fill slope and the further right to remove trees, bushes, undergrowth, and other obstructions interfering with the location and maintenance of the said public utilities and roadway fill slope.

This agreement is subject to the following terms and conditions:

- 1. The right-of-way hereby granted consists of:
 - See legal description on attached Exhibit A and maps on attached Exhibits B and C.
- 2. The permanent easement described herein grants to the Grantee, and to its successors, assigns, authorized agents, or contractors, the perpetual right to enter upon said easement at any time that it may see fit, for construction, maintenance, evaluation and/or repair purposes.
- 3. The easement granted is in consideration of \$1.00, receipt of which is acknowledged by the Grantor, and in further consideration of the public improvements to be placed upon said property and the benefits grantors may obtain therefrom.
- 4. The Grantor does hereby covenant with the Grantee that they are lawfully seized and possessed of the real property above-described and that they have a good and lawful right to convey it or any part thereof and that they will forever warrant and defend the title thereto against the lawful claims of all persons whomsoever.
- 5. Upon performing any maintenance, the Grantee shall return the site to original or better condition, at Grantee's sole cost and expense.
- 6. No permanent structure shall be constructed on this easement.
- 7. Grantee shall indemnify and hold harmless Grantor, its successors and assigns, from any and all claims, actions, damages, liability and expense which arise in connection use of the easement and right-of-way by Grantee, its agents, employees, invitees, or licensees; or occasioned wholly or in part by any act or omission for which Grantee, its agents, contractors, employees, servants, lessees, concessionaires or invitees are legally liable.
- 8. With respect to any dispute arising under or relating to this Agreement, or in the event that a suit, action, arbitration, or other proceeding of any nature whatsoever is instituted to interpret or enforce this Agreement or any provisions of this Agreement, the prevailing party shall be entitled to recover from the

losing party its reasonable attorneys', paralegals', accountants', and other experts' and professional fees and all other fees, costs, and expenses actually incurred and reasonably necessary in connection therewith, as determined by the judge or arbitrator at trial or other proceeding, or on any appeal or review, in addition to all other amounts provided by law.

This instrument will not allow use of the property described in this instrument in violation of applicable land use laws and regulations. Before signing or accepting this instrument, the person acquiring title to the part should check with the appropriate city or county planning departments to verify approved uses and to determine any limits on lawsuits against farming or forest practices as defined in ORS 30.930.

IN WITNESS WHEREOF, the Grantor has hereunto fixed their hand and seal the day and year written below.

| GRANTORS: Mary Morris, Trustee of the Evelyn F. Brandis Family Charitable Trusts #1 and #2 | John S. Brandis, Jr. |
|--|---|
| STATE OF OREGON) County of Linn) ss. City of Albany) The foregoing instrument was acknowledged before me this day of | STATE OF OREGON) County of Linn) ss. City of Albany) The foregoing instrument was acknowledged before me this day of August, 2008, by John S. Brandis, Jr. as their voluntary act and deed. |
| | Notary Public for Oregon My Commission Expires: 5/14/2011 |
| Notary Public for Oregon My Commission Expires: 5/14/2011 | OFFICIAL SEAL JOYCE M WOOLEY NOTARY PUBLIC - OREGON |

OFFICIAL SEAL
JOYCE M WOOLEY
NOTARY PUBLIC - OREGON
COMMISION NO. 415592
MY COMMISSION EXPIRES MAY 14,2011

COMMISION NO. 415592 MY COMMISSION EXPIRES MAY 14,2011

| Trinity O. Lind, fka Gail Brandis Jacob, Gail Brandis Yarborough, and Gail Brandis Coleman. | Panya Durkee, President, Timberhill Corporation |
|---|--|
| STATE OF OREGON) County of Linn Deschales) ss. City of Albany Bend) | STATE OF OREGON County of Linn Collows) ss. City of Albany (Like Oswey) The foregoing instrument was acknowledged before me this 3/5/ day of July , 2008, |
| The foregoing instrument was acknowledged before me this | me this day of d |
| OFFICIAL SEA IGNACIO ESCUTI NOTARY PUBLIC- ORI COMMISSION NO. 42 MY COMMISSION EXPIRES FEB | 11 /A |
| My Commission Expires: Fdb. 21, 2012 | Notary Public for Oregon My Commission Expires: 6-01-2010 |
| Susan Billechor | Notary Public for Oregon My Commission Expires: 6-01-2010 |
| Susan B. Decker STATE OF OREGON County of Linn. Benton) ss. City of Albany Corra Ilis) 77 | OFFICIAL SEAL MARY J. ANCISO NOTARY PUBLIC - OREGON COMMISSION NO. 406682 MY COMMISSION EXPIRES JUNE 1, 2010 |
| The foregoing instrument was acknowledged before me this, day of, 2008, by Susan B. Decker as their voluntary act and deed. | |
| | |

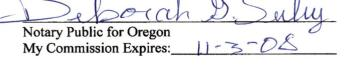
OFFICIAL SEAL

DEBORAH G. SEELEY

NOTARY PUBLIC-OREGON

COMMISSION NO. 386163

MY COMMISSION EXPIRES NOVEMBER 3, 2008



CITY OF ALBANY:

| STATE OF OREGON |) |
|-----------------|-------|
| County of Linn |) ss. |
| City of Albany |) |

I, Wes Hare, as City Manager of the City of Albany, Oregon, pursuant to Resolution Number do hereby accept on behalf of the City of Albany, the above instrument pursuant to the terms thereof this day of September 2008. City Manager

ATTEST:

City Clerk

City Clerk

EXHIBIT A DESCRIPTION FOR SLOPE AND UTILITY EASEMENT PARCEL 2 OF PARTITION PLAT 2007-74 AND PARCEL 1 OF PARTITION PLAT 2007-73

BEING A PORTION OF PARCEL 2 OF PARTITION PLAT 2007-74 IN THE LINN COUNTY RECORD BOOK OF PARTITION PLATS WHICH IS MORE PARTICULARLY DESCRIBED AS FOLLOWS:

A TEN (10.00) FOOT WIDE STRIP LYING CONTIGUOUS TO AND EASTERLY OF THE RIGHT-OF-WAY OF BRANDIS AVENUE (SEVENTY-THREE FEET WIDE) AS DEDICATED BY DOCUMENT NUMBER 2008-03978 OF THE CLERK RECORDS OF LINN COUNTY, OREGON. SAID TEN-FOOT STRIP TO RUN CONTINUOUSLY FROM THE NORTH BOUNDARY OF SAID PARCEL 2 TO THE RIGHT-OF-WAY OF KNOX BUTTE ROAD AT POINT "A". SAID EASEMENT TERMINATING, AT THE SOUTHERLY END, AT A LINE RADIAL TO THE RIGHT-OF-WAY OF KNOX BUTTE ROAD.

AND ALSO:

A TEN (10.00) FOOT WIDE STRIP LYING CONTIGUOUS TO AND NORTHERLY OF THE RIGHT-OF-WAY OF KNOX BUTTE ROAD BEGINNING AT THE ABOVE-DESCRIBED POINT "A" AND RADIAL LINE AND THENCE RUNNING ALONG THE RIGHT-OF-WAY OF KNOX BUTTE ROAD, IN AN EASTERLY DIRECTION, ON A CURVE TO THE LEFT AN ARC DISTANCE OF FIFTY (50.00) FEET AND THERE TERMINATING ON A LINE RADIAL TO THE RIGHT-OF-WAY AT THAT POINT.

AND ALSO:

A TEN (10.00) FOOT WIDE STRIP LYING CONTIGUOUS TO AND WESTERLY OF THE RIGHT-OF-WAY OF BRANDIS AVENUE (SEVENTY-THREE FEET WIDE) AS DEDICATED BY DOCUMENT NUMBER 2008-03978 OF THE CLERK RECORDS OF LINN COUNTY, OREGON. SAID TEN-FOOT STRIP TO RUN CONTINUOUSLY FROM THE NORTH BOUNDARY OF SAID PARCEL 2 TO THE RIGHT-OF-WAY OF KNOX BUTTE ROAD AT POINT "B". SAID EASEMENT TERMINATING, AT THE SOUTHERLY END, AT A LINE PERPENDICULAR TO THE RIGHT-OF-WAY OF KNOX BUTTE ROAD.

AND ALSO:

A TEN (10.00) FOOT WIDE STRIP LYING CONTIGUOUS TO AND NORTHERLY OF THE RIGHT-OF-WAY OF KNOX BUTTE ROAD BEGINNING AT THE ABOVE-DESCRIBED POINT "B" AND PERPENDICULAR LINE AND THENCE RUNNING ALONG THE RIGHT-OF-WAY OF KNOX BUTTE ROAD, IN AN WESTERLY DIRECTION, A DISTANCE OF FIFTY (50.00) FEET AND THERE TERMINATING ON A LINE PERPENDICULAR TO THE RIGHT-OF-WAY AT THAT POINT.

AND ALSO: (CONTINUED ON FOLLOWING PAGE)

BEING A PORTION OF PARCEL I OF PARTITION PLAT 2007-73 IN THE LINN COUNTY RECORD BOOK OF PARTITION PLATS WHICH IS MORE PARTICULARLY DESCRIBED AS FOLLOWS:

A TEN (10.00) FOOT WIDE STRIP LYING CONTIGUOUS TO AND EASTERLY OF THE RIGHT-OF-WAY OF BRANDIS AVENUE AS DEDICATED BY DOCUMENT NUMBER 2008-03978 OF THE CLERK RECORDS OF LINN COUNTY, OREGON. SAID TEN-FOOT STRIP TO RUN CONTINUOUSLY FROM THE SOUTHEAST CORNER OF THE RIGHT-OF-WAY DESCRIBED AS EXHIBIT B IN SAID DOCUMENT AND A LINE PERPENDICULAR TO THE EASTERLY RIGHT-OF-WAY LINE AT THAT POINT TO THE RIGHT-OF-WAY OF KNOX BUTTE ROAD AT POINT "C". SAID EASEMENT TERMINATING, AT THE NORTHERLY END, AT A LINE RADIAL TO THE RIGHT-OF-WAY OF KNOX BUTTE ROAD.

AND ALSO:

A TEN (10.00) FOOT WIDE STRIP LYING CONTIGUOUS TO AND SOUTHERLY OF THE RIGHT-OF-WAY OF KNOX BUTTE ROAD BEGINNING AT THE ABOVE-DESCRIBED POINT "C" AND RADIAL LINE AND THENCE RUNNING ALONG THE RIGHT-OF-WAY OF KNOX BUTTE ROAD, IN AN EASTERLY DIRECTION, ON A CURVE TO THE LEFT AN ARC DISTANCE OF FIFTY (50.00) FEET AND THERE TERMINATING ON A LINE RADIAL TO THE RIGHT-OF-WAY AT THAT POINT.

AND ALSO:

A TEN (10.00) FOOT WIDE STRIP LYING CONTIGUOUS TO AND WESTERLY OF THE RIGHT-OF-WAY OF BRANDIS AVENUE AS DEDICATED BY DOCUMENT NUMBER 2008-03978 OF THE CLERK RECORDS OF LINN COUNTY, OREGON. SAID TEN-FOOT STRIP TO RUN CONTINUOUSLY FROM THE SOUTHWEST CORNER OF THE RIGHT-OF-WAY DESCRIBED AS EXHIBIT B IN SAID DOCUMENT AND A LINE PERPENDICULAR TO THE WESTERLY RIGHT-OF-WAY LINE AT THAT POINT TO THE RIGHT-OF-WAY OF KNOX BUTTE ROAD AT POINT "D". SAID EASEMENT TERMINATING, AT THE NORTHERLY END, AT A LINE PERPENDICULAR TO THE RIGHT-OF-WAY OF KNOX BUTTE ROAD.

AND ALSO:

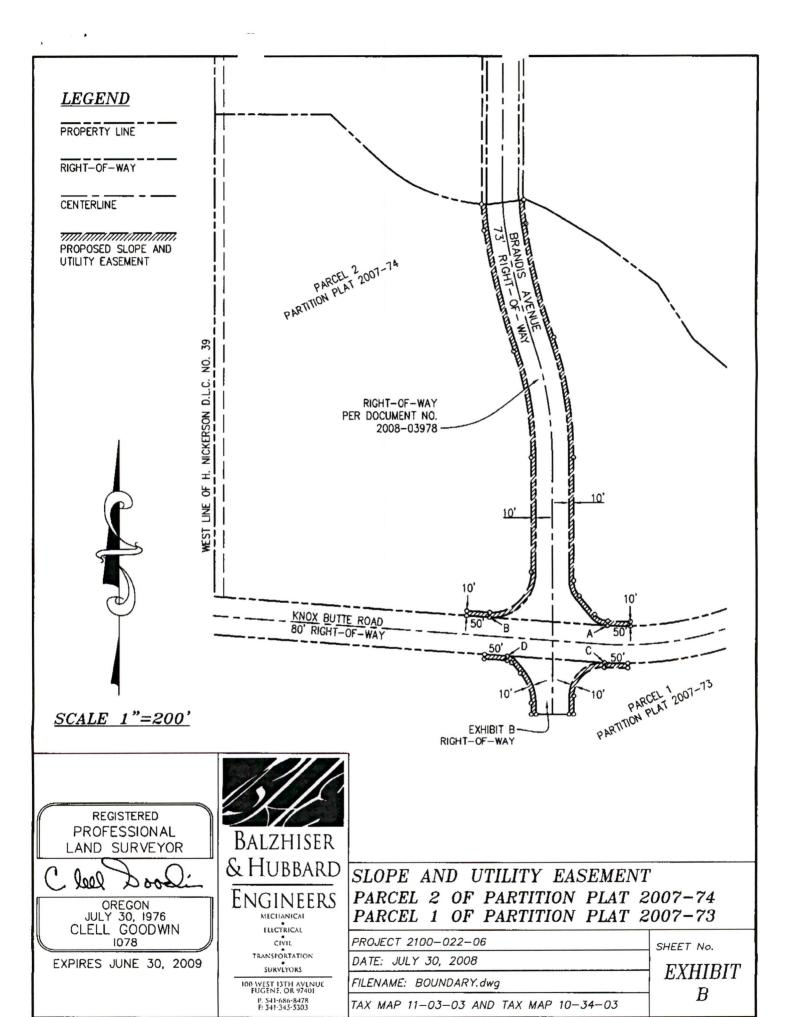
A TEN (10.00) FOOT WIDE STRIP LYING CONTIGUOUS TO AND SOUTHERLY OF THE RIGHT-OF-WAY OF KNOX BUTTE ROAD BEGINNING AT THE ABOVE-DESCRIBED POINT "D" AND PERPENDICULAR LINE AND THENCE RUNNING ALONG THE RIGHT-OF-WAY OF KNOX BUTTE ROAD, IN AN WESTERLY DIRECTION, A DISTANCE OF FIFTY (50.00) FEET AND THERE TERMINATING ON A LINE PERPENDICULAR TO THE RIGHT-OF-WAY AT THAT POINT.

REGISTERED
PROFESSIONAL
LAND SURVEYOR

OREGON
JULY 30, 1976
CLELL GOODWIN
1078

EXPIRES JUNE 30, 2009

P:\2100-022-06\SURVEY\TIMBERHILL DESCRIPTION.doc



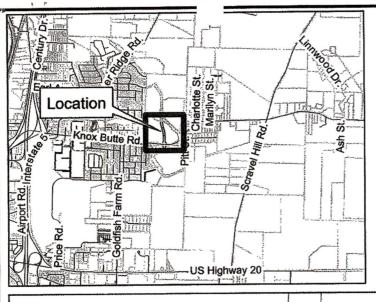
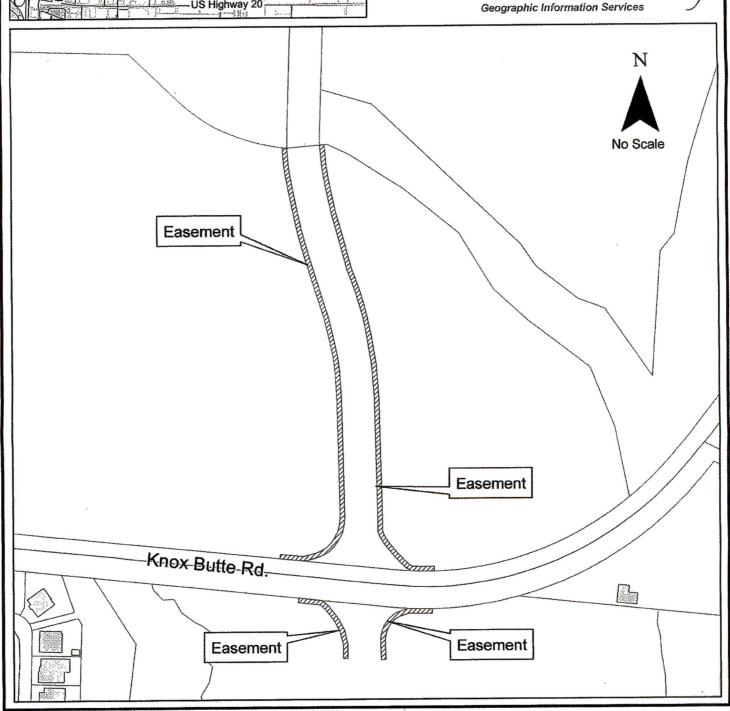


EXHIBIT C

11SO3W03B 00101 and 11SO3W03C 00100

Slope and Utility Easement related to construction of a new public school.





| All Transactions, | ORS: 205.234 | E-PS Cnt=2 Stn=7 M FISHER | 09/10/2008 03 | |
|--------------------|--|---|---------------|---------|
| | | \$45 00 \$5 00 \$11.00 \$1 | 0 00 | \$71.00 |
| After Recording R | Leturn To: | 00091538200800176 | 720090094 | A CON |
| City of Albany Ci | ty Clerk | I, Steve Druckenmiller, County County, Oregon, certify that th identified herein was recorded records Steve Druckenmiller - | in the Clerk | |
| PO Box 490 | | Steve Didekerimiler - | County Clerk | · EGO |
| Albany, OR 9732 | 21 | | | |
| | | | | |
| All Tax Statement | ts Should Be Sent To: | | | |
| City of Albany - E | Exempt | | | |
| | | | | |
| | | | | |
| | | | | |
| | | | | |
| 1. Name/Title | e of Transaction - by ORS 205.23 | 4 (a) | | |
| SLOPE AN | ND PUBLIC UTILITIES EASEM | <u>MENT</u> | | |
| 2. Grantor/Di | irect Party - required by ORS 205 | .125(1)(b) and ORS 205.16 | 50 | |
| Brandis, Jr | ris, Trustee of the Evelyn F. Brands: Trinity O. Lind, fka Gail Brandsoleman; Susan B. Decker; and Tir | lis Jacob, Gail Brandis Yarl | | |
| 3. Grantee/In | direct Party - required by ORS 20 | 05.125(1)(a) and ORS 205. | 160 | |
| City of All | oany | | | |
| 4. True and A | Actual Consideration (if there is o | ne), ORS 93.030 | | |

LINN COUNTY, OREGON

2008-17672

\$0.00

LINN COUNTY
Recording Cover Sheet

Resolution No. 5652

Recorded Document Recorder File No. 5160