#### A RESOLUTION ACCEPTING THE FOLLOWING RIGHT-OF-WAY DEDICATION:

Grantor

Purpose

Gary and Patricia Davenport

Expanding the right-of-way of Maier Lane and Patrick Lane by variable width, as required by a condition of approval for Fabian Estates development.

NOW, THEREFORE, BE IT RESOLVED by the Albany City Council that it does hereby accept this right-of-way dedication deed.

BE IT FURTHER RESOLVED that this resolution shall take effect immediately upon passage by the Council and approval by the Mayor.

DATED AND EFFECTIVE THIS 12TH DAY OF AUGUST, 2009.

Mayor

ATTEST:

#### Grantor:

Gary and Patricia Davenport P.O. Box 3184 Albany, OR 97321

After Recording Return To: City of Albany Recorder P.O. Box 490 Albany, OR 97321

### **DEDICATION DEED**

KNOW ALL MEN BY THESE PRESENTS that **Gary and Patricia Davenport**, husband and wife, hereinafter referred to as Grantor, hereby dedicate to the **City of Albany**, a Municipal Corporation, hereinafter called "City," for right-of-way purposes, all that real property situated in Benton County, Oregon, particularly described in Exhibit "A" and shown in the map attached hereto as Exhibit "B." Grantor covenants that they are lawfully seized and possessed of the real property above described and that they have a good and lawful right to convey it or any part thereof and that they will forever warrant and defend the same against all persons.

The Grantor covenants that they are lawfully seized and possessed of the real property above described and that they have a good and lawful right to convey it or any part thereof and that they will forever warrant and defend the same against all persons who may lawfully claim the same.

The right-of-way dedicated herein is in consideration of \$1.00, receipt of which is acknowledged by the Grantor, and in further consideration of the public improvements to be placed upon said property and the benefits grantors may obtain therefrom.

IN WITNESS WHEREOF, the Grantor has hereunto affixed their signature this 3/1/2 day of 2009.

GRANTOR:

CITY OF ALBANY, OREGON

Wes Mare, City Manager

(NOTARY BLOCKS CONTINUED ON NEXT PAGE)

Patricia Davenport

STATE OF OREGON ) County of Linn ) ss. City of Albany )
The instrument was acknowledged before me this 3154 day of 0009 by Gary Davenport.
OFFICIAL SEAL JILL ROLES NOTARY PUBLIC-OREGON COMMISSION NO. 427613 MY COMMISSION EXPIRES APRIL 18, 2012  NOTARY PUBLIC FOR OREGON My Commission Expires: 4-18-2012
STATE OF OREGON ) County of Linn ) ss. City of Albany )
The instrument was acknowledged before me this 3155 day of 3009, by Patricia Davenport.
OFFICIAL SEAL  JILL ROLES  NOTARY PUBLIC FOR OREGON  COMMISSION NO. 427613  MY COMMISSION EXPIRES APRIL 18, 2012  NOTARY PUBLIC FOR OREGON  My Commission Expires: 4-18-2012
CITY OF ALBANY:
STATE OF OREGON ) County of Linn ) ss. City of Albany )
I, Wes Hare, as City Manager of the City of Albany, Oregon, pursuant to Resolution Nodo hereby accept on behalf of the City of Albany, the above instrument pursuant to the terms thereof thisday of 2009.
City Manager
ATTEST:
City Recorder

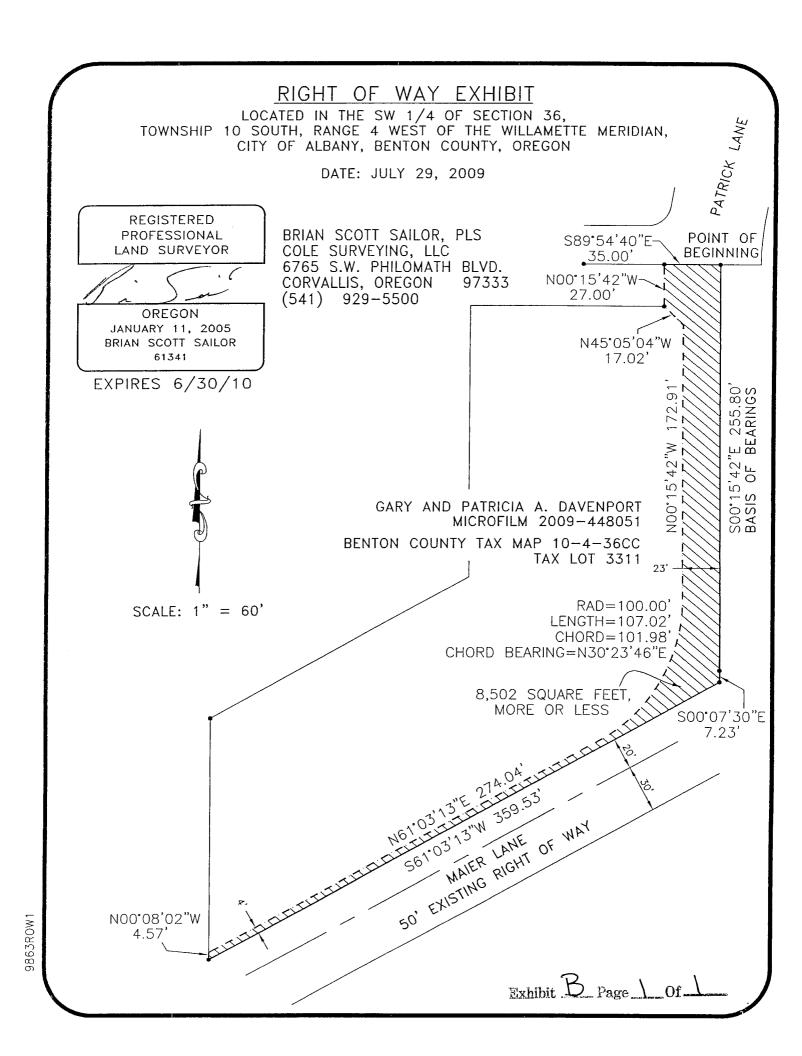
## LEGAL DESCRIPTION FOR RIGHT OF WAY ACQUISITION

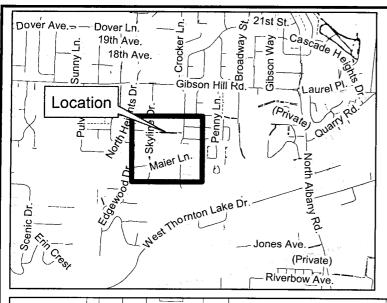
Beginning at a 3/4 inch iron rod at the Northeast corner of that property conveyed to Gary and Patricia A. Davenport in Benton County Deed Record Microfilm 2009-448051 and being located in Section 36 of Township 10 South, Range 4 West of the Willamette Meridian, City of Albany, Benton County, Oregon; thence along the East line of said Davenport property South 00°15'42" East 255.80 feet to a 3/4 inch iron rod at an angle point in said East line; thence South 00°07'30" East 7.23 feet to a 5/8 inch iron rod at the Southeast corner of said Davenport property, also being on the North right-of-way line of NW Maier Lane (a 50 foot right-of-way); thence along the South line of said Davenport property South 61°03'13" West 359.53 feet to a 5/8 inch iron rod at the Southwest corner of said Davenport property; thence along the West line of said Davenport property North 00°08'02" West 4.57 feet; thence North 61°03'13" East 274.04 feet; thence along a 100.00 foot radius curve to the left 107.02 feet (the long chord of which bears North 30°23'46" East 101.98 feet); thence North 00°15'42" West 172.91 feet; thence North 45°05'04" West 17.02 feet to a 5/8 inch iron rod at an interior angle point in said Davenport property; thence North 00°15'42" West 27.00 feet to a 5/8 inch iron rod at the most northerly Northwest corner of said Davenport property; thence along the most northerly line of said Davenport property South 89°54'40" East 35.00 feet to the point of beginning.

The basis of bearings for the above described legal description is Benton County Survey No. 10356. The area contained within this description consists of 8,502 square feet of land, more or less.

REGISTERED PROFESSIONAL LAND SURVEYOR

OREGON JANUARY 11, 2005 BRIAN SCOTT SAILOR 61341





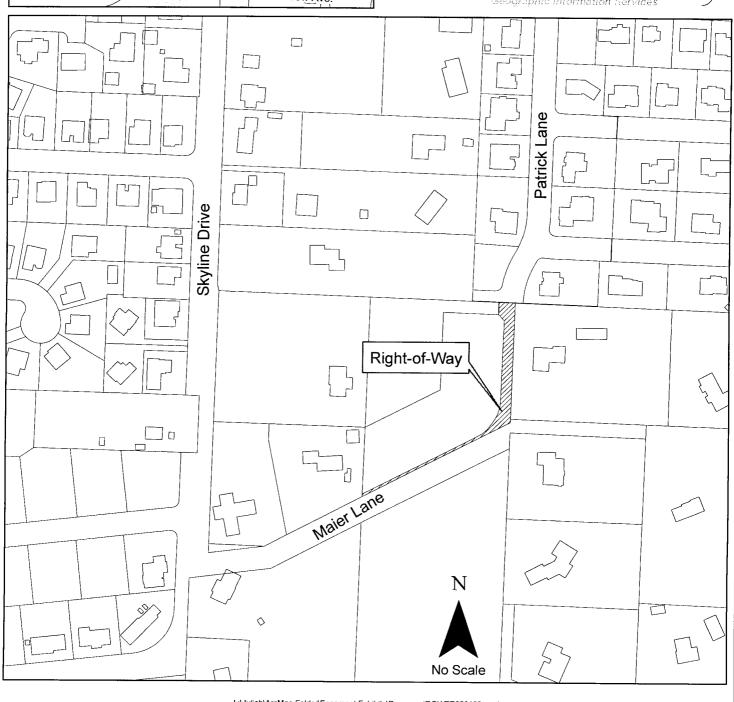
## **EXHIBIT C**

## 10SO4W36CC03311

Expanding the right-of-way of Maier Lane and Patrick Lane as required by a condition of approval for Fabian Estates development.



Geographic Information Services



L:\Julieb\ArcMap Folder\Easement Exhibits\DavenportROWFE080109.mxd

RECORDING COVER SHEET (Please Print or Type) This cover sheet was prepared by the person presenting the instrument for recording. The information on this sheet is a reflection of the attached instrument and was added for the purpose of meeting first page recording requirements in the State of Oregon, ORS 205.234, and does NOT affect the instrument.		BENTON COUNTY. OREGON 2009-455786 DE-DD Cnt=1 Stn=9 KH 08/19/2009 01:51:56 PM \$30.00 \$11.00 \$10.00 \$15.00 \$66.00  00185035200904557860060067 I, James V. Morales. County Clerk for Benton County. Oregon. certify that the instrument Identified herein was recorded in the Clerk		
AFTER RECORDING RETURN TO:		records.  James V. Morales - County Clerk	To provide my in	
City of Albany Recorder				
PO Box 490				
Albany, OR 97321				
All Tax Statements Should Be Sent To:				
<u>NA</u>				
1. Name/Title of Transaction - by ORS 2	205.234 (a)			
DEDICATION DEED				
2. Grantor/Direct Party - required by OR	S 205.125(1)(b)	and ORS 205.160		
Gary and Patricia Davenport				
3. Grantee/Indirect Party - required by O	PRS 205.125(1)(a	a) and ORS 205.160		
City of Albany			<del></del>	
4. True and Actual Consideration (if ther	re is one), ORS 9	93.030		
\$1.00				

# Resolution No. 5824

Recorded Document Recorder File No. 5367