RESOLUTION NO. 5861
---------------------

### A RESOLUTION ACCEPTING THE FOLLOWING EASEMENT:

Grantor

**Purpose** 

Elvira B. Williamson QTIP Trust

A 7-foot wide public utility easement for the North Creek Subdivision Project.

NOW, THEREFORE, BE IT RESOLVED by the Albany City Council that it does hereby accept this easement.

DATED AND EFFECTIVE THIS 28<sup>TH</sup> DAY OF OCTOBER, 2009.

Mayor

ATTEST:

#### EASEMENT FOR PUBLIC UTILITIES

THIS AGREEMENT, made and entered into this <u>le</u> day of <u>Ochoer</u>, 2009, by and between the Elvira B. Williamson QTIP Trust, hereinafter called Grantor, and the CITY OF ALBANY, a Municipal Corporation, herein called "City."

#### WITNESSETH:

That for and in consideration of the total compensation to be paid by the City, the grantor has this day bargained and sold and by these presents does bargain, sell, convey, and transfer unto the City of Albany, an easement and right-of-way, including the right to enter upon the real property hereinafter described, and to maintain and repair public utilities for the purpose of conveying public utilities services over, across, through, and under the lands hereinafter described, together with the right to excavate and refill ditches and/or trenches for the location of the said public utilities and the further right to remove trees, bushes, under-growth, and other obstructions interfering with the location and maintenance of the said public utilities.

This agreement is subject to the following terms and conditions:

- 1. The right-of-way hereby granted consists of:
  - A 7 foot wide public utility easement for the Albany Heights Subdivision project. See legal description on attached Exhibit A and maps on attached Exhibits B and C.
- 2. The permanent easement described herein grants to the City, and to its successors, assigns, authorized agents, or contractors, the perpetual right to enter upon said easement at any time that it may see fit, for construction, maintenance, evaluation and/or repair purposes.
- 3. The easement granted is in consideration of \$1.00, receipt of which is acknowledged by the Grantor, and in further consideration of the public improvements to be placed upon said property and the benefits grantors may obtain therefrom.
- 4. The Grantor does hereby covenant with the City that they are lawfully seized and possessed of the real property above-described and that they have a good and lawful right to convey it or any part thereof and that they will forever warrant and defend the title thereto against the lawful claims of all persons whomsoever.
- 5. Upon performing any maintenance, the City shall return the site to original or better condition.
- 6. No permanent structure shall be constructed on this easement.

IN WITNESS WHEREOF, the Grantor has hereunto fixed their hand and seal the day and year written below.

**GRANTOR:** 

Elvira B. Williamson QTIP Trust	
Signature  Pennis A. Williamson, Trustee	
STATE OF <u>6R</u> County of <u>Linn</u> ) ss.  City of <u>Albany</u> )	
The instrument was acknowledged before me this \( \frac{16}{2} \) day of \( \frac{0.000}{2} \), 2009, by Dennis A. Williamson, Trustee for the Elvira B. Williamson QTIP Trust, on behalf of the trust.	
	OFFICIAL SEAL  AMANDA LYNN PETRENY  NOTARY PUBLIC-OREGON  COMMISSION NO. 434331  MY COMMISSION EXPIRES NOVEMBER 17, 2012
My Commission Expires: 11.17.2012	
CITY OF ALBANY:	
STATE OF OREGON ) County of Linn ) ss. City of Albany )	
I, Wes Hare, as City Manager of the City of Alban hereby accept on behalf of the City of Albany, the about day of, 2009.	y, Oregon, pursuant to Resolution Number <u>5861</u> do ve instrument pursuant to the terms thereof this <u>29</u>
City Manager	•
ATTEST:  Margaret Jangwell  City Clerk	OFFICIAL SEAL  MARGARET LANGWELL  NOTARY PUBLIC - OREGON  COMMISSION NO. 431892  MY COMMISSION EXPIRES SEPTEMBER 2, 2012

## **Exhibit A**

### PUBLIC UTILITIES EASEMENT ON WILLIAMSON'S RESULTANT TRACT

Beginning at a 5/8" iron rod which lies N 00°21'34"W 11.15 feet from Northwest corner of Parcel 2, Partition Plat 96-34, Benton County, Oregon;

THENCE N 89°38'0"E 50.73 feet to a 5/8" iron rod:

THENCE along the arc of a 18.00 foot radius curve right (chord bears \$ 75°45'01"E 9.08 feet) 9.18 feet to a 5/8" iron rod;

THENCE along the arc of a 48.00 foot radius curve left (chord bears N 78°10'45"E 62.58 feet) 68.17 feet to a 5/8" iron rod;

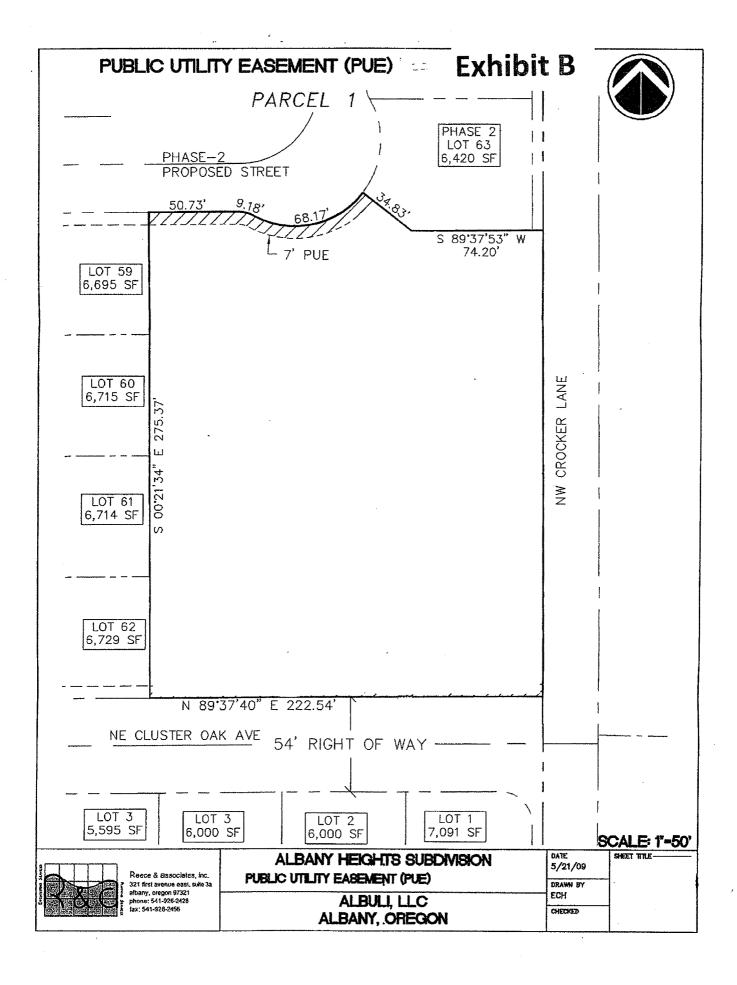
THENCE S 52°34'17"E 7.00 feet;

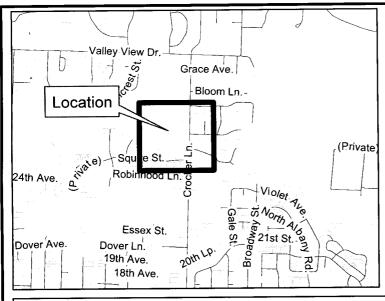
THENCE along the arc of a 55.00 foot radius curve right (chord bears S 78°10'31"W 71.72 feet) 78.12 feet;

THENCE along the arc of an 11.00 foot radius curve left (chord bears N 75°45'01"W 5.55 feet) 5.61 feet;

THENCE S 89°38'00"W 50.73 feet:

THENCE N 00°21'34"W 7.00 feet to the point of beginning.





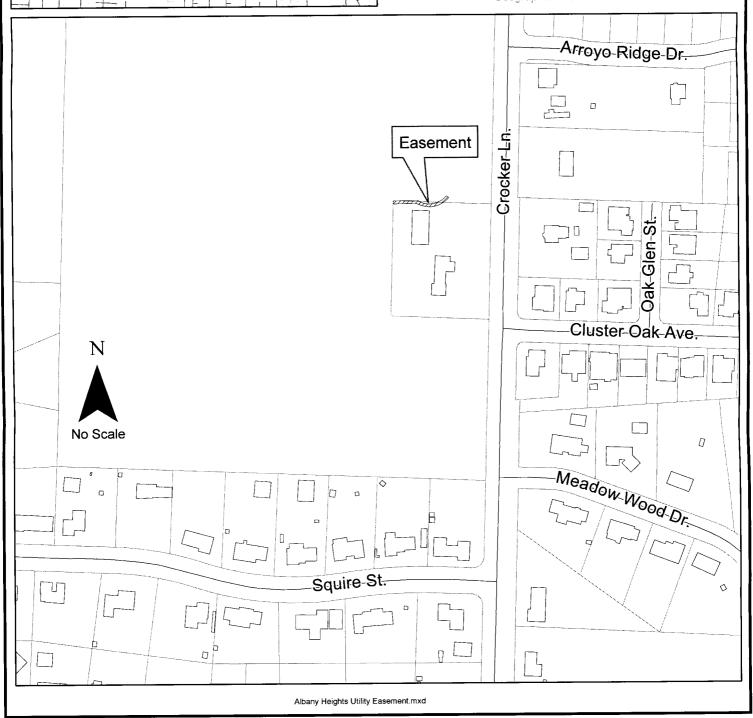
## **EXHIBIT C**

### 10SO4W25 01600 and 001700

A 7-foot wide public utility easement for the North Creek Subdivision project.



Geographic Information Services



## 11/04/2009 11:29:01 AM Cnt=1 Stn=9 KH RECORDING COVER SHEET (Please Print or Type) \$88.00 \$30.00 \$11.00 \$17.00 \$10.00 \$20.00 This cover sheet was prepared by the person presenting the instrument for recording. The information on this sheet is a reflection of the attached instrument and was added for the purpose of meeting first page recording requirements in the I, James V. Morales, County Clerk for Benton State of Oregon, ORS 205.234, and does NOT affect the County, Oregon, certify that the instrument identified herein was recorded in the Clerk instrument. James V. Morales - County Clerk AFTER RECORDING RETURN TO: City of Albany Recorder PO Box 490 Albany, OR 97321 All Tax Statements Should Be Sent To: NA\_\_\_\_ 1. Name/Title of Transaction - by ORS 205.234 (a) EASEMENT FOR PUBLIC UTILITIES 2. Grantor/Direct Party - required by ORS 205.125(1)(b) and ORS 205.160 Elvira B. Williamson QTIP Trust 3. Grantee/Indirect Party - required by ORS 205.125(1)(a) and ORS 205.160 City of Albany 4. True and Actual Consideration (if there is one), ORS 93.030

\$1.00

BENTON COUNTY, OREGON 2009-458691

DE-EAS

# Resolution No. 5861

Recorded Document Recorder File No. 5418